Bureau of Land Management, General Land Office

1855 Land Grant to William B. Hooker from the U.S. General Land Office, Certificate No. 808, May 1.

Burger, B.W.

1982 Cultural Resource Management in Manatee County, Florida: The Prehistoric Resources Base. M.A. Thesis, Department of Anthropology, University of South Florida, Tampa.

Burnworth, Ralph W.

n.d. Catalog of Rye Bridge Mound Artifacts. Manuscript on file, South Florida Museum, Bradenton.

#### Carlson, Charlie

2003 Captain Daniel Darwin Hawkins by Charles E. Hawkins. Transcribed and edited from original version. www.darrensplace.com/hawkins\_full.htm. Accessed on February 25, 2004.

#### Carmack, Sharon DeBartolo

- 2001 Your Guide to Cemetery Research. Betterway Books, Cincinnati.
- Childs, Thomas, Battalion Brigadier General
  - 1850 Letter to E.J. Steptoe, Lieutenant Colonel, 3<sup>rd</sup> Artillery, Fort Hamer, November 19. Letters Sent, Registers of Letters Received, and Letters Received by Headquarters, Troops in Florida, and Headquarters, Department of Florida 1850-1858. National Archives, Washington D.C., Record Group 393, Microfilm M1084, Roll 1. Microfilm on File, Department of State, State Library of Florida, Florida Room, Tallahassee.

Clausen, Carl J., A.D. Cohen, Cesare Emiliani, J.A. Holman, and J. J. Stipp

1979 Little Salt Spring, Florida: A Unique Underwater Site. Science 203:609-614.

#### Cole, David

n.d. Parrish's Heritage, Our Story. Reprinted with permission from the Parrish Village News. www.northriverchurchofchrist.org. Accessed March 4, 2004.

#### Covington, James W.

- 1958 "Exploring the Ten Thousand Islands: 1838." *Tequesta* 18:7-13.
- 1961a The Armed Occupation Act of 1842. Florida Historical Quarterly 40:41-53.
- 1961b The Indian Scare of 1849. Tequesta 21:53-63.
- 1982 The Billy Bowlegs War 1855-1858: The Final Stand of The Seminoles Against the Whites. The Mickler House Publishers, St. Petersburg.
- 1993 The Seminoles of Florida. University Press of Florida, Gainesville.

#### Cozzi, Coz

2010 Personal Communication to Lee Hutchinson, April 23.

#### Daniel, Randy and Michael Wisenbaker

1987 *Harney Flats: A Florida Paleo-Indian Site.* Baywood Publishing Company, Inc., Farmington.

Duval, Marcellus, Indian Subagent

- 1850a Letter to Orlando Brown, Commander of Indian Affairs, February 18. Letters Received by the Office of Indian Affairs, 1824-1881. National Archives, Washington D.C., Record Group 75, Microfilm Number 234, Roll 290, Florida Superintendency Emigration 1839-1853. Microfilm on File, Department of State, State Library of Florida, Florida Room, Tallahassee.
- 1850b Letter to Orlando Brown, Commander of Indian Affairs, March 11. Letters Received by the Office of Indian Affairs, 1824-1881. National Archives, Washington D.C., Record Group 75, Microfilm Number 234, Roll 290, Florida Superintendency Emigration 1839-1853. Microfilm on File, Department of State, State Library of Florida, Florida Room, Tallahassee.
- Dye, Dewey A. Jr.
  - 1967 Military Construction and Operations in Manatee County 1839 to 1955. Address to the Manatee County Historical Society, January 26. Transcript on file, Manatee County Central Library, Bradenton.
- Estabrook, Richard
  - 1994 A Cultural Resources Assessment Survey for Portions of the Phase I 42-Inch Transmission Main Project B407 Corridor, Manatee County, Florida. Manuscript on file, Florida Division of Historical Resources, Tallahassee.
- Everett, T.S., Lieutenant
  - 1850 Letter to William H. French, Batallion Major, Commanding Officer at Fort Casey, November 23. Letters Sent, Registers of Letters Received, and Letters Received by Headquarters, Troops in Florida, and Headquarters, Department of Florida 1850-1858. National Archives, Washington D.C., Record Group 393, Microfilm M1084, Roll 1. Microfilm on File, Department of State, State Library of Florida, Florida Room, Tallahassee.

#### Federal Writers' Project - Work Projects Administration

1939 Florida: A Guide to the Southernmost State. Oxford University Press, New York.

#### Florida Department of Transportation (FDOT)

1999 Project Development and Environmental Manual Part 2, Chapter 12 "Archaeological and Historical Resources." Florida Department of Transportation, Tallahassee.

#### Florida Division of Historical Resources (FDHR)

2003 Cultural Resource Management Standards and Operational Manual. Florida Division of Historical Resource, Tallahassee.

#### Florida Master Site File (FMSF)

- 1998 Archaeological Site Form for Fort Hamer 8MA315. Form on File, State of Florida, Department of Environmental Protection, Florida Division of Historical Resources, Tallahassee.
- n.d. Information for various sites obtained from FMSF forms located at the Florida Division of Historical Resources, Tallahassee.

1851 Map of the County in Vicinity of Manatee, Florida. In Memoir of Reconnaissances with Maps During the Florida Campaign, April 1854-February 1858, Volume II, page 185, Frame 293. On File, Department of State, State Library of Florida, Florida Room, Tallahassee, Microfilm M1090, Roll 1.

#### Garret, Joe

1985 Letter to J.L. Harrison. On file, Manatee County Central Library, Bradenton, Vertical File: Fort Hamer.

#### Gaske, Frederick

- 2004 Cultural Resource Assessment Survey Waters Edge Development, Manatee County, Florida. September 9.
- 2005 Upper Manatee PD&E Study, Manatee County, Florida, Concurrence Letter. July 19.
- 2006 US 301 (SR 43)/Fort Hamer Road Intersection Safety Improvement Project Development and Environmental (PD&E) Study, Manatee County, Florida, Concurrence Letter. August 22.
- 2008 US 301 (SR 43) from Erie Road to CR 675, Manatee County, Florida, Concurrence Letter. June 17.
- Goodyear, Albert C. and Lyman O. Warren
  - 1972 Further Observations on the Submarine Oyster Shell Deposits of Tampa Bay. *The Florida Anthropologist* 25:52-66.

Goodyear, Albert C., Sam B. Upchurch, Mark J. Brooks, and Nancy N. Goodyear

1983 Paleo-Indian Manifestations in the Tampa Bay Region, Florida. *The Florida Anthropologist* 36:40-66.

#### Graham, Dee

1990 Fort Hamer was First Development in Parrish Area. North River News, November 15.

#### Grismer, Karl

1946 The Story of Sarasota. Florida Grower Press, Tampa.

#### Guthrie, Sarah M.W.

1974 Land of Promise, Land of Change: An Examination of the Population of Hillsborough County, Florida. M.A. Thesis, Emory University, Atlanta.

#### Hauford, Charles, Quartermaster Agent

1871 Letter to Major A. R. Eddig, Chief Quartermaster, October 23. Letters Received, Register of Letters Received and Letters Sent by Headquarters, Department of Florida. National Archives, Washington D.C., Record Group 393, Microfilm 3, 5, and 7. Microfilm on File, Department of State, State Library of Florida, Florida Room, Tallahassee.

#### Harrison, J.L.

1972 Little Known Manatee County Sites. Meeting Address of the Manatee County Historical Society, May 17. Transcript on file, Manatee County Central Library, Bradenton.

6-5

Ives, Lieutenant J.C.

1856 Military Map of the Peninsula of Florida South of Tampa Bay. Department of War, U.S. Army, April. On File, ACI, Sarasota.

Janus Research

- 1998a Cultural Resource Assessment Wading Bird Golf and Country Club, Manatee County, Florida. Manuscript on file, Janus Research, Tampa.
- 1998b Phase II Archaeological Investigation of the Fort Hamer Site (8MA315) in Manatee County, Florida. Manuscript on file, Janus Research, Tampa.
- 1999 Cultural Resource Assessment Survey for the River Wilderness Golf and Country Club Mainland Project Area in Manatee County, Florida. Manuscript on file, Janus Research, Tampa.
- 2003a Cultural Resource Assessment Survey for the Manatee River Plantation Project Site, Manatee County, Florida. Manuscript on file, Janus Research, Tampa.
- 2003b Cultural Resource Assessment Survey of the Moore's Dairy Addition to the Heritage Harbor DRI/ADA in Manatee County, Florida. Janus Research, Tampa.
- 2003c Cultural Resource Assessment Survey of the Underhill Property, Manatee County, Florida. Manuscript on file, Janus Research, Tampa.
- 2004 Cultural Resource Assessment Survey of the Gamble Creek Estates Project, Manatee County, Florida. Manuscript on file, Janus Research, Tampa.

Johnson and Gaines

- 1849 Letter to Marcellus DuVal, Indian Subagent, July. Letters Received by the Office of Indian Affairs 1824-1881. National Archives, Washington D.C., Record Group 75, Microfilm No. 234, Roll 801, Seminole Agency 1824-1876: 1846-1855.
- Jones, Olive and Catherine Sullivan
  - 1989 The Parks Canada Glass Glossary, revised edition. National Historic Parks and Sites, Canadian Park Service, Ottawa.

#### Kammerer, Laura

2011 Personal Communication to Marion Almy and Lee Hutchinson, ACI, May 11.

#### Knetsch, Joe

- 1990 John Westcott and the Coming of the Third Seminole War: Perspectives from Within. Address of the Florida Historical Society, May 12. ACI, Sarasota.
- 1995 Colonel Sam Reid: The Founding of the Manatee Colony and Surveying the Manatee County, 1841-1847. *The Sunland Tribune*, Volume 21:29-34.
- 2003 Florida's Seminole Wars 1817-1858. Arcadia, Charleston.
- 2004 Personal Communication from Joe Knetsch, Ph.D., Department of Environmental Protection, to Sarah P. Ward, Archaeological Consultants, Inc.
- n.d. The Hardships and Inconveniences: The Manatee River Forts during the Seminole Wars. Manatee County Central Library, Bradenton.

Lantz, Raymond C.

1994 Seminole Indians of Florida 1850-1874. Heritage Books, Inc., Bowie.

Leffingwell, Jack B.

1988 When Steamers Plied the Manatee River. *The Bradenton Press*, October 5. On file, Manatee County Central Library, Bradenton. Vertical File: Boats and Boating.

#### Lesley, Theodore

1967 The Seminole Wars in Manatee County. Meeting Address of the Manatee County Historical Society, March 23. Transcript on File, Manatee County Central Library, Eaton Florida History Room, Bradenton.

#### Luer, George M. and Marion M. Almy

- 1981 Temple Mounds of the Tampa Bay Area. *The Florida Anthropologist* 34:127-155.
- 1982 A Definition of the Manasota Culture. *The Florida Anthropologist* 35:34-58.

### Mahon, John K.

1967 History of the Second Seminole War. University Press of Florida, Gainesville.

#### Manatee County Clerk of Circuit Court

1857 Deed from William B. and Mary A. Hooker to Benjamin J. Hagler and William J. Hooker, December 28. On file, Manatee County Historical Records Library, Bradenton.

#### Manasota Genealogical Society

1982 *Tombstone Inscriptions in Cemeteries of Manatee County, Florida 1850-1980.* Manasota Genealogical Society.

#### Manatee County General Highway Map

1989 State Topographic Office, Tallahassee.

#### Manatee Valley Land and Development Company

1913 "Manatee River Park." Des Moines.

#### Matthews, Janet Snyder

- 1983 Edge of Wilderness: A Settlement History of Manatee River and Sarasota Bay 1528-1885. Caprine Press, Tulsa.
- SHPO Concurrence Letter, CRAS Upper Manatee River Road PD&E Study S.R.
   64 to U.S. 301, Manatee County, Florida. DHR#2001-09120b.

#### McDuffee, Lillie B.

1961 *The Lures of Manatee: A True Story of South Florida's Glamorous Past.* Second Edition. A.K. Whitaker and the Manatee County Historical Society, Bradenton.

#### McMurria, Mary

1967 The Mystery of Fort Hamer. *Bradenton Herald Sunday Magazine*, January 29. Article on File, Manatee County Central Library, Bradenton. Vertical File: Fort Hamer.

#### Milanich, Jerald T.

1994 Archaeology of Precolumbian Florida. University Press of Florida, Gainesville.

Milanich, Jerald T. and Charles Fairbanks

1980 Florida Archaeology. Academic Press, New York.

- Milliman, John D., and K.G. Emery
  - 1968 Sea Levels During the Past 35,000 Years. *Science* 162:1121-1123.

#### Missall, John and Mary Lou Missall

- 2004 The Seminole Wars, America's Longest Indian Conflict. University Press of Florida, Gainesville.
- Mitchem, Jeffrey M.
  - 1989 Redefining Safety Harbor: Late Prehistoric/Precolumbian Archaeology in West Peninsular Florida. Ph.D. dissertation, University of Florida, Gainesville.

#### Parks, John T. and Kathryn A. Younkin

2008 Manatee County Historical Structures Survey, Phase I Project, Manatee County Florida. Manuscript on file, Florida Division of Historical Resources, Tallahassee.

Peas Creek and Manatee River to Charlotte Harbor

1856 A Map Entitled Peas Creek and Manatee River to Charlotte Harbor. In Memoir of Reconnaissance with Maps During the Florida Campaign, April 1854-February 1858, Volume II, page 86, Frame 151. Microfilm copy on file, USF Library, Tampa.

Peninsular Telephone Company

1947 Bradenton and Palmetto, Florida Telephone Directory. January. Manatee County Central Library, Bradenton.

#### Percy, George W.

- 1991 Letter to Mr. J.R. Skinner, Federal Highway Administration, January 11.
- 1998 Cultural Resource Assessment Review Request regarding *Phase II* Archaeological Investigations of the Fort Hamer Site (8MA315) in Manatee County, Florida, May 1. Letter on File, FDHR, Tallahassee.

#### Pettingill, Jr., George W.

1952 The Story of Florida Railroads, 1834-1903. Boston.

#### Piper Archaeology/Janus Research

1992 An Archaeological Resource Inventory and Archaeological Site Predictive Model for Manatee County, Florida. Manuscript on file, Janus Research, Tampa.

#### Polk, R.L.

1954 Polk's Bradenton and Palmetto City Directory. R.L. Polk & Company, Richmond.

#### Polak, Michael

2002 Antique Trader Bottles Identification and Price Guide, fourth edition. Krause Publications, Iola.

#### Porter, Kenneth W.

- 1996 The Black Seminoles. University Press of Florida, Gainesville.
- Ross, Captain R.H., Captain Joseph Roberts, and Captain Lieutenant Colonel E.J. Steptoe
- 1849-1850 Post Returns and Abandoned Post Materials, Fort Hamer. December 1849-April
   1850, June 1850, and October 1850. National Archives, Washington D.C.,
   Record Group 49. Microfilm on file, Department of State, State Library of
   Florida, Florida Room, Tallahassee.

#### Scupholm, Carrie

- 1997 "The Tamiami Trail: Connecting the East and West Coasts of the Sunshine State." *Society for Commercial Archeology Journal*. Fall.
- Ste. Claire, Dana, Robert J. Austin, Janice R. Ballo, and Jacquelyn G. Piper
  - 1985 Cultural Resource Assessment Survey of the Proposed Saddlebrook Village Development Site, Pasco County, Florida. Manuscript on file, Janus Research, Tampa.

#### Seminole Tribe of Florida

- 2004 History: No Surrender! Seminole Tribe of Florida, Hollywood. Available online at www.seminoletribe.com, accessed 15 December 2004.
- Sheppard, William L., Margot Moore, Phillip A. Werndli, Mary McCahon, and Marion Almy
  - n.d. A Historical, Architectural, and Archaeological Survey of the City of Bradenton, Florida. Prepared for the City of Bradenton.

#### Shofner, Jerrell H.

1995 *History of Brevard County, Volume 1*. Brevard County Historical Commission, Stuart.

#### Stanton, Curtis Harrey

1972 Early River Boats Along the Manatee. *Bradenton Herald Press*, Magazine, July 9.

State of Florida, Department of Natural Resources, Division of State Lands, Land Records and Title Section

- 1843 *Field Notes.* Volumes 76 and 77.
- 1846a Field Notes. Volume 82.
- 1846b Plat. Township 34 South, Range 19 East.
- 1846c Plat. Township 35 South, Range 19 East.
- n.d. Tract Book. Volume 16.

#### Steele, Willard

2004 Personal Communication from Willard Steele, Tribal Historic Preservation Officer for the Seminole Tribe of Florida, to Sarah P. Ward, Archaeological Consultants, Inc., June 28.

#### Stewart, Louise

1964 "Little Remains of Rye, Once a Riverboat Town." Bradenton Herald, December 27.

Tebeau, Charlton W.

- 1966 *Florida's Last Frontier: The History of Collier County.* University of Miami Press, Coral Gables.
- 1971 A History of Florida. University of Miami Press, Coral Gables.

#### Twiggs, General D.C.

1850 Letter to George W. Crawford, Secretary of War, April 15. Letters Received by the Office of Indian Affairs 1824-1881. National Archives, Washington D.C., Record Group 75, Microfilm No. 234, Roll 807, Seminole Agency Emigration 1827-1859: 1848-1859.

#### United States Army Corps of Engineers (USACE)

1996 Manatee River, Florida: Condition of Improvement, 30 September 1996. www.saj.usace.army.mil/digitalproject/dpn/sajn\_030.htm.

#### U.S. Census Bureau

2010 Manatee County Quick Facts: http://quickfacts.census.gov/qfd/states/12/12081.html.

#### United States Congress

- 1848 Report of the Commissioner of the General Land Office, U.S. Senate Executive Document No. 49. 30<sup>th</sup> Congress, 1<sup>st</sup> Session, Washington D.C., April 28. On File, Ah-Tah-Ti-Ki Museum Archives, Clewiston.
- 1850 Message from the President of the United States, U.S. Senate Executive Document: No. 49. 31<sup>st</sup> Congress, 1<sup>st</sup> Session, Washington D.C., printed on May 23. On File, State of Florida, Division of Historical Resources, Florida State Library, Florida Room, Tallahassee.

#### United States Department of Agriculture

- 1958 Soil Survey of Manatee County. U.S. Government Printing Office, Washington, D.C.
- 1983 Soil Survey of Manatee County. U.S. Government Printing Office, Washington, D.C.

#### United States Geological Survey (USGS)

- 1972 Rye, Fla., Photorevised 1979.
- 1973a Lorraine, Fla. Photorevised 1987.
- 1973b Parrish, Fla. Photorevised 1987.

#### United States War Department

1844 Indians Remaining in Florida, &c., Document: No. 253. U.S. House of Representatives, 1<sup>st</sup> Session, Washington D.C., May 9. On File, State of Florida, Division of Historical Resources, Florida State Library, Florida Room, Tallahassee.

#### URS Corporation

- 2010 Electronic Mail Communication from URS to ACI, August.
- 2011 Electronic Mail Communication from URS to ACI, May.

Vernon, R.O. and H.S. Puri

1964 Geologic Map of Florida. U.S. Geological Survey Map Series Number 18. Florida Board of Conservation, Division of Geology, Tallahassee.

#### Warner, Joe

1980 Biscuits and Taters. Great Outdoors Publishing, St. Petersburg.

- Warner, Joe and Libby Warner
  - 1986 *The Singing River*. Bradenton.
  - 1988 Interview With Louise Lundy Simmons. Transcript on file, Manatee County Central Library, Bradenton.

#### Wharton, Barry R.

1984 Archaeological Resources of the Upper Hillsborough Flood Detention Area, Pasco and Polk Counties, Florida. Southwest Florida Water Management District, Brooksville.

#### Willey, Gordon R.

1949 Archaeology of the Florida Gulf Coast. *Smithsonian Institution Miscellaneous Collections,* Volume 113, Washington, D.C.

#### WilsonMiller

2004 Waters Edge Project Aerial with Cemetery and Legal Description. Aerial on file, Archaeological Consultants, Inc., Sarasota.

#### Youngblood, Page

n.d. Interview by Joe and Libby Warner; Transcript by Libby Warner. Manatee County Historical Society. Manatee County Central Library, Bradenton.

APPENDIX A: Fort Hamer ROAD APE This Appendix contains an updated FMSF form

Page	1
------	---

□ Original
☑ Update



## **ARCHAEOLOGICAL SITE FORM** FLORIDA MASTER SITE FILE

Version 4.0 1/07

Site #8 MA315
Field Date 4 / 22 / 10
Form Date 5 / 24 / 10
Recorder #

Consult Guide to Archaeological Site Form for detailed instructions.

			Consult Guide	to Archaeological Site F	orm for detailed	i instructions.		
Site Name(s)	Fort Har	ner Design of Brid	ge Over Man	atee River at Fo	rt Hamer F	Road		ting (DHR only) HR only)
								merican
				<b>DCATION &amp;</b>				
USGS 7.5 Mar	o Name & [	Date Parrish 19	73		Plat or Ot	her Map		
City/Town (withi	in 3 miles) $\underline{B}$	Bradenton		In City Limits?	es □no ☑u	unknown C	ounty Manatee	e
Township <u>34</u>	IS Rar	nge <u>19E</u> See	ction <u>17</u>	¼ section: ☑NW		SE 🗆 NE 🛛	□Irregular-name	e e:
Landgrant	ites: <b>7</b> one		asting 35890	Tax F 00 Northing	arcel # 3044380	0		
Other Coordina	ates: X:		Y:	<b>C</b> oord	linate Systen	n & Datum _		iver, .50 mile south
Address / Vicin	nity / Route	to <u>.25 mile N</u>	E of Upper	Manatee River R	Road, on so	outh bank o	of Manatee R	iver, .50 mile south
of Fort Har								
	o 11001 (0.9	j., parky						
	057		ТҮРЕ	OF SITE (ch			· · *	
☑ Land (terrestria		TING * □ Wetland (pa	lustrine)	<u>STRU</u> □ aboriginal boat	JCTURES OI		: <u>)</u> " road segment	<i>FUNCTION</i> * □ campsite
Lake/Pond (lac	ustrine)	🗖 usually	flooded	agric/farm building	🗖 midden		shell midden	extractive site
□ River/Stream/C □ Tidal (estuarine	,	e) 🗆 usually Cave/Sink (s		burial mound building remains	□ mill □ mission		shell mound shipwreck	<ul> <li>habitation (prehistoric)</li> <li>homestead (historic)</li> </ul>
Saltwater (mari		terrestri	al	cemetery/grave	🗖 mound, ne	onspecific 🛛	subsurface features	☐ farmstead
		🗆 aquatic		☐ dump/refuse ☐ earthworks	plantation		surface scatter well	<ul> <li>village (prehistoric)</li> <li>town (historic)</li> </ul>
$\square$ Other settings,	structures, fe	atures or functions _						□ quarry
			CULTUR	<b>RE PERIODS</b>	(check all	that apply	)	
ABORIGINA	<u>\L</u> * □ E	Englewood	Manasota	St. Johns (nons	pecific)	Swift Creek (	(nonspecific)	<u>NON-ABORIGINAL</u> *
Alachua		Fort Walton	Mississippian     Meunt Toylor	St. Johns I		Swift Creek,		□ First Spanish 1513-99
□ Archaic (nonsp □ Archaic, Early	,	Glades (nonspecific) Glades I	Mount Taylor Norwood	□ St. Johns II □ Santa Rosa		□ Swift Creek, □ Transitional	Late	☐ First Spanish 1600-99 ☐ First Spanish 1700-1763
Archaic, Middle		Glades II	Orange Paleoindian	Santa Rosa-Sw			nd (nonspecific)	☐ First Spanish (nonspecific) ☐ British 1763-1783
Archaic, Late Belle Glade		Glades III Hickory Pond	Paleoindian Pensacola	□ Seminole (nons □ Seminole: Colo		Weeden Isla Weeden Isla		Second Spanish 1783-1821
Cades Pond		_eon-Jefferson	Perico Island	□ Seminole: 1st V		Prehistoric (r		American Territorial 1821-45
<ul> <li>Caloosahatche</li> <li>Deptford</li> </ul>		Valabar I Valabar II	□ Safety Harbor □ St. Augustine	Seminole: 2nd V		Prehistoric n Prehistoric c		American Civil War 1861-65 American 19th Century
·		ana ar anaoifia aub n	-	sites, give specific dates	if known)			American 20th Century
				sites, give specific dates	5 II KHOWII.)			African-American
	★ Cons	sult Guide to Arch	aeological Site	Form for preferred	descriptions	not listed ab	ove (data are co	ded fields).
	_		<b>DPINION</b>	OF RESOUR	<b>F SIGN</b>	IFICAN	∩ <b>F</b>	
		ually for National tributor to a Natio			]yes IØn ]yes IØn		Ifficient information	
								hin the project APE
				· · · · · · · · · · · · · · · · · · ·				
Recommendat	tions for Ov	vner or SHPO Ac	tion No furth	er work for that	portion of	the site w	hich falls wit	hin the project APE
	DHR US	E ONLY		OFFICIAL EVA	LUATION		DHR	USE ONLY
NR List Date		HPO – Appears to	meet criteria for N			cient info	Date /	/ Init.
		EEPER – Determin					Date/	_/ IIII
Owner Obje		R Criteria for Evalu			e National Reg	iister Bulletin 1	15, p. 2)	
	HR6E	E045R0107 Florida M	aster Site File / Div. o	of Historical Resources / R	R. A. Gray Bldg / 5	500 S Bronough	St., Tallahassee, FL 🗧	32399-0250

## **ARCHAEOLOGICAL SITE FORM**

Site #8 MA315

<ul> <li>□ no field check</li> <li>□ literature search</li> <li>□ informant report</li> <li>□ remote sensing</li> <li>Other methods; numl</li> <li>16 within genera</li> </ul>	SITE DETECTION * □ exposed ground □ posthole digger □ augersize: □ unscreened shovel ber, size, depth, pattern c 1 area); 50 x 50 x 10	□ screened shovel  of units; screen size (atta 0 cm; 25 m offset in	□ bounds unknown □ none by recorder ☑ literature search □ informant report ch site plan) <u>18 shove</u> tervals (i.e., 12.5 m	□ insp expo □ posthole t □ augersiz el tests (2 w	ensing sed ground rests re: <u></u>	□ screene □ block ex	cavations
Extent Size (m <sup>2</sup> ) un	<b>Depth/stratigraphy</b>		ESCRIPTION				
	on - Components (check on in plan (refer to attached			ple componen oral and functio		ncertain ns:	
Integrity - Overall dist Disturbances / threat	turbance*: □ none see s / protective measures _	n □ minor ☑ substa development/propos	ntial □ major □ re sed bridge/none	edeposited [	☐ destroyed- <b>d</b>	ocument!	unknown
Surface collection: a	rea collected m <sup>2</sup>	# collection units	Excav	vation: # nonc	contiguous bloc	cks	
COLLECTION SELE         □ unknown       □ ur         □ se         □ m         SPATIAL CONTROL         □ uncollected       □ ge         □ uncollected       □ ge         □ unknown       □ cc         □ Va       □ va         ☑ Other no artifac         DIAGNOSTICS       (typ)         1.	selective (all artifacts) elective (some artifacts) ixed selectivity * eneral (not by subarea) ontrolled (by subarea) ariable spatial control	or (E)stimate? Surface ARTIFACT CATEG Pick exactly one cod bone-animal bone-human bone-unspecific bone-worked brick/building d ceramic-aborig ceramic-aborig daub y: e.g., Suwanee ppk, he 4. 5. 6. ENVII	CORIES* and DISPOSITion         e from Disposition List	<i>TIONS</i> *         ⇒ ⇒ ⇒ ⇒         >nlocal         original         nprecious         ecious/coin         vorked         rked		pone-human) List* ways collected in category cc rst hand, but n nd subsequent eported catego e/whiteware	llected ot collected ly left at site ry present ) N= N=
Natural community (F Local vegetation <u>liv</u> Topography* <u>hill-s</u> Present land use <u>Re</u>	NAI category* or leave blank). 'e oaks, cabbage palr lope	ns	Min E Soil association Wabas	levation <u>1.5</u>	_meters Ma	x Elevation_	
			<b>IENTATION</b>	_	_		_
each separately maintaine	tation Not Filed with the st d collection, describe (1) docur eld notes on file and d	nent type(s),* (2) maintaining o	rganization,* (3) file or access	other important do sion nos., and (4)	ocuments that are descriptive inform	permanently ad ation.	ccessible: For
Manuscripts or Public Manatee River R		parate sheet if needed, give FM			743; ACI 20	05 (Uppe	r
Informant Information	ו (name / address / phone / affi						
Recorder Information 6206/ACI	I (name / address / phone / affi	iation) Lee Hutchinson	n/8110 Blaikie Cou	rt, Suite A,	Sarasota, FI	_ 34240/9	41-379-
Require Attachme		<b>OPY OF 7.5' USGS Q</b> 3,600 or larger. Show b					

FIELD METHODS (check all that apply)



## ARCHAEOLOGICAL SITE FORM

Site #8<u>MA315</u>



USGS MAP

Parrish, Florida





ARCHAEOLOGICAL CONSULTANTS INCORPORATED

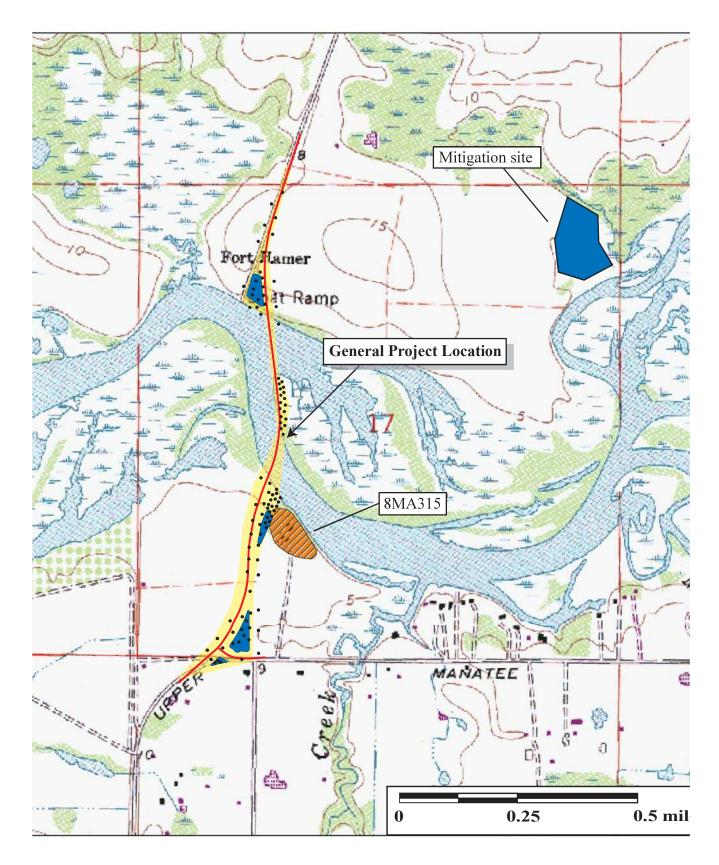
Page 4 update

## ARCHAEOLOGICAL SITE FORM

Site #8<u>MA315</u>

USGS MAP

Parrish, Florida



ARCHAEOLOGICAL CONSULTANTS INCORPORATED

APPENDIX B: Rye Road APE FMSF Forms (Note all these resources have been submitted to the SHPO as part of previous CRAS reports)

Page 1	ARCHAEOLOGICAL SITE FORM FLORIDA MASTER SITE FILE	Site #8 <u>MA715</u> Recorder Site #
Original	Version 2.2 3/97	Field Date 9/25/06
(give site #)	Consult Guide to Archaeological Site Forms for detailed instructions.	Form Date 9/29/06
Site Name(s) Rye Bridge Mound		Multiple Listing [DHR only]
Project Name CRAS Upper Manatee Riv		FMSF Survey #
	972, PI 1979 County	federal  foreign  Native Amer.  unknwn
Township <u>34S</u> Range <u>19E</u> Section <u>13</u>	Check if Irregular Section; Qtr. Section (check all that apply	): 🔲 NE 🗔 NW 🗔 SE 🔀 SW
Landgrant	Tax Parcel # (s)	
City/Town (if within 3 mi.) UTM: Zone 16 X 17 Easting 364		🗌 y 🔀 n 🗌 unknown
Address/ Vicinity of/ Route to From I-75 ta west side of Rye Road.	ke SR 64 east to Rye Road, turn northeast, site may	have been on north bank of river
Name of Public Tract (e.g., park) Rye W	lilderness Park	
TYPE OF SITE (C	heck all choices that apply; if needed write others	in at bottom)
<u>SETTING</u> *	STRUCTURES - OR - FEATURES*	FUNCTION *
Land- terrestrial	acustrine 📃 aboriginal boat 📃 fort 📃 roa	ad segment none specified
Cave/Sink- subterranean		ell midden
└── terrestrial └── <u>Tidal-</u> <i>estuarin</i>		ell mound
aquatic <u>Saltwater-</u> n		pwreck Labitation (prehistoric)
└── intermittently flooded └── marine uns		osurface features  homestead (historic)
└─ <u>Wetland-</u> palustrine └─ "high energy		face scatter
usually flooded I wow energy	v" marine  └── earthworks  └── platform mound  └── we	
Sometimes flooded		Li town (historic)
└── usually dry └── Other		uarry
		ly, don't also use <i>Glades I</i> )
	les unspec. St. Augustine Seminole: 2d War t	
	ory Pond St. Johns Ia Seminole: 3d War ( n-Jefferson St. Johns Ib Seminole unspecifi	
Archaic, Middle Glades Ib Mala		X First Spanish 1700-1763
	abar II St. Johns IIa Swift Creek, Late	First Spanish unspecified
_ ·	asota 🔄 St. Johns IIb 📃 Swift Creek, unspe	
	nt Taylor St. Johns IIc Transitional	Second Spanish 1783-1821
Belle Glade II     Glades IIc     Norv       Belle Glade III     Glades II unsp.     Orar		American Territorial 1821-45
	oindian Santa Rosa Weeden Island uns	
Belle Glade unspec Glades IIIb	sacola 🛛 🗍 Santa Rosa-Swift Creek 🗍 Prehistoric noncera	
	co Island 🛛 Seminole: Colonization 📃 Prehistoric ceramic	·
□ Deptford □ Glades III unsp. Safe □ Other (Less common phases are not check-listed. F	ty Harbor Seminole: 1st War To 2d L Prehistoric unspeci or historic sites, also give specific dates if known.)	fied African-American
	orm for preferred descriptions not listed above (data are "c RVEYOR'S EVALUATION OF SITE	oded fields" at the Site File).
		ocal register if eligible:
Individually eligible for National Register?	$\blacksquare$ no $\square$ insufficient info	
Potential contributor to NR district?	X no insufficient info	ar if 9MA715 was located on parth
	ated; limit to 3 lines; attach full justification) It remains uncle $\Gamma$ 34S, R19E, S13) was tested. No evidence of 8MA71	
Recommendations for Owner or SHPO Ac	tion None	
DHR USE ONLY****	*********OFFICIAL EVALUATIONS*************	DHR USE ONLY
NR DATE KEEPER-NR E SHPO-NR ELI		Date cient info Date
DELIST DATE LOCAL DESIG		Date
National Register Criteria for Evaluation	a b c d (See National Register Bulletin 1	

Phone (904) 487-2299/Suncom 277-2299/Fax (904) 921-0372/E-mail fmsfile@mail.dos.state.fl.us Computer Document File P:\FSF\DOCS\FORMS\AR\_FORM\_V2.2DOC

C-79

## **ARCHAEOLOGICAL SITE FORM**

Page 2

Site # 8 MA715

Consult Guide to Archaeological Site Form for detailed instructions.

FIELD ME	THODS							
SITE DETECTION*				SITE	BOUNDA	RIES*		
no field check X exposed grou	und X	screened shovel	bounds	unknown	remote se		screened shove	el
☐ literature search ☐ posthole digg				y recorder		sed ground X so		•
informant report augersize:				e search	posthole 1	•	ock excavations	
remote sensing unscreened s					augersiz		stimate or guess	
<b>5</b>				init report			limate of guess	
Other methods; number, size, depth, pa	ittern of unit	s; screen size (atta	ich site plan)					
		SIT	E DESCRIPTIO	ON				
Extent Size (m2) Depth/str	atigraphy o	f cultural deposit	no cultural mate	erials recov	ered; 0-60 b	rown shell/crushe	ed limestone	
fill, 60-100 brown clay	5 1 5	I.			,			
<u>,</u>								
Temporal Interpretation*- Componer	nts (check (	one). Single	prob single	prob mu	ltiple X m	ultiple Uncertai	in 🗌 unknow	'n
Describe each occupation in plan (refer		, -		•	•	•		
Describe each occupation in plan (refer	to attached	large scale map) a	ind stratigraphically	. Discuss to	emporaranu i			
Integrity Overall disturbance*:			tial 🗌 masian 🗍 n	a da na a ta d				
						a-document ! 🗀 ur	iknown	
Disturbances/threats/protective mea	sures Its	site was located in	n the vicinity it is r	no longer e	extant			
		,						
Surface: area collected m2	# collect	ion units		Exca	vation: # noi	ncontiguous blocl	<s< td=""><td></td></s<>	
			ARTIFACTS					
Total Artifacts # 0c	(C)ount	or (E)stimate?	Surface #		(C) or (E)	Subsurface #	(C) a	or (E)
COLLECTION SELECTIVITY*	_(0)04/10							
unknown unselective (all artifa	acte)		one code from Dis			Disposition Li		
				•		•		
, , , , , , , , , , , , , , , , , , ,	acis)	bone-an		exotic-no	niocai	A- category alwa	-	
		bone-hu		glass		-	n category collecte	
SPATIAL CONTROL*			ispecified	lithics-abo	-		t hand, but not col	
uncollected general (not by suba		bone-wo		metal-nor		R- collected and	I subsequently left	at site
unknown controlled (by subar	ea)		ilding debris	metal-pre	cious/coin	I- informant rep	oorted category pre	esent
variable spatial cont	rol	ceramic	-aboriginal	shell-unw	vorked	U- unknown		
Other		ceramic	-nonaboriginal	shell-worl	ked			
		daub		Others:				
Artifact Comments				_				
DIAGNOSTICS (Type or mode,	and freque	ency: e.g., Suwan	nee ppk, heat-tre	ated chert.	Deptford Cl	heck-stamped, irc	onstone/whitew	are)
1.	N=			NI	9.	• •	N=	,
2	N=			N			N=	
2	N=			N=	10 11		N=	
3								
4	N=	8		N=	12		N=	
			ENVIRONM	IENT				
Nearest fresh water type* & name	(incl_relicts	ource) Manatee F			Distar	nce (m)/bearing	10m N	
Natural community (FNAI category*					Distai	ice (iii)/bearing		
Local vegetation oak, cabbage paln			vanip					
				Min E	laurations of C	- 1		
Topography* Floodplain					levation 1.5	5meters Max	Elevation 3	_meters
Present land use <u>county park</u>								
SCS soil series Felda-Wabasso,fro	eq. flooded		Soil assoc	ciation <u>My</u>	/akka-Wavel	land-Cassia		
		FURT	HER INFORM					
	- '1							
Informant(s): Name/Address/Phone/Em			1 + /	<b>)</b>		*		
Describe field & analysis notes, artifa	acts, photos	s. For each, give	type <sup>*</sup> (e.g., notes	), curating	organization	n ^, accession #s,	and short desc	ription.
Manuscripts or Publications on the s			give FMSF# if rele	vant) CRAS	S Waters Ed	ge, Manatee Cou	nty, Florida	
CRAS Upper Manatee River Road F	'D&E, Man	atee County, Flor	ida					
				0/044 677	0000/01/			
Recorder(s): Name/Addr./Phone/En	nall ACI/P	O Box 5103, Saras	sota, FL 34277-510	13/941-379-6	5206/941-379	6216/ACIFlorida@	comcast.net	
Affiliation* or FAS Chapter								
* Consult Guide to Arc	haeologica	al Site Form for p	referred descripti	ons not list	ed above (d	ata are "coded fie	elds" at the Site	File).
SITE PLAN & USGS REQUIREDAt 1"=300"	<del></del>				······			

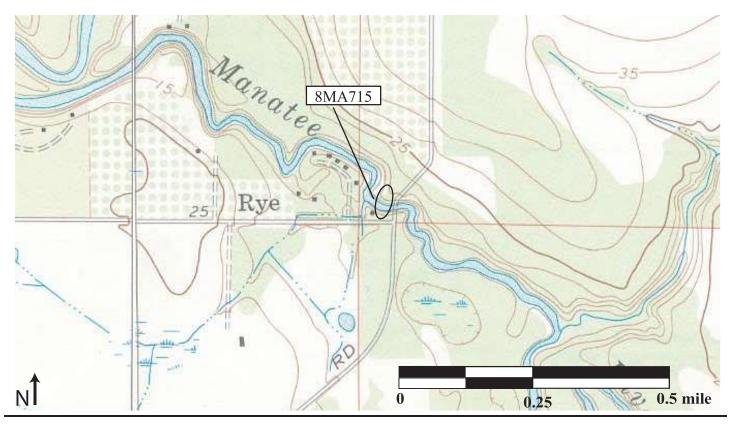


## ARCHAEOLOGICAL SITE FORM

Site #<u>8MA715 update</u>

## USGS MAP

Township 34 South, Range 19 East Rye Fla. 1972, PI 1979





ARCHAEOLOGICAL CONSULTANTS INCORPORATED

Page 1 /		STORICAL CEME	TERY FORM	Site #8 <u>MA1343</u>
Original	tittiti (	Florida Master S	ite File	Recorder # 1/1
🗵 Update (give site # 🕅		Version 3.0: 8		Field Date 1/8/07
at right)	*Col	onsult Guide to the Historical Cemetery Fo LOCATION & IDENTIFIC	orm for detailed instructions	Form Date <u>1/15/07</u>
Cemetery Name(s) Mite		LOCATION & IDENTIFIC		g [DHR only]
Project Name CRAS Upp	per Manatee River Roa		FM	SF Survey #
		R 64 east to Rye Road, turn north	neast (left). Cemetery is .4	5 miles north of Manatee
River on west side of R	tye Road.			
Nearest City/Town (withir	three miles) Parrish	In Current	t City Limits? Dyes	⊠no □unknown
		cel #(s) (optional) <u>513505008</u>	· · ·	
	. , .		private-unspecified City	/ □county
□state □feder Public Tract Enclosing Ce			unknown	
		MAPPING		
USGS 7.5' Map Name ar	id Date <u>Rye, Fla. 1972</u>	<u>2, PI 1979</u>		
		3 ¼ section □NW ⊠SW □ ¼ section □NW □SW □SI		
		HISTORY		
		ear_ <u>1879</u> _ <b>O</b> wnership History (ε Rutland, Richard Knowles, John		
		eason(s) Burials Ceased <u>comm</u>		
Parrish, north of Mitchell	ville/Rye			
Range of Death Dates		Most Recent	(O)bserved or (R	esearched? <u>0</u>
Acreage Expansions/Date		al History Buried in Cemetery <u>Or</u>	alu markar in comptonu io f	ar Thomas Lirgubart (d 1001)
Father-In-law to Samuel				<u>or momas orgunan, (u. 1664)</u>
Previous Attempts at Rep	air, Cleaning, or Resto	oration? <u>None observed</u> .		
	GENI	ERAL DESCRIPTION OF	CEMETERY	
Type (Check all that apply	y) 🖾 community	□company town	□epidemic □family	□fraternal order
memorial park	□military(not natio		□national □potter's	s field
□religious Ethnic Group(s) Interred (		nt i loiner (explain).		1
	□"Rural Movemer (Check all that apply)	White non-Hispanic	□Hispanic □As	·
□African American □	(Check all that apply) ⊐American Indian-tribe:	SWhite non-Hispanic	□Hispanic □As _ □other (explain):	ian □Caribbean
□African American □ Current Status: □used for	(Check all that apply) ❑American Indian-tribe: or burials ⊠maintaine	⊠White non-Hispanic :: ed but not used □abandoned	_ □other (explain): Size: <u>_300</u> ft_X <u>15</u>	ian 🗆 Caribbean
□African American □ Current Status: □used fo Total # Graves: 25	(Check all that apply) ⊐American Indian-tribe: or burials ⊠maintaine Does Total # Inc	⊠White non-Hispanic ed but not used □abandoned clude Unmarked Graves?: ⊠ye	_ □other (explain): Size: _ <u>300</u> ft X _ <u>15</u> es □no	ian □Caribbean 0ft oracres
□African American □ Current Status: □used fo Total # Graves: 25	(Check all that apply) ⊐American Indian-tribe: or burials ⊠maintaine Does Total # Inc Graves? <u>Manasota Ge</u>	⊠White non-Hispanic ed but not used □abandoned clude Unmarked Graves?: ⊠ye eonealogical Society 1982 survey	□other (explain): Size: _ <u>300</u> ft X _ <u>15</u> es □no y notes approximately 25 g	ian □Caribbean 0ft oracres
□African American □ Current Status: □used fo Total # Graves: <u>25</u> Evidence/# of Unmarked Condition: □well maintation ⊠not maintained, but of	(Check all that apply) □American Indian-tribe: or burials ⊠maintaine Does Total # Inc Graves? <u>Manasota Ge</u> ained □some ar can identify □not mair	White non-Hispanic ed but not used □abandoned clude Unmarked Graves?: ⊠ye <u>eonealogical Society 1982 survey</u> reas maintained, others neglecte ntained, hard to identify	□other (explain): Size: _ <u>300</u> ft X _ <u>15</u> es □no y notes approximately 25 c d □poorly maintained □not identifiable but kr	ian □Caribbean i0ft_oracres graves, only 1 marked nown to exist (explain):
□African American □ Current Status: □used for Total # Graves: 25 Evidence/# of Unmarked Condition: □well maintate ⊠not maintained, but of one marker with pipe fer	(Check all that apply) ☐American Indian-tribe: or burials ⊠maintaine Does Total # Inc Graves? <u>Manasota Ge</u> ained □some ar can identify □not mair ence, other graves noted	White non-Hispanic and but not used □abandoned clude Unmarked Graves?: ⊠yee <u>eonealogical Society 1982 survey</u> reas maintained, others neglecte ntained, hard to identify and as existing on parcel but not identify	□other (explain): Size: _ <u>300</u> ft X _ <u>15</u> es □no y notes approximately 25 c d □poorly maintained □not identifiable but kr	ian □Caribbean i0ft_oracres graves, only 1 marked nown to exist (explain):
□African American □ Current Status: □used for Total # Graves: <u>25</u> Evidence/# of Unmarked Condition: □well maintat ⊠not maintained, but of one marker with pipe fer Cemetery Boundary Type	(Check all that apply) ☐American Indian-tribe: or burials ⊠maintaine Does Total # Inc Graves? <u>Manasota Ge</u> ained ☐some ar can identify ☐not mair <u>ence, other graves note</u> e: ⊠ fence ☐wall ☐	⊠White non-Hispanic  ed but not used □abandoned clude Unmarked Graves?: ⊠yee eonealogical Society 1982 survey reas maintained, others neglecte ntained, hard to identify d as existing on parcel but not id □hedge □other (explain):	□other (explain): Size: <u>300</u> ft X <u>15</u> es □no y notes approximately <u>25 c</u> d □poorly maintained □not identifiable but kr entified, most of parcel nov	ian □Caribbean i0ft_oracres graves, only 1 marked nown to exist (explain):
□African American □ Current Status: □used for Total # Graves: <u>25</u> Evidence/# of Unmarked Condition: □well maintat ⊠not maintained, but of one marker with pipe fer Cemetery Boundary Type	(Check all that apply) ☐American Indian-tribe: or burials ⊠maintaine Does Total # Inc Graves? <u>Manasota Ge</u> ained ☐some ar can identify ☐not mair <u>ence, other graves note</u> e: ⊠ fence ☐wall ☐	White non-Hispanic and but not used □abandoned clude Unmarked Graves?: ⊠yee <u>eonealogical Society 1982 survey</u> reas maintained, others neglecte ntained, hard to identify and as existing on parcel but not identify	□other (explain): Size: <u>300</u> ft X <u>15</u> es □no y notes approximately <u>25 c</u> d □poorly maintained □not identifiable but kr entified, most of parcel nov	ian □Caribbean i0ft_oracres graves, only 1 marked nown to exist (explain):
□African American □ Current Status: □used fo Total # Graves: <u>25</u> Evidence/# of Unmarked Condition: □well maintat ⊠not maintained, but o <u>one marker with pipe fe</u> Cemetery Boundary Type Describe Cem. Boundary Historical Vegetation (tree	(Check all that apply) ☐American Indian-tribe: or burials ⊠maintaine Does Total # Inc Graves? <u>Manasota Ge</u> ained ☐some ar can identify ☐not mair ence, other graves noted e: ⊠ fence ☐wall I ( e.g. "cast iron fence", es, shrubs, flowers) <u>no</u>	⊠White non-Hispanic     ☐     with the non-Hispanic     with the	□other (explain): Size: <u>300</u> ft X <u>15</u> s □no y notes approximately 25 c d □poorly maintained □not identifiable but kr entified, most of parcel nov ence	ian Caribbean <u>0ft oracres</u> raves, only 1 marked nown to exist (explain): w citrus grove
□African American □ Current Status: □used fo Total # Graves: <u>25</u> Evidence/# of Unmarked Condition: □well maintat ⊠not maintained, but o <u>one marker with pipe fe</u> Cemetery Boundary Type Describe Cem. Boundary Historical Vegetation (tree Grave Groupings (Check	(Check all that apply) ☐American Indian-tribe: or burials ⊠Imaintaine Does Total # Inc Graves? <u>Manasota Ge</u> ained ☐some ar can identify ☐not mair ence, other graves note e: ⊠ fence ☐wall I r (e.g. "cast iron fence", es, shrubs, flowers) <u>no</u> all that apply) ☐fami	⊠White non-Hispanic	□other (explain): Size: <u>300</u> ft X <u>15</u> s □no y notes approximately 25 c d □poorly maintained □not identifiable but kr entified, most of parcel nov ence	ian □Caribbean i0ft_oracres graves, only 1 marked nown to exist (explain):
□African American □ Current Status: □used fo Total # Graves: <u>25</u> Evidence/# of Unmarked Condition: □well mainta ⊠not maintained, but o one marker with pipe fe Cemetery Boundary Type Describe Cem. Boundary Historical Vegetation (tree Grave Groupings (Check No groupings apparent	(Check all that apply) ☐American Indian-tribe: or burials ⊠maintaine Does Total # Inc Graves? <u>Manasota Ge</u> ained □some ar can identify □not mair <u>ence, other graves note</u> e: ⊠ fence □wall I r (e.g. "cast iron fence", es, shrubs, flowers) <u>no</u> all that apply) □fami <u>t as only one grave is m</u>	⊠White non-Hispanic     ☐	□other (explain): Size: <u>300</u> ft X <u>15</u> s □no y notes approximately 25 c d □poorly maintained □not identifiable but kr entified, most of parcel nov ence	ian □Caribbean i0ft oracres iraves, only 1 marked nown to exist (explain): w citrus grove heritage □other (explain):
□African American □ Current Status: □used fo Total # Graves: <u>25</u> Evidence/# of Unmarked Condition: □well maintat ⊠not maintained, but o <u>one marker with pipe fe</u> Cemetery Boundary Type Describe Cem. Boundary Historical Vegetation (tree Grave Groupings (Check	(Check all that apply) ☐American Indian-tribe: or burials ⊠maintaine Does Total # Inc Graves? <u>Manasota Ge</u> ained □some ar can identify □not mair <u>ence, other graves note</u> e: ⊠ fence □wall I r (e.g. "cast iron fence", es, shrubs, flowers) <u>no</u> all that apply) □fami <u>t as only one grave is m</u>	⊠White non-Hispanic	□other (explain): Size: <u>300</u> ft X <u>15</u> s □no y notes approximately 25 c d □poorly maintained □not identifiable but kr entified, most of parcel nov ence	ian □Caribbean 0ft oracres raves, only 1 marked nown to exist (explain): w citrus grove
□African American □ Current Status: □used fo Total # Graves: 25 Evidence/# of Unmarked Condition: □well maintat ⊠not maintained, but o one marker with pipe fe Cemetery Boundary Type Describe Cem. Boundary Historical Vegetation (tree Grave Groupings (Check <u>No groupings apparent</u> Groupings Indicated By (fer Public Access □Un	(Check all that apply) ☐American Indian-tribe: Does Total # Inc Graves? <u>Manasota Ge</u> ained ☐some ar can identify ☐not mair ence, other graves noter e: ⊠ fence ☐wall I ( (e.g. "cast iron fence", es, shrubs, flowers) <u>no</u> all that apply) ☐fami t as only one grave is m Check all that apply) limited ⊠Restr	⊠White non-Hispanic     ☐	□other (explain): Size: <u>300</u> ft X <u>15</u> s □no y notes approximately 25 c d □poorly maintained □not identifiable but kr entified, most of parcel nov ence y □religious □ethnic □hedge □wall	ian Caribbean  Oft oracres  raves, only 1 marked  nown to exist (explain):  w citrus grove  heritage □other (explain):  □other (explain):
□African American □ Current Status: □used fo Total # Graves: 25 Evidence/# of Unmarked Condition: □well maintat ⊠not maintained, but one marker with pipe fe Cemetery Boundary Type Describe Cem. Boundary Historical Vegetation (tree Grave Groupings (Check No groupings apparent Groupings Indicated By ( Public Access □Un Surroundings [use (N)one	(Check all that apply) ☐American Indian-tribe: Does Total # Inc Graves? <u>Manasota Ge</u> ained ☐some ar can identify ☐not mair ence, other graves noter e: ⊠ fence ☐wall I r (e.g. "cast iron fence", es, shrubs, flowers) <u>no</u> all that apply) ☐fami t as only one grave is m Check all that apply)  limited ⊠Restr e, ( <b>S</b> )ome, ( <b>M</b> )ost, ( <b>A</b> )II	⊠White non-Hispanic     ☐	□other (explain): Size: <u>300</u> ft X <u>15</u> s □no y notes approximately 25 c d □poorly maintained □not identifiable but kr entified, most of parcel nov ence y □religious □ethnic □hedge □wall alResidentialInst	ian □Caribbean 0ft oracres raves, only 1 marked nown to exist (explain): w citrus grove heritage □other (explain): □other (explain): ututional _A_Undeveloped
□African American □ Current Status: □used fo Total # Graves: 25 Evidence/# of Unmarked Condition: □well maintat ⊠not maintained, but one marker with pipe fe Cemetery Boundary Type Describe Cem. Boundary Historical Vegetation (tree Grave Groupings (Check No groupings apparent Groupings Indicated By ( Public Access □Un Surroundings [use (N)one Threats (Check all that ap	(Check all that apply) ☐American Indian-tribe: Does Total # Inc Graves? <u>Manasota Ge</u> ained ☐some ar can identify ☐not mair ence, other graves noted e: ⊠ fence ☐wall ☐ r (e.g. "cast iron fence", es, shrubs, flowers) <u>no</u> all that apply) ☐fami t as only one grave is m Check all that apply) limited ⊠Restr e, (S)ome, (M)ost, (A)ll pply) ☐abandonment	☑White non-Hispanic         ed but not used □abandoned         clude Unmarked Graves?: ☑ye         eonealogical Society 1982 survey         reas maintained, others neglecte         ntained, hard to identify         d as existing on parcel but not id         □hedge □other (explain):	□other (explain): Size: <u>300</u> ft X <u>15</u> s □no y notes approximately 25 c d □poorly maintained □not identifiable but kr entified, most of parcel nov ence y □religious □ethnic □hedge □wall alResidentialInst □public development	ian Caribbean  Oft oracres  raves, only 1 marked  nown to exist (explain):  w citrus grove  heritage □other (explain):  □other (explain):
□African American □ Current Status: □used fo Total # Graves: 25 Evidence/# of Unmarked Condition: □well mainta ⊠not maintained, but o one marker with pipe fe Cemetery Boundary Type Describe Cem. Boundary Historical Vegetation (tree Grave Groupings (Check No groupings apparent Groupings Indicated By (f Public Access □Un Surroundings [use (N)one Threats (Check all that ap □mining or timbering	(Check all that apply) ☐American Indian-tribe: Does Total # Inc Graves? <u>Manasota Ge</u> ained ☐some ar can identify ☐not mair ence, other graves noted be: ⊠ fence ☐wall I r (e.g. "cast iron fence", es, shrubs, flowers) <u>no</u> all that apply) ☐fami t as only one grave is m Check all that apply) limited ⊠Restr e, (S)ome, (M)ost, (A)II pply) ☐abandonment ⊠other (explain	⊠White non-Hispanic     ☐	□other (explain): Size: <u>300</u> ft X <u>15</u> s □no y notes approximately 25 c d □poorly maintained □not identifiable but kr entified, most of parcel nov ience y □religious □ethnic □hedge □wall alResidentialInst □public development evelopment	ian □Caribbean 0ft oracres raves, only 1 marked nown to exist (explain): w citrus grove heritage □other (explain): □other (explain): ututional _A_Undeveloped

Check if Historical Structure Form completed

Check if Archaeological Site Form completed

Florida Master Site File/Div. of Historical Resources/Gray Bldg/500 S. Bronough St/Tallahassee FL 32399-0250 Phone (850) 487-2299/Suncom 277-2299/Fax (850) 921-0372/E-mail fmsfile@mail.dos.state.fl.us FDHR Form Number HRXXXXXX-98 Computer Document File P:\FSF\DOCS\FORMS\CM\_V30ms.doc

Page	2
Lagu	-

## HISTORICAL CEMETERY FORM

Site #8 MA1343

\*Consult Guide to the Historical Cemetery Form for detailed instructions

			GRAVES	5		
If question requests N/S	/M/A, estimat	e proportions	s by using a letter (A)II.	as follows: (N)o	one/Very Few, (S)ome	e, (M)ost, (A)II/Nearly
<b>O</b> rientation (N/S/M/A) (com <b>M</b> arked Graves (N/S/M/A) (	complete all th	hat apply) <u>1</u>	East/West Headstones Graves mounded	North/Sout Marked wit Graves de	th objects or plants (ne	(explain): o headstone on grave)
If Other Method(s) of Marki Marker Materials (Check all Cast iron white b		ed, List and Gi ⊠marble □sandstone	□concrete/cem	ent □fieldstor □wood	ne ⊡granite ⊡other (expla	□wrought iron in below):
Describe Grave Articles For	und in Cemete	ery <u>None obse</u>	erved.			
Marker Conditions (N/S/M/A		Bi	roken or in fragmei	ntsDeliberatel		-
Other Notable Conditions C off of it's base and replaced	d facing west .	. The pipe fen	ce surrounding the	grave is in ruins.		east, but was knocked
Distinctive Gravemarkers, M		nd/or Architect		e marker is a colur		life, decorated with a
<u>Clover symbolizing the Cl</u> Signatures of Stone Carver				noting membershi	p in the Freemasons.	
		REC	ORDER'S EVA	LUATION		
Potentially Eligible for Local Name of Local Register in				t information		
Individually Eligible for Nat. Potential Contributor to NR Areas of Historical Significa <u>Community Planning an</u>	Register? District? ance (See Nati	□yes I≥ ional Register	Ino □insufficier	it information it information r categories: e.g. '	"architecture", "ethnic	heritage", etc.):
Explanation of Evaluation (r This cemetery, establishe						narker remains with no
evidence of the approximation gravestones, architectura	ately 24 unma	rked graves.	Because the ceme	tery is in such a de	eteriorated state with r	
	·		DOCUMENTA	TION		C 11
Research Methods (Consu	It Guide to th	e Historical C	emetery Form for	detailed instructio	ons) <u>literature search</u>	, field survey
Bibliographic References (A where available): <u>Manasota</u> edition, 1982, <u>Manatee Cou</u> <u>December 1964.</u> Local <b>C</b> ontact: Name/Addr	a Genealogical unty Public Lib	I Society, Tom rary; Louise S	bstone Inscriptions tewart, "Little Rem	in Cemeteries of ains of Rye, Once	Manatee County, Flor a Riverboat Town," B	ida 1850-1980, first_ radenton Herald, 27
Recorder(Name/Address/P _(941)379-6206/Archaeolo		/	gical Consultants,	Inc./ 8110 Blaikie	Court, Ste A, Sarasota	a, FL 34240/
Photographs: Required. R entrance, representative ge Describe and Give Location	Request the us	se of B&W prir	or unusual monum	ents or markers, a	nd damage or neglect	-
						<b>1 1 7</b>
				UATIONS ===	===DHR USE ON	
NR DATE	SHPO-NR EL	ELIGIBILITY LIGIBILITY*:	*: □yes □no □yes □no	□potentially el	lig. □insufficient inf	Date// o.
Date/_/ DELIST DATE	LOCAL DES	IGNATION*:				Date

└──/── Local office \_\_\_\_ National Register Criteria for Evaluation □a □b □c □d

## HISTORICAL CEMETERY FORM PHOTOGRAPHS

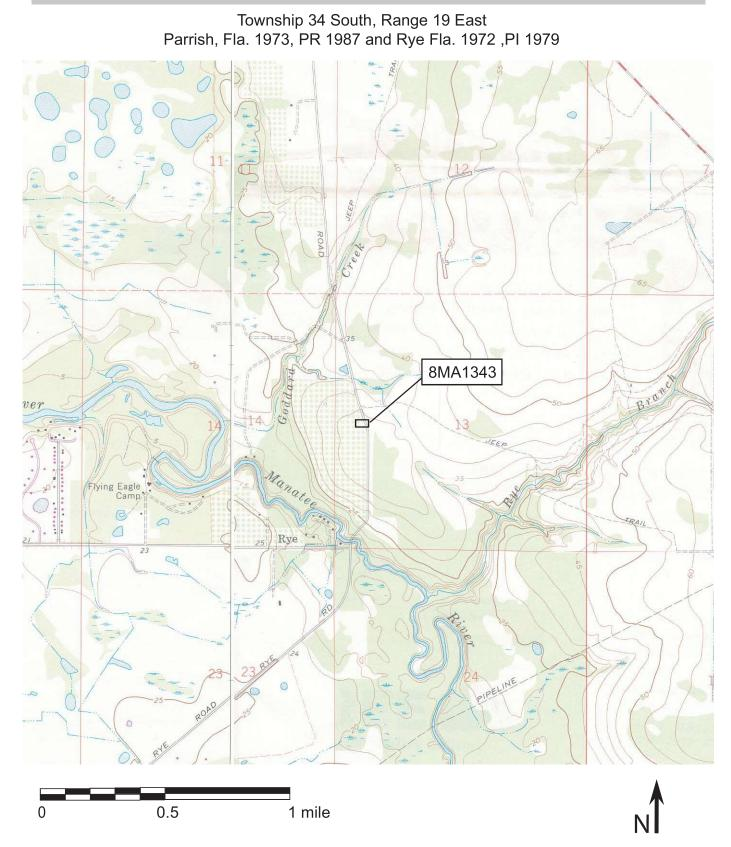


Grave marker west of Rye Road



Newly installed fence surrounding cemetery and grave marker west of Rye Road

## **USGS MAP**



Page 1	ARCHAEOLOGICAL SITE FORM	Site #8 MA1344		
-	FLORIDA MASTER SITE FILE Recorder Site #			
X Original	Version 2.2 3/97	Field Date 3/9/04		
Update (give site #)	Consult <i>Guide to Archaeological Site Forms</i> for detailed instructions.	Form Date <u>3/15/04</u>		
Site Name(s) Wa	aters Edge Historic Scatter Multiple	e Listing [DHR only]		
		Survey #		
Ownership: X private-p USGS 7.5 Map Nat	profit 🗌 private-nonprofit 🗌 private-individ. 🗌 private-unspecifd. 🗌 city 🗌 county 🔲 state 🔲 federal 🗌	foreign Native Amer. unknwn		
Township 34S Ra	nge <u>19E</u> Section <u>13</u> Check if Irregular Section; Qtr. Section (check all that apply): N	IE 🗆 NW 🗆 SE 🖾 SW		
Landgrant	Tax Parcel # (s)			
City/Town (if within 3		🗙 n 🗌 unknown		
	/ Route to From I-75 take SR 64 east to Rye Road, turn northeast, site is 0.45 miles	s north of Manatee River on		
west side of Rye R Name of Public Tra				
Name of Fublic Tra				
	TYPE OF SITE (Check all choices that apply; if needed write others in at b	pottom)		
	SETTING * STRUCTURES - OR - FEATURES*	FUNCTION *		
Land- terrestrial	Lake/Pond- lacustrine aboriginal boat fort road segme			
Cave/Sink- subter				
terrestrial	<u>Tidal-</u> estuarine burial mound mill unspecified shell mound			
aquatic	□ <u>Saltwater-</u> marine □ building remains □ mission □ shipwreck	habitation (prehistoric)		
intermittently floa		· · · · · · · · · · · · · · · · · · ·		
Wetland- palustrine				
usually flooded	□ "low energy" marine □ earthworks □ platform mound □ well	village (prehistoric)		
sometimes flood		town (historic)		
usually dry	Other	$\Box$ quarry		
HISTORIC CONTE	XTS (Check all that apply; use most specific subphases: e.g., if <i>Glades la</i> only, don't			
Aboriginal*	Englewood Glades unspec. St. Augustine Seminole: 2d War to 3d	Nonaboriginal*		
Alachua	Fort Walton Hickory Pond St. Johns la Seminole: 3d War On	First Spanish 1513-99		
Archaic, Early	Glades la Leon-Jefferson St. Johns Ib Seminole unspecified	First Spanish 1600-99		
Archaic, Middle	Glades Ib     Malabar I     St. Johns I unspec.     Swift Creek, Early     Glades I unsp.     Malabar II     St. Johns IIa     Swift Creek, Late	] First Spanish 1700-1763 ] First Spanish unspecified		
Archaic unspecified		British 1763-1783		
Belle Glade I	Glades IIb Mount Taylor St. Johns IIc Transitional	Second Spanish 1783-1821		
Belle Glade II	Glades IIC Norwood St. Johns II unspec. Weeden Island I	American Territorial 1821-45		
Belle Glade III	Glades II unsp. 🗌 Orange 👘 St. Johns unspecif. 👘 Weeden Island II	American Civil War 1861-65		
Belle Glade IV	🗌 Glades Illa 🔹 Paleoindian 🔄 Santa Rosa 👘 Weeden Island unspec. 🛛	American 19th Century		
Belle Glade unspec		American 20th Century		
Cades Pond	Glades IIIc Perico Island Seminole: Colonization Prehistoric ceramic	American unspecified		
Deptford	Glades III unsp. Safety Harbor Seminole: 1st War To 2d Prehistoric unspecified	African-American		
	on phases are not check-listed. For historic sites, also give specific dates if known.)			
*Consult Guide	to Archaeological Site Form for preferred descriptions not listed above (data are "coded fie	elds" at the Site File).		
	SURVEYOR'S EVALUATION OF SITE			
Potentially eligible for a		ster if eligible:		
Individually eligible for				
Potential contributor to	NR district? U yes X inc insufficient info Iuation (Required if evaluated; limit to 3 lines; attach full justification) low artifact scatter and o	diversity limits research		
potential of the site				
-				
Recommendations	for Owner or SHPO Action None			
	DHR USE ONLY**************OFFICIAL EVALUATIONS***********DHR L	JSE ONLY		
NR DATE	KEEPER-NR ELIGIBILITY yes no	Date		
	SHPO-NR ELIGIBILITY: yes no potentially elig insufficient info			
DELIST DATE	LOCAL DESIGNATION: Local office	Date		
National Register	Criteria for Evaluation a b c d (See National Register Bulletin 15, p.2)			

HR6E06401-97 Florida Master Site File/Div. of Historical Resources/ R.A. Gray Bldg/ 500 South Bronough St., Tallahassee, FL 32399-0250 Phone (904) 487-2299/Suncom 277-2299/Fax (904) 921-0372/E-mail fmsfile@mail.dos.state.fl.us Computer Document File P:\FSF\DOCS\FORMS\AR\_FORM\_V2.2DOC

## ARCHAEOLOGICAL SITE FORM

Page 2

Site # 8 MA1344

Consult Guide to Archaeological Site Form for detailed instructions.

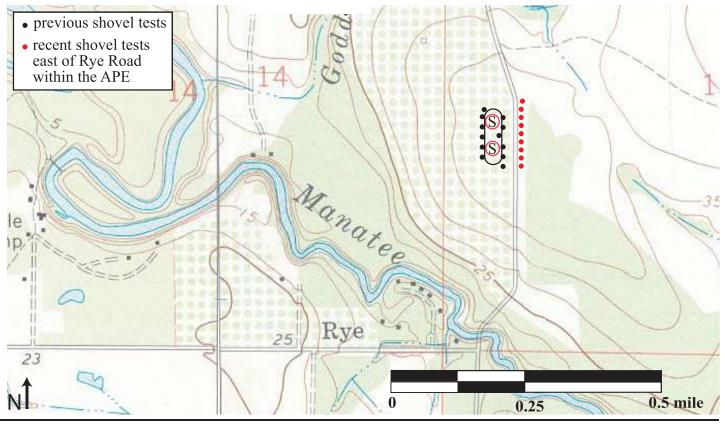
FIELD METH	DDS			
SITE DETECTION*		SIT	E BOUNDARI	IES*
no field check X exposed ground	X screened shovel	bounds unknown	remote sen	
X literature search posthole digger		none by recorder		ed ground X screened shovel
informant report augersize:		literature search	posthole tes	- —
remote sensing unscreened shove		informant report	augersize	
Other methods; number, size, depth, pattern	·			
Other methods, humber, size, deptil, pattern				
		DESCRIPTION		
Extent Size (m2) 10000 Depth/stratigr		Il artifacts recovered fro	m surface, 12 s	shovel tests excavated
in vicinity yielded no subsurface material	s or features.			
Temporal Interpretation*- Components (	, .		•	-
Describe each occupation in plan (refer to at			temporal and fur	nctional interpretation <u>Residential</u>
scatter on contemporaneous with occupa	tion of Mitchellville/Rye FL	_ ca. 1850 to 1930		
Integrity Overall disturbance*: none see		-	d 📖 destroyed-c	document ! 📖 unknown
Disturbances/threats/protective measure	s Surface scatter in activ	ve citrus grove		
<u> </u>				
Surface: area collected 10000 m2 #	collection units	Exca	avation: # nonc	contiguous blocks
	A	ARTIFACTS		
Total Artifacts # 31C (C	)ount or (E)stimate? S	Surface # 31C	(C) or (E) S	Subsurface # 0C (C) or (E)
COLLECTION SELECTIVITY*				<b>NS</b> * (example: <u>A</u> bone-human)
unknown X unselective (all artifacts)		e code from Disposition I	005000	Disposition List*
selective (some artifacts)		•		A- category always collected
mixed selectivity	bone-huma	an <mark>A</mark> glass		S- some items in category collected
SPATIAL CONTROL*	bone-unspe	ecified lithics-a	boriginal	O- observed first hand, but not collected
uncollected X general (not by subarea)	bone-worke	ed metal-ne	onprecious	R- collected and subsequently left at site
unknown controlled (by subarea)	A brick/buildir		recious/coin	I- informant reported category present
variable spatial control	ceramic-ab	• ·		U- unknown
Other	ceramic-no			
	daub	Others:		
Artifact Comments Colbalt & solarized	glass, plate glass, building			
DIAGNOSTICS (Type or mode, and			t Deptford Che	eck-stamped_ironstone/whiteware)
1. Solarized glass	105		0	N-
2. Colbalt glass	N= 3 6.	N=N=	10	NI
3. Aqua glass	N= <u>1</u> 7.	N=	10	N=
4.	N= 7. N= 8.	N=	12.	N=
4			12	
	E	ENVIRONMENT		
Nearest fresh water type* & name (incl.	relict source) <u>Tributary to C</u>	Goddard Creek	Distanc	e (m)/bearing <u>400 m N</u>
Natural community (FNAI category* or lea	ave blank) Flatwoods			
Local vegetation Orange grove				
Topography* Hill-crest		Min	Elevation 12	meters Max Elevation 14 meters
Present land use Orange grove				
SCS soil series Palmetto sand		Soil association N	/lyakka-Wavelai	nd-Cassia
	EUDTUR			
	FURTHE	ER INFORMATION		
Informant(s): Name/Address/Phone/Email		<u> </u>	• •• •	
Describe field & analysis notes, artifacts,	photos. For each, give typ	pe* (e.g., notes), curating	g organization *	, accession #s, and short description.
Manuscripts or Publications on the site	(Lice continuation choot ai)	(a EMSE# if ralayant) CP/	S Wators Edge	e, Manatee County, Florida
manuscripts of Fublications of the site	(Ose continuation sheet, giv	ve Fivior# il relevant)		
Recorder(s): Name/Addr./Phone/Email	ACI/PO Box 5103. Sarasota	a, FL 34277-5103/941-379	-6206/941-37962	216/ACIFlorida@comcast.net
Affiliation* or FAS Chapter	,			
		erred descriptions not li	sted above (det	a are "coded fields" at the Site File).
SITE PLAN & USGS REQUIRED At 1"=300' (1:360	of larger scale, snow: site bo	unuaries, scale north arrow, (		on unites, lanumarks, mappers, date.



ARCHAEOLOGICAL SITE FORM

Site #8 MA1344

USGS MAP Township 34 South, Range 19 East Parrish, Fla. 1973, PR 1987 and Rye Fla. 1972, PI 1979





West of Rye Road

East of Rye Road

Florida	1
Master	ARREN
Site File	
File 🕑	

# HISTORICAL STRUCTURE FORM Electronic Version 1.1.0

Site #8	MA01216
Recorder #	490310158
Field Date	4/25/2008
Form Date	5/1/2008
FormNo	200804
FormNo	= Field Date (YYYYMM)

First Site Form Recorded for this Site? NO

Site Name (address If none) Whidden, Stev	ven E.		Multiple Listing (DHR only)	
Survey or Project Name Manatee Co. Hist				
National Register Category Building(s)				
	LOCATION .	IDENTIFICATION		
	LUCATION	IVER HEINATION		
Address		······	·	
Street No. Direction Street Na	ame	Street Type	Direction Suffix	
5432 Ft. H	Hamer	Road		
	· · · · · · · · · · · · · · · · · · ·			
Cross Streets (nearest/ between) between Barrish, FL 3 City / Town (within 3 miles) Parrish, FL 3 County Manatee Subdivision Name Ownership	34219 Tax Parcel #(s) 490310	in Current City Li	mits? Lot	
Name of Public Tract (e.g., park) Route to (especially if no street address) Sout Course Rd.		tween Britt Rd. & 50	th Ct. E., North of Golf	
	M	APPING		
USGS 7.5' Map Name	Pub	lication Date >>	ARRISH; 1987	
Township: Range: Section Irregular Section Name: Landgrant		>	> 335 /198 /32/Wagus / Unknown	
UTM: Zone <u>17</u> Easting <u>359260</u> Nor Plat or Other Map (map's name, location)	orthing 3049624			
UTM: Zone 17 Easting 359260 Nor	-	CRIPTION		
UTM: Zone <u>17</u> Easting <u>359260</u> Nor Plat or Other Map (map's name, location)	DES			
UTM: Zone 17 Easting 359260 Nor	DES Other Style			
UTM: Zone <u>17</u> Easting <u>359260</u> Nor Plat or Other Map (map's name, location) Style Frame Vernacular Exterior Plan <u>Rectangular</u> Number of Stories <u>1</u>	DES Other Style Other Exterior P	an		
UTM: Zone <u>17</u> Easting <u>359260</u> Nor Plat or Other Map (map's name, location) Style Frame Vernacular Exterior Plan Rectangular Number of Stories <u>1</u> Structural System(s)	DES Other Style Other Exterior P			
UTM: Zone <u>17</u> Easting <u>359260</u> Nor Plat or Other Map (map's name, location) Style Frame Vernacular Exterior Plan <u>Rectangular</u> Number of Stories <u>1</u> Structural System(s) Other Structural System(s)	DES Other Style Other Exterior P >> Nood frame	an		
UTM: Zone <u>17</u> Easting <u>359260</u> Nor Plat or Other Map (map's name, location) Style Frame Vernacular Exterior Plan Rectangular Number of Stories <u>1</u> Structural System(s) Other Structural System(s) Foundation Type(s)	DES Other Style Other Exterior P >> Mood frame >> Continutous	an		
UTM: Zone <u>17</u> Easting <u>359260</u> Nor Plat or Other Map (map's name, location) Style Frame Vernacular Exterior Plan Rectangular Number of Stories <u>1</u> Structural System(s) Other Structural System(s) Foundation Type(s) Other Foundation Types	DES Other Style Other Exterior P >> Wood frame >> Continuous	an		
UTM: Zone <u>17</u> Easting <u>359260</u> Nor Plat or Other Map (map's name, location) Style Frame Vernacular Exterior Plan <u>Rectangular</u> Number of Stories <u>1</u> Structural System(s) Other Structural System(s) Foundation Type(s) Other Foundation Types Foundation Material(s)	DES Other Style Other Exterior P >> Mood frame >> Continuous >> Unspecifie	an		
UTM: Zone <u>17</u> Easting <u>359260</u> Nor Plat or Other Map (map's name, location) Style Frame Vernacular Exterior Plan <u>Rectangular</u> Number of Stories <u>1</u> Structural System(s) Other Structural System(s) Foundation Type(s) Other Foundation Types Foundation Material(s) Other Foundation Material(s)	DES Other Style Other Exterior P >> Mood frame >> Continuous >> Unspecifie	an		
UTM: Zone <u>17</u> Easting <u>359260</u> Nor Plat or Other Map (map's name, location) Style Frame Vernacular Exterior Plan Rectangular Number of Stories <u>1</u> Structural System(s) Other Structural System(s) Foundation Type(s) Other Foundation Types Foundation Material(s) Other Foundation Material(s) Exterior Fabric(s)	DES Other Style Other Exterior P >> Mood frame >> Continuous >> Unspecifie	an		
UTM: Zone <u>17</u> Easting <u>359260</u> Nor Plat or Other Map (map's name, location) Style Frame Vernacular Exterior Plan Rectangular Number of Stories <u>1</u> Structural System(s) Other Structural System(s) Other Structural System(s) Foundation Type(s) Other Foundation Types Foundation Material(s) Other Foundation Material(s) Exterior Fabric(s) Other Exterior Fabric(s)	DES Other Style Other Exterior P >> Nood frame >> Continuous >> Unspecifie >> Viny1	an		
UTM: Zone <u>17</u> Easting <u>359260</u> Nor Plat or Other Map (map's name, location) Style <u>Frame Vernacular</u> Exterior Plan <u>Rectangular</u> Number of Stories <u>1</u> Structural System(s) Other Structural System(s) Foundation Type(s) Other Foundation Types Foundation Material(s) Other Foundation Material(s) Exterior Fabric(s) Other Exterior Fabric(s) Roof Type(s)	DES Other Style Other Exterior P >> Nood frame >> Continuous >> Unspecifie >> Viny1	an		
UTM: Zone <u>17</u> Easting <u>359260</u> Nor Plat or Other Map (map's name, location) Style Frame Vernacular Exterior Plan <u>Rectangular</u> Number of Stories <u>1</u> Structural System(s) Other Structural System(s) Foundation Type(s) Other Foundation Types Foundation Material(s) Other Foundation Material(s) Exterior Fabric(s) Other Exterior Fabric(s) Roof Type(s) <u>Shed</u>	DES Other Style Other Exterior P  >> Mood frame >> Continutous >> Unspecific >> Viny1 >> Hip	an		
UTM: Zone <u>17</u> Easting <u>359260</u> Nor Plat or Other Map (map's name, location) Style Frame Vernacular Exterior Plan Rectangular Number of Stories <u>1</u> Structural System(s) Other Structural System(s) Foundation Type(s) Other Foundation Types Foundation Material(s) Other Foundation Material(s) Exterior Fabric(s) Other Exterior Fabric(s) Roof Type(s)	DES Other Style Other Exterior P  >> Mood frame >> Continutous >> Unspecific >> Viny1 >> Hip	an		
UTM: Zone <u>17</u> Easting <u>359260</u> Nor Plat or Other Map (map's name, location) Style Frame Vernacular Exterior Plan <u>Rectangular</u> Number of Stories <u>1</u> Structural System(s) Other Structural System(s) Foundation Type(s) Other Foundation Types Foundation Material(s) Other Foundation Material(s) Exterior Fabric(s) Other Exterior Fabric(s) Roof Type(s) Other Roof Type(s) <u>Shed</u> Roof Material(s) Cother Roof Material(s)	DES Other Style Other Exterior P  >> Mood frame >> Continutous >> Unspecific >> Viny1 >> Hip	an		
UTM: Zone <u>17</u> Easting <u>359260</u> Nor Plat or Other Map (map's name, location) Style Frame Vernacular Exterior Plan Rectangular Number of Stories <u>1</u> Structural System(s) Other Structural System(s) Foundation Type(s) Other Foundation Types Foundation Material(s) Other Foundation Material(s) Exterior Fabric(s) Other Exterior Fabric(s) Roof Type(s) Other Roof Type(s) <u>Shed</u> Roof Material(s) Cother Roof Material(s) Roof Secondary Structure(s) (dormers etc) Other Roof Secondary Structure(s)	DES Other Style Other Style Other Exterior P  >> Wood frame >> Continutous >> Unspecifie >> Viny1 >> Hip >> Asphalt Si	an		
UTM: Zone 17       Easting 359260       Nor         Plat or Other Map (map's name, location)       Style Frame Vernacular       Style Frame Vernacular         Exterior Plan Rectangular       Number of Stories 1       Structural System(s)         Structural System(s)       Other Structural System(s)       Structural System(s)         Foundation Type(s)	DES Other Style Other Style Other Exterior P  >> Wood frame >> Continutous >> Unspecifie >> Viny1 >> Hip >> Asphalt Si	an		
UTM: Zone <u>17</u> Easting <u>359260</u> Nor Plat or Other Map (map's name, location) Style Frame Vernacular Exterior Plan Rectangular Number of Stories <u>1</u> Structural System(s) Other Structural System(s) Foundation Type(s) Other Foundation Types Foundation Material(s) Other Foundation Material(s) Exterior Fabric(s) Other Exterior Fabric(s) Roof Type(s) Other Roof Type(s) <u>Shed</u> Roof Material(s) Other Roof Material(s) Roof Secondary Structure(s) (dormers etc) Other Roof Secondary Structure(s)	DES Other Style Other Style Other Exterior P  >> Wood frame >> Continutous >> Unspecifie >> Viny1 >> Hip >> Asphalt Si	an		

## HISTORICAL STRUCTURE FORM

	-Metal rectangular 6/6
lain Entrance Description	(stylistic details) 9 pane glazed top, 2 panel bottom wood door in screened porch.
orches: #open	#closed 1 #incised Location(s)
orch Roof Types(s) She	
xterior Ornament None	
nterior Plan	Other Interior Plan
ondition <u>Good</u>	
tructure Surroundings	
Commercial:	Residential: MOSTLy this category
Institutional:	Undeveloped: SOME of this category
Incillary Features (Number	/type of outbuildings, major landscape features) Small storage unitbeside carport at back of house.
rehanological Pemaine //	describe): None evident
	are present, was an Archaeological Site Form completed?
arrative Description (optl	onal) Modifications to this residence include the addition of a wood ramp,
eplacing the por	ch and replacing the windows. Vinyl siding has been added to the exterior walls.
	μιστάρν
	HISTORY
Architect (last name first):	Unknown Builder (last name first): Unknown
Architect (last name first):	Unknown Builder (last name first): Unknown
Architect (last name first): Changes in Locations or C Type of Change	Unknown       Builder (last name first): Unknown         Conditions
Architect (last name first): Changes in Locations or C Type of Change	Unknown Builder (last name first): Unknown
Architect (last name first): Changes in Locations or C Type of Change >> Altered-not t	Unknown       Builder (last name first): Unknown         Conditions
Architect (last name first): Changes in Locations or C Type of Change >> Altered-not t Structure Use History	Unknown       Builder (last name first): Unknown         Conditions
Architect (last name first): Changes in Locations or C Type of Change >> Altered-not t Structure Use History	Unknown       Builder (last name first): Unknown         Conditions
>> Altered-hot t	Unknown       Builder (last name first): Unknown         Conditions       Year of Change         Year of Change       Date Change Noted       Description of Changes         o standards;;;Vinyl Siding add., windows, Porch add.       Year Use Started         Year Use Started       Year Use Ended       >> Homeprivate;;
Architect (last name first): Changes in Locations or C Type of Change >> Altered-not t Structure Use History Use Other Structure Use	Unknown       Builder (last name first): Unknown         Conditions       Year of Change         Year of Change       Date Change Noted       Description of Changes         o standards;;;Vinyl Siding add., windows, Porch add.       Year Use Started         Year Use Started       Year Use Ended       >> Homeprivate;;
Architect (last name first): Changes in Locations or C Type of Change >> Altered-not t Structure Use History Use Other Structure Use	Unknown       Builder (last name first): Unknown         Conditions
Architect (last name first): Changes in Locations or C Type of Change >> Altered-not t Structure Use History Use Other Structure Use	Unknown       Builder (last name first): Unknown         Conditions       Year of Change         Year of Change       Date Change Noted       Description of Changes         o standards;;;;Vinyl Siding add., windows, Porch add.
Architect (last name first): Changes in Locations or C Type of Change >> Altered-hot t Structure Use History Use Other Structure Use Ownership History (espec Research Methods	Unknown       Builder (last name first): Unknown         Conditions       Year of Change         Year of Change       Date Change Noted       Description of Changes         o standards;;;;Vinyl \$iding add., windows, Porch add.       Porch add.         Year Use Started       Year Use Ended       >> Momeprivate;;         Pass
Architect (last name first): Changes in Locations or C Type of Change >> Altered-hot t Structure Use History Use Other Structure Use Ownership History (espec Research Methods	Unknown       Builder (last name first): Unknown         Conditions       Year of Change         Year of Change       Date Change Noted       Description of Changes         o standards;;;;Vinyl \$iding add., windows, Porch add.       Porch add.         Year Use Started       Year Use Ended       >> Momeprivate;;         Pass
Architect (last name first): Changes in Locations or C Type of Change >> Altered-not t Structure Use History Use Other Structure Use Dwnership History (espec Research Methods Other research methods	Unknown       Builder (last name first): Unknown         Conditions       Year of Change Date Change Noted Description of Changes         • standards;;;Vinyl Siding add., windows, Porch add.         • year Use Started Year Use Ended Year Use Ended Home private;;         Year Use Started Year Use Ended Nume         RESEARCH METHODS         Windshield         Tax records         SURVEYOR'S EVALUATION OF SITE
Architect (last name first): Changes in Locations or C Type of Change >> Altered-not t Structure Use History Use Other Structure Use Ownership History (espec Research Methods Other research methods Other research methods Potentially Eligible for a Lo dividually Eligible for National Structure Structure Contentially Eligible for National Structure Contential Structure Con	Unknown       Builder (last name first): Unknown         Conditions       Year of Change Date Change Noted Description of Changes         o standards;;;Vinyl Siding add., windows, Porch add.
Architect (last name first): Changes in Locations or C Type of Change >> Altered-hot t Structure Use History Use Other Structure Use Other Structure Use Commership History (espec Research Methods Other research methods Other research methods Potentially Eligible for A Lo dividually Eligible for National Contributor to Niles	Unknown       Builder (last name first): Unknown         Conditions       Year of Change Date Change Noted Description of Changes         o standards;;;Vinyl Siding add., windows, Porch add.
Architect (last name first): Changes in Locations or C Type of Change >> Altered-not t Structure Use History Use Other Structure Use Ownership History (espec	Unknown       Builder (last name first): Unknown         Conditions       Year of Change       Date Change Noted       Description of Changes         co standards;;;Vinv1 Siding add., windows, Porch add.

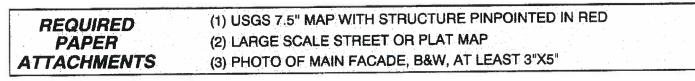
1000


## HISTORICAL STRUCTURE FORM

8MA01216

Document type:	Maintaining Organization:			
File or Accession #: Descriptive Information:				
>				
	RECORDER INFORMATION			
corder Name (Last, First) Parks, John	Т.			
	T. in Luther King Jr. St. N. St. Petersburg, FL 33704 727-821-2986			
corder Address / Phone 1609 Dr. Marti				
corder Address / Phone 1609 Dr. Marti	in Luther King Jr. St. N. St. Petersburg, FL 33704 727-821-2986 Other Affillation Renker Eich Parks Architects, Inc.			
corder Address / Phone 1609 Dr. Marti	in Luther King Jr. St. N. St. Petersburg, FL 33704 727-821-2986 Other Affillation Renker Eich Parks Architects, Inc.			
ecorder Address / Phone 1609 Dr. Marti ecorder Affillation a Text-Only Supplement File Attached (Survey	in Luther King Jr. St. N. St. Petersburg, FL 33704 727-821-2986 Other Affillation Renker Eich Parks Architects, Inc.			

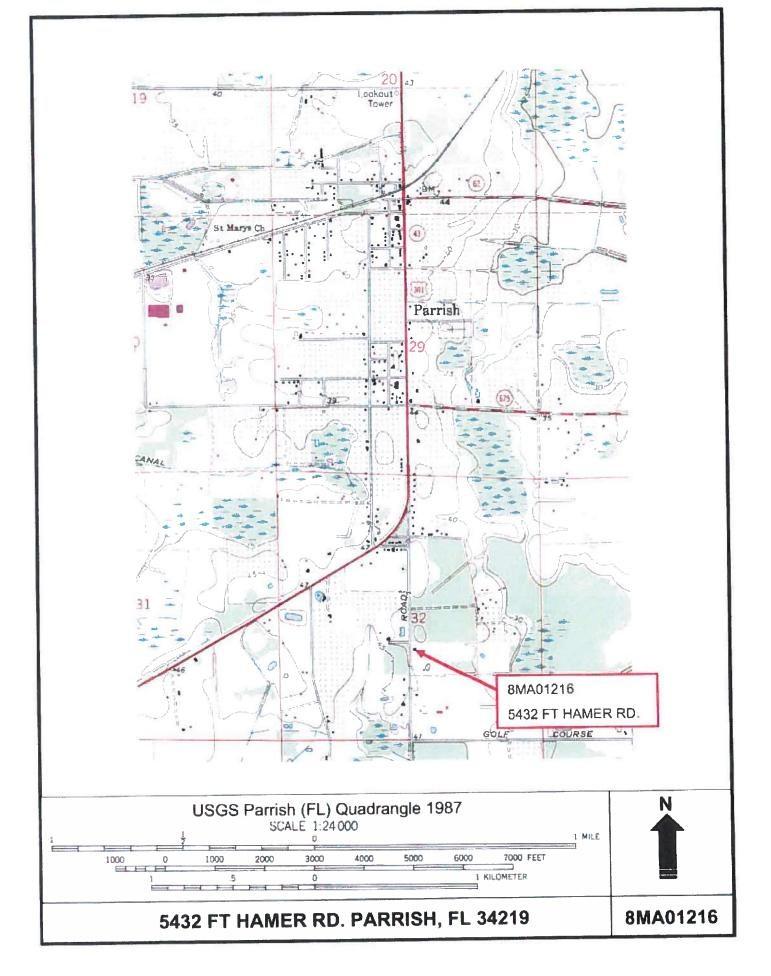
Form Quality Ranking:		2.0.1
Form Status Code:	CAT	
		1.4
Supplement Information Status:	IO SUPPLIEMENT	
	IO SUPPLIEMENT FILE Computer Entry Data: 2/7/2008	1.1
Form Comments:		





MAIN FACADE





Florida			Site #8 MJ	A01217
Master	HISTORICAL ST	<b>FRUCTURE FORM</b>		
Site		ic Version 1.1.0	Field Date 4	
III File 🕑 🥣			Form Date 5	
			FormNo 2	
First Site Form Recorded for this Site?	10			ield Date (YYYYN
	GENERAL	INFORMATION		
Site Name (address if none) Kirk, Lon	ny M.	Muitip	le Listing (DHR only)	
Other Names	>	»		
Survey or Project Name Manatee Co.	<b>Historical Structures</b>	Survey Phase I	Survey#	
National Register Category Building (	s)			
	LOCATION &	IDENTIFICATION		
Address			<u></u>	
Street No. Direction Str	eet Name	Street Type	Direction Suffix	
<u>5909</u>	t. Hamer	Road		
Cross Streets (nearest/ between) betwee	n 60th St. E. & 56th St.	Ε.		
City / Town (within 3 miles) Parrish,		In Current City Limits?		
County Manatee	Tax Parcel #(s) 483420			
Subdivision Name N/A		BlockLot		
Ownership Private Individual				
Name of Public Tract (e.g., park)				-
Route to (especially if no street address)	West side of Ft. Hamer	Rd. between 60th St. E	. & 56th St. E.	
Irregular Section Name: Landgrant				
UTM: Zone 17 Easting 359266	Northing 3050147			
Plat or Other Map (map's name, location)				
	DES	CRIPTION		解析が異
Style Frame Vernacular	Other Style			
Exterior Plan Irregular	Other Exterior Pla			
Number of Stories 1				
Structural System(s)	>> Wood frame			
Other Structural System(s)				
Foundation Type(s)	>> Continuous			
Other Foundation Types	and the second			
Foundation Material(s)	11 Stone with the state of the	crete Pooting		
Other Foundation Materiai(s) Concrete	Masonry Units			
Exterior Fabric(s)	ETCOTT PARTY AND			
Other Exterior Fabric(s)	biletieses and a bileties	and a second		
Roof Type(s)	>> Gable-step	ped		
Other Roof Type(s)				
Roof Material(s)		ingles		
Other Roof Material(s)				
Roof Secondary Structure(s) (dormers etc Other Roof Secondary Structure(s)	)	>Not applicable		
Number of Chimneys 0				
Chimney Material				

Chimney Location(s)

# HISTORICAL STRUCTURE FORM

muow Descriptions 383-	Metal rectangular 2/2
lain Entrance Description (s	stylistic details) Modern, Glazed Lunette over 4 vert. panel at raised wd. deck
	losed #inclsed Location(s) At front door (East)
nterior Plan	Other Interior Plan
Condition Fair	
tructure Surroundings	
Commercial:	Residential: MOSTLy this category
Institutional:	Undeveloped: SOME of this category
Ancillary Features (Number I	type of outbuildings, major landscape features) None
a 1916 a 191	
	scribe): None evident
farchaeological remains ar	e present, was an Archaeological Site Form completed?
	nal) Modifications to this residence include the replacement of both windows and has also been added at the front door.
IOOTS. A WOOD DECK	has also been added at the front door.
1000	HISTORY
Construction year 1951 Architect (last name first):	
the second	Unknown Builder (last name first): Unknown
Architect (last name first):	Unknown Builder (last name first): Unknown
Architect (last name first): Changes in Locations or Co Type of Change	Unknown Builder (last name first): Unknown nditions
Architect (last name first): Changes in Locations or Co Type of Change	Unknown Builder (last name first): Unknown nditions Year of Change Date Change Noted Description of Changes
Architect (last name first): Changes in Locations or Co Type of Change >> Altered-not to Structure Use History	Unknown Builder (last name first): Unknown nditions Year of Change Date Change Noted Description of Changes standards;;;Windows recently replaced
Architect (last name first): Changes in Locations or Co Type of Change >> Altered-not to Structure Use History Use	Unknown       Builder (last name first): Unknown         nditions
Architect (last name first): Changes in Locations or Co Type of Change >> Altered-not to Structure Use History	Unknown       Builder (last name first): Unknown         nditions
Architect (last name first): Changes in Locations or Co Type of Change >> Altered-not to Structure Use History Use Other Structure Uses	Unknown       Builder (last name first): Unknown         nditions
Architect (last name first): Changes in Locations or Co Type of Change >> Altered-not to Structure Use History Use Other Structure Uses	Unknown       Builder (last name first): Unknown         nditions
Architect (last name first): Changes in Locations or Co Type of Change >> Altered-not to Structure Use History Use Other Structure Uses	Unknown       Builder (last name first): Unknown         nditions
Architect (last name first): Changes in Locations or Co Type of Change >> Altered-not to Structure Use History Use Other Structure Uses Ownership History (especia	Unknown       Builder (last name first): Unknown         nditions       Year of Change         Year of Change       Date Change Noted       Description of Changes         standards;;;Nindows       recently replaced         Year Use Started       Year Use Ended       >>         Ily original owner, dates, profession, etc.)       Unknown         RESEARCH METHODS       >>         Windshield
Architect (last name first): Changes in Locations or Co Type of Change >> Altered-not to Structure Use History Use Other Structure Uses Ownership History (especia Research Methods	Unknown       Builder (last name first): Unknown         nditions
Architect (last name first): Changes in Locations or Co Type of Change >> Altered-not to Structure Use History Use Other Structure Uses Ownership History (especia Research Methods	Unknown       Builder (last name first): Unknown         nditions       Year of Change Date Change Noted Description of Changes         standards;;;Windows recently replaced       Standards;;;Windows recently replaced         Year Use Started       Year Use Ended       >> Homoprivate;;         Ity original owner, dates, profession, etc.)       Unknown
Architect (last name first): Changes in Locations or Co Type of Change >> Altered-not to Structure Use History Use Other Structure Uses Ownership History (especia Research Methods Other research methods Potentially Eligible for a Loc Idividually Eligible for Natio	Unknown       Builder (last name first): Unknown         nditions       Year of Change Date Change Noted Description of Changes         standards;;;Windows recently replaced       Standards;;;Windows recently replaced         Year Use Started       Year Use Ended         Year Use Started       Year Use Ended         Windshistd       RESEARCH METHODS         Windshistd       Aax records         SURVEYOR'S EVALUATION OF SITE         cal Register?       No         No       Name of Local Register if Eligible Parrish Historic District

## HISTORICAL STRUCTURE FORM

8MA01217

DOCUMENTATION (Photos, Plans, etc.)

Photographic Negatives or Other Collections Not Filed with FMSF. Including Field Notes, Plans, other Important Documents,

Document type:

MaIntaining Organization:

File or Accession #:

**Descriptive Information:** 

>>

#### RECORDER INFORMATION

Recorder Name (Last, First) Parks, John T.

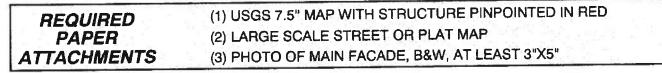
Recorder Address / Phone 1601 Dr. Martin Luther King Jr. St. N. St. Petersburg, FL 33703 727-821-2986

Recorder Affiliation Other Affiliation Renker Eich Parks Architects, Inc.

is a Text-Only Supplement File Attached (Surveyor Only)?

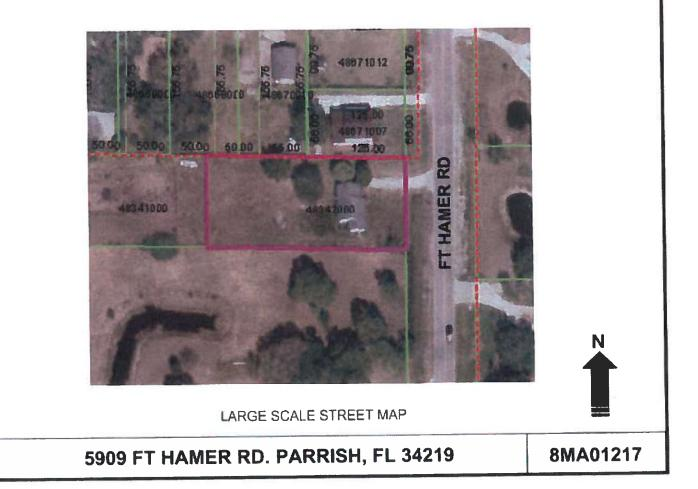
## 

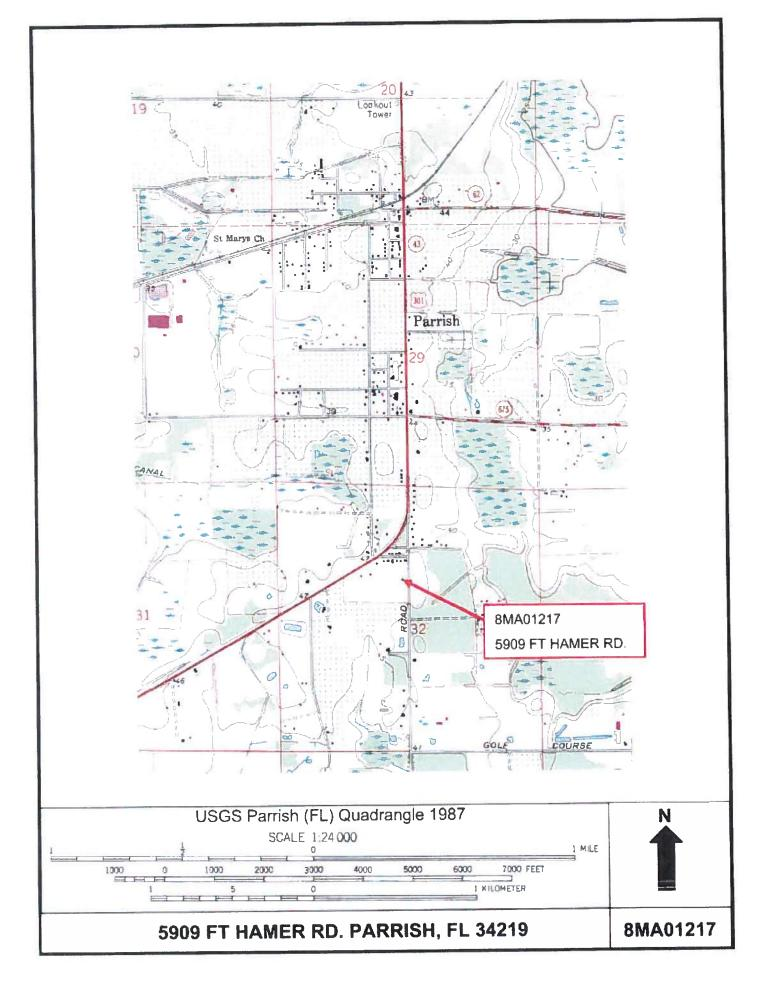
			SHPO's Evaluation of Resource
Cultural Resource Type: Electronic Form Used:			Date
Form Type Code: Form Quality Ranking: Form Status Code:	NEW		
Supplement information Status: Supplement File Status: Form Comments:	NG SUPPLEMENT No supplement file -	FailsF Staffer: Computer Entry Date:	5/1/2008





MAIN FACADE







ARCHAEOLOGICAL CONSULTANTS INC.

ARCHAEOLOGICAL SURVEYS AND **EXCAVATIONS** 

HISTORIC BUILDING SURVEYS AND **EVALUATIONS** 

ARCHIVAL RESEARCH

CULTURAL RESOURCE ASSESSMENTS

NATIONAL REGISTER NOMINATIONS

> INTERPRETIVE DISPLAYS

PRESERVATION PLANNING

Florida's First Choice in Cultural Resource Management May 25, 2011

Mr. Vincent Birdsong Florida Master Site File **Division of Historic Resources** R.A. Gray Building 500 South Bronough Street Tallahassee, FL 32399-0250

Historic Resource Status RE:

Dear Mr. Birdsong:

This letter is to inform you that background research and a recent field reconnaissance survey, conducted in May 2011, has discovered that the following propertyu:

5925 Fort Hamer Road 8MA1218

is no longer extant at its recorded location since it was last recorded.

Sincerely,

Marielle Lumang Architectural Historian

A MEMBER OF

American Cultural **Resource Association** 

> 8110 BLAIKIE COURT, SUITE A, SARASOTA, FLORIDA 34240, (941) 379-6206, FAX (941) 379-6216 • TAMPA BAY AREA OFFICE: (727) 588-0056 • TALLAHASSEE AREA OFFICE: (850) 926-9285 • ST. AUGUSTINE AREA OFFICE: (904) 829-9100 C-99



Chimney Location(s) Exterior West wall

### HISTORICAL STRUCTURE FORM

Electronic Version 1.1.0

Site #8 MA01220 Recorder # 486910003 Field Date 6/6/2008 Form Date 6/14/2008 FormNo 200806

First Site Form Recorded for this Site? NO			FormNo = Fie	Hd Date (YYYYMN
	GENERAL INFORM	ATION		
Site Name (address if none) HSBC Bank USA		Mut	tiple Listing (DHR only)	
Other Names				
Survey or Project Name Manatee Co. Historical	Structures Survey	Phase 1	Survey#	
National Register Category Building(s)				
	CATION & IDENTI	FICATION		61211
Address				
Street No. Direction Street Name	· · · · · · · · · · · · · · · · · · ·	Street Type	Direction Suffix	
Street No. Direction Sureet Name		•••		
12116 60th		Street	East	
Cross Streets (nearest/between) Between Ft. Hamer	Rd. & US 301			
City / Town (within 3 miles) Parrish, FL 34219		In Current City Limits	?	
	el #(s) 486910003	-		
Subdivision Name English Villa PB4/103		Lot	20	
Ownership Unknown				
Name of Public Tract (e.g., park)				
Route to (especially if no street address) Between Ft.	Hamer Rd. & US 30	01 on North		
		the second s		
			a there is a first of the second s	270.00.01
USGS 7.5' Map Name			188,1987	
Township: Range: Section:	1/4 section:	>>	38 ;198 ;32 ;NH	
Irregular Section Name:				
Landgrant		41		
UTM: Zone 17 Easting 359220 Northing 305	0030			
	ook 4, Page 103			
	DESCRIPTI	ON		
Style Frame Vernacular Other Sty	le			
Number of Stories 1				
	Nogd frame			
Other Structural System(s)				
Foundation Type(s) >>	Continuous			
Other Foundation Types				
Foundation Material(s) >>	Congrete Block			
Other Foundation Material(s) concrete masonry				
Exterior Fabric(s) >>	Asbestos			
Other Exterior Fabric(s) V groove plywood		ennenniten. e ne-treptelitete		
Roof Type(s) >>	Gable			
Other Roof Type(s) Shed				
Roof Material(s) >>	Composition shine	les		
Other Roof Material(s) Asphalt shingles				
Roof Secondary Structure(s) (dormers etc)	L	other		
Other Roof Secondary Structure(s) Metal turbin	vent			
Number of Chimneys 1				
Chimney Material Brick				
Other Chimney Material(s)				

Indow Departmentions 516	Single hung aluminum, 1/1 Single hung aluminum
Andow Descriptions 676	Single hung aluminum, 1/1 Single hung aluminum
lain Entrance Description (	stylistic details) Single door at concrete steps
Porches: #open <u>1</u> # Porch Roof Types(s) Gab	closed #incised Location(s) South
xterior Ornament Louve	
terior Plan Unknown	Other Interior Plan
ondition <u>Good</u>	
tructure Surroundings	
Commercial:	Residential: MOSTLy this category
Institutional:	Undeveloped: SOME of this category
ncillary Features (Number / ouse .	type of outbuildings, major landscape features) c. 1970 shed roofed carport enclosed, East of main
rchaeological Remains (de	neeribal: None
archaeological remains a	re present, was an Archaeological Site Form completed?
arrative Description (optio	mal) The front porch of this residence has been rebuilt and the carport has been
nfilled. Windows	have been replaced and vinyl siding has been added to the exterior walls.
the second se	
rchitect (last name first):	onditions
Architect (last name first):	
Architect (last name first): Changes in Locations or Co Type of Change	onditions
Architect (last name first): Changes in Locations or Co Type of Change >> Altered_not_to:	onditions Year of Change Date Change Noted Description of Changes
Architect (last name first): Changes in Locations or Co Type of Change >> Altered_not_to:	Year of Change Date Change Noted Description of Changes
Architect (last name first): Changes in Locations or Co Type of Change >> Altered-not to Structure Use History Use	Year of Change       Date Change Noted       Description of Changes         standards;1970c;;carport_siclosed;windows_replaced;viny1         Year Use Started       Year Use Ended       >> Homeprivate;;
Architect (last name first): Changes in Locations or Co Type of Change >> Altared-not to Structure Use History	Year of Change       Date Change Noted       Description of Changes         standards;1970c;;carport_siclosed;windows_replaced;viny1         Year Use Started       Year Use Ended       >> Homeprivate;;
Architect (last name first): Changes in Locations or Co Type of Change >> Altered-not to: Structure Use History Use Other Structure Use Dymership History (especie)	Year of Change       Date Change Noted       Description of Changes         standards;1970c;;carport_enclosed;windows_replaced;viny1
rchitect (last name first): hanges in Locations or Co Type of Change >> Altered-not to: tructure Use History Use Other Structure Use	Year of Change       Date Change Noted       Description of Changes         standards;1970c;;carport_enclosed;windows_replaced;viny1
Architect (last name first): changes in Locations or Co Type of Change > Altered_not to Structure Use History Use Other Structure Uses Dwnership History (especi- Perry 2000; Christoph	Year of Change       Date Change Noted       Description of Changes         standards;1970c;;carport_enclosed;windows_replaced;viny1
Architect (last name first): Changes in Locations or Co Type of Change >> Altered-not to: Structure Use History Use Other Structure Uses Downership History (especial Perry 2000; Christoph Research Methods	Year of Change       Date Change Noted       Description of Changes         standards;1970c;;carport_saclosed;windows_replaced;viny1
Architect (last name first): Changes in Locations or Co Type of Change >> Altered-not to: Structure Use History Use Other Structure Uses Downership History (especie Perry 2000; Christoph Research Methods	Year of Change       Date Change Noted       Description of Changes         standards;1970c;;caxport enclosed,windows replaced,viny1         Year Use Started       Year Use Ended         S
Architect (last name first): Anges in Locations or Co Type of Change >> Altered-not to Structure Use History Use Other Structure Uses Other Structure Uses Commership History (especie Perry 2000; Christoph Research Methods Other research methods Potentially Eligible for a Lo dividually Eligible for National Structure Commership History (especie) Commership History (especie) Comm	Year of Change       Date Change Noted       Description of Changes         standards;1970c;;csrport_ssclosed;windows_replaced;viny1
Architect (last name first): Changes in Locations or Co Type of Change >> Altered-not to: Structure Use History Use Other Structure Uses Other Structure Uses Other Structure Uses Downership History (especia Perry 2000; Christoph Research Methods Other research methods Other research methods Other research methods	Year of Change       Date Change Noted       Description of Changes         standards;1970c;;carport_enclosed,windows_replaced;viny1
>> Altered_not_to_ Structure Use History Use Other Structure Uses Ownership History (especial Perry 2000; Christoph Research Methods Other research methods Other research methods Other research methods Other research methods	Year of Change       Date Change Noted       Description of Changes         standarde;1970c;rcarport_siclosed,windows_replaced,viny1

----

8MA01220

DOCUMENTATION (Photos, Plans, etc.)

Photographic Negatives or Other Collections Not Filed with FMSF. Including Field Notes: Plans, other Important Documents

Document type:

Maintaining Organization:

File or Accession #:

Descriptive Information:

»

#### **RECORDER INFORMATION**

 Recorder Name (Last, First)
 Parks, John T.

 Recorder Address / Phone
 1609 Dr. Martin Luther King Jr. St. N. St. Petersburg, FL 33703 (727)821-2986

 Recorder Affiliation
 Other Affiliation

 Recorder Affiliation
 Other Affiliation

Is a Text-Only Supplement File Attached (Surveyor Only)?


.

	SHPO's Evaluation of Resource
Cultural Resource Type: 55 Electronic Form Used: <u>\$110</u>	Date
Form Type Code: NGRM Form Guality Renking: NEW Form Status Code: <u>BCAT</u>	
Supplement Information Status: NO SUPPLIEMENT Supplement File Status: NO SUPPLIEMENT FILE	FMSF Staffer: Computer Entry Date: 2/7/2008
Form Comments:	

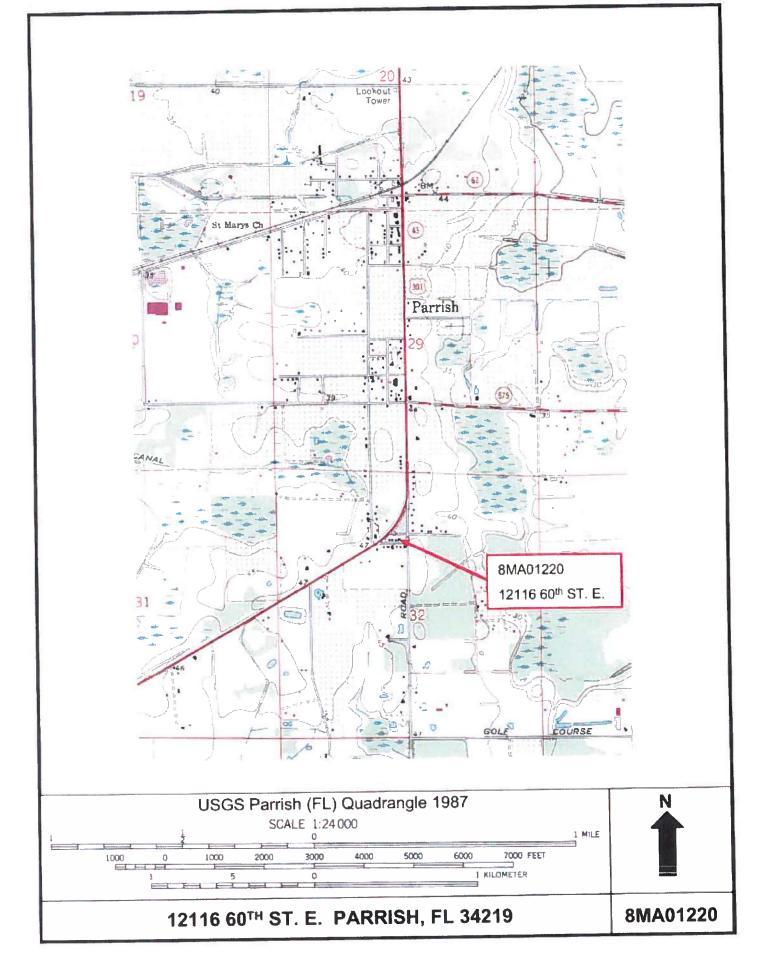
	(1) USGS 7.5" MAP WITH STRUCTURE PINPOINTED IN RED
PAPER	(2) LARGE SCALE STREET OR PLAT MAP
ATTACHMENTS	(3) PHOTO OF MAIN FACADE, B&W, AT LEAST 3"X5"



C-103







Florida Master Site File	FORICAL STRU Electronic Vera		Μ	Site #8         MA01222           Recorder #         478900004           Field Date         4/25/2008           Form Date         5/1/2008           FormNo         200804
First Site Form Recorded for this Site? NO				FormNo = Field Date (YYYYMM)
	GENERAL INFO	ORMATION		
Site Name (address If none) Williams, Joey	Lynn		tiple Listing (DHF	
Other Names				
Survey or Project Name Manatee Co. Histo National Register Category Building(s)	rical Structures Surv	vey Phase I		Survey#
	LOCATION & IDE	NTIFICATION		
Address				
Street No. Direction Street Name	ê	Street Type	Direction \$	Suffix
		Road		
6104 Ft. Ha				
Cross Streets (nearest/ between) Nearest Dor			_	
City / Town (within 3 miles) Parrish, FL 342	219	In Current City Limits	?	
County Manatee T Subdivision Name N/A		ock Lot		
Dwnership				
Name of Public Tract (e.g., park)				
Route to (especially if no street address) North	of Doris Rd. on Ft.	Hamer on East side	•	
rregular Section Name:	1/4 section:			
Plat or Other Map (map's name, location)	DESCRI	PTION		
Style Frame Vernacular (	Other Style			
Exterior Plan Rectangular				
	Other Exterior Plan			
NUMBER OF STORIES				
Structural System(s)	>> Wood frame			
Structural System(s) Other Structural System(s)	>> Wood frame			
Structural System(s) Other Structural System(s) Foundation Type(s)	>> Wood frame			
Structural System(s) Other Structural System(s) Foundation Type(s) Other Foundation Types Continuous	>> Wood frame >> Piers			
Structural System(s) Other Structural System(s) Foundation Type(s) Other Foundation Types Continuous Foundation Material(s)	>> Wood frame >> Piers >> Poured Concret			
Structural System(s) Other Structural System(s) Foundation Type(s) Other Foundation Types Continuous Foundation Material(s) Other Foundation Material(s) Concrete Block	>> Wood frame >> Plers >> Poured Concret	Rooting		
Structural System(s) Other Structural System(s) Foundation Type(s) Other Foundation Types Continuous Foundation Material(s) Other Foundation Material(s) Concrete Block	<pre>&gt;&gt; Wood frame &gt;&gt; Plers &gt;&gt; Poured Concret </pre>	Rooting		
Other Structural System(s) Foundation Type(s) Other Foundation Types Continuous Foundation Material(s) Other Foundation Material(s) Concrete Block Exterior Fabric(s) Other Exterior Fabric(s) Roof Type(s)	<pre>&gt;&gt; Wood frame &gt;&gt; Piers &gt;&gt; Poured Concret &gt;&gt; Viny1 &gt;&gt; Gable</pre>	te Pooting		
Structural System(s) Other Structural System(s) Foundation Type(s) Other Foundation Types Continuous Foundation Material(s) Other Foundation Material(s) Concrete Block Exterior Fabric(s) Other Exterior Fabric(s) Roof Type(s) Other Roof Type(s)	<pre>&gt;&gt; Wood frame &gt;&gt; Flars &gt;&gt; Poured Concret &lt; &gt;&gt; Viny1 &gt;&gt; Gable &gt;&gt; Gable</pre>	re Pooting		
Structural System(s)         Other Structural System(s)         Foundation Type(s)         Other Foundation Types         Continuous         Foundation Material(s)         Other Foundation Material(s)         Concrete Block         Exterior Fabric(s)         Other Exterior Fabric(s)         Roof Type(s)         Other Roof Type(s)         Roof Material(s)	<pre>&gt;&gt; Wood frame &gt;&gt; Fiers &gt;&gt; Poured Concret &gt;&gt; Viny1 &gt;&gt; Gable &gt;&gt; Gable</pre>	re Pooting		
Structural System(s) Other Structural System(s) Foundation Type(s) Other Foundation Types Continuous Foundation Material(s) Other Foundation Material(s) Concrete Block Exterior Fabric(s) Other Exterior Fabric(s) Roof Type(s) Other Roof Type(s)	<pre>&gt;&gt; Wood frame &gt;&gt; Flars &gt;&gt; Poured Concret &gt;&gt; Viny1 &gt;&gt; Gable &gt;&gt; Asphalt Shing</pre>	te Pooting		
Structural System(s)         Other Structural System(s)         Foundation Type(s)         Other Foundation Types         Continuous         Foundation Material(s)         Other Foundation Material(s)         Concrete Block         Exterior Fabric(s)         Other Exterior Fabric(s)         Roof Type(s)         Other Roof Type(s)         Other Roof Material(s)         Other Roof Material(s)         Roof Secondary Structure(s) (dormers etc)	<pre>&gt;&gt; Wood frame &gt;&gt; Fiers &gt;&gt; Poured Concret &gt;&gt; Viny1 &gt;&gt; Gable &gt;&gt; Asphalt Shing</pre>	te Pooting		

8MA01222

DESCRIPTION (continued)
ndow Descriptions SHS-Metal rectangular 8/8 & 4/4
ain Entrance Description (styllstic details) Modern 6 panel w/ concrete steps.
orches: #open #closed #incised Location(s)
Interior Ornament None
terior Plan Other Interior Plan
ondition <u>Good</u>
ructure Surroundings
Commercial: Residential: MOSTLy this category
Institutional: Undeveloped: SOME of this category
ncillary Features (Number / type of outbuildings, major landscape features) Two metal sheds (small) and (1) large pole barn w/ etal roof & siding.
rchaeological Remains (describe): None evident
archaeological remains are present, was an Archaeological Site Form completed?
arrative Description (optional) This residence has been heavily modified. Both the front door and windows
ave been replaced. Vinyl siding has also been added to the exterior
HISTORY
onstruction year <u>1950</u> rchitect (last name first): <u>Unknown</u> Builder (last name first): <u>Unknown</u>
hanges in Locations or Conditions
Type of Change Year of Change Date Change Noted Description of Changes
>> Altered-zet to standards;;;Recently installed siding & windows
tructure Use History
Use Year Use Started Year Use Ended >> Romeprivate;;
Other Structure Uses
Ownership History (especially original owner, dates, profession, etc.) Unknown
RESEARCH METHODS
lesearch Methods >> Windshield
ther research methods Tax records
Tax records SURVEYOR'S EVALUATION OF SITE
SURVEYOR'S EVALUATION OF SITE
SURVEYOR'S EVALUATION OF SITE           Potentially Eligible for a Local Register?         NO           No         Name of Local Register if Eligible Parrish Historic District           NO         NO
SURVEYOR'S EVALUATION OF SITE           Potentially Eligible for a Local Register?         NO           No         Name of Local Register if Eligible Parrish Historic District           Potential Contributor to NR District?         NO
SURVEYOR'S EVALUATION OF SITE         Potentially Eligible for a Local Register?       NO       Name of Local Register if Eligible Parrish Historic District         Potential Contributor to NR District?       NO       NO         Area(s) of historical significance       >>
SURVEYOR'S EVALUATION OF SITE           Potentially Eligible for a Local Register?         NO           No         Name of Local Register if Eligible Parrish Historic District           Potential Contributor to NR District?         NO
SURVEYOR'S EVALUATION OF SITE         Potentially Eligible for a Local Register?       NO       Name of Local Register if Eligible Parrish Historic District         Potential Contributor to NR District?       NO       NO         Area(s) of historical significance       >>

8MA01222

DOCUMENTATION (Photos, Plans, etc.)

Photographic Negatives or Other Collections Not Filed with FMSF Including Eield Notes. Plans, other Important Donuments

Document type:

Maintaining Organization:

File or Accession #:

Descriptive Information:

>>

#### **RECORDER INFORMATION**

Recorder Name (Last, First) Parks, John

Recorder Address / Phone 1601 Dr. Martin Luther King Jr. St. N. St. Petersburg, FL 33703 727-821-2986


Recorder Affiliation

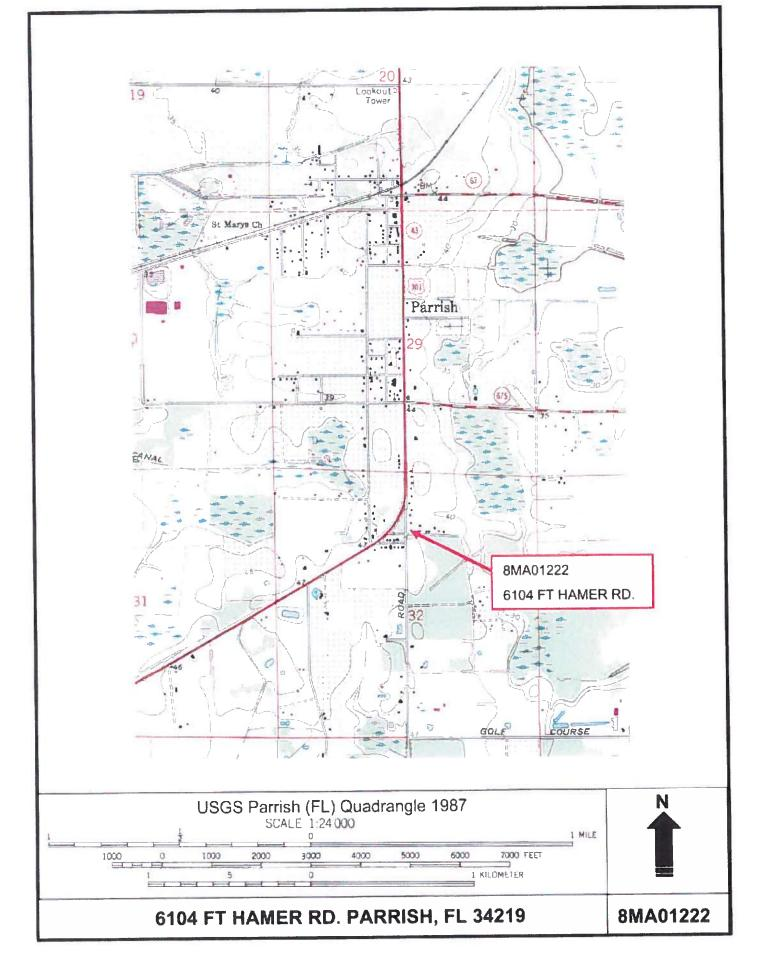
Other Affillation Renker Eich Parks Architects, Inc.

Is a Text-Only Supplement File Attached (Surveyor Only)?

		SHPO's Evaluation of Resource
Cultural Resource Type: Electronic Form Used:		Date
Form Type Code: Form Quality Ranking: Form Status Code:	NEW	
Supplement Information Status: Supplement File Status:	NO SUPPLEMENT FILE Computer Entry Date:	5/1/2008
Form Comments:		

REQUIRED	(1) USGS 7.5" MAP WITH STRUCTURE PINPOINTED IN RED
PAPER	(2) LARGE SCALE STREET OR PLAT MAP
ATTACHMENTS	(3) PHOTO OF MAIN FACADE, B&W, AT LEAST 3"X5"





- Florida	1 million
Master	
File File	William C
1 THE	and the second second

# HISTORICAL STRUCTURE FORM Electronic Version 1,1.0

246 #0	MAUIZZS
Recorder #	479300006
Field Date	4/25/2008
Form Date	5/1/2008
FormNo	200804
FormNo	= Field Date (YYYYMM)

01. 40 147 01 0

First Site Form Recorded for this Site? NO

GENER				

Site Name (address If none) Hartung, Claudia >> [\*\*\* 

Multiple Listing (DHR only)

Other Names

Chimney Location(s)

Survey or Project Name Manatee Co. Historical Structures Survey Phase I

Survey#

National Register Category Building(s)

		LOCATION & ID	ENTIFICATION		
Address				1	
Street No. Direct	tion Street Name		Street Type	Direction Suffix	
6108	Ft. Hame	r	Road		
Cross Streets (nearest/ betv City / Town (within 3 miles)	Parrish, FL 34219	)	in Current City Limit	ts? YES	
County Manatee		Parcel #(s) 47930000			
Subdivision Name N/A Ownership Private In			Block Lot	·	
Name of Public Tract (e.g., )					
Route to (especially if no st	reet address) Between	Doris Rd. & US 30	01 N. on East side	of Ft. Hamer Rd.	
		MAPI	PING		
USGS 7.5' Map Name		Publicati	on Date >> PAR	RISH; 1987	
	ge: Section:	1/4 section:		338 ,192 ;32;NE	
UTM: Zone 17 Eastin	a 359290 Northing	3050130			
Plat or Other Map (map's na					
		DESCR	IPTION		
Style Frame Vernacu	lar Oth	er Style			
Exterior Plan Irregula					
Number of Stories 1					
		>> Nood frame			
Other Structural System(					
		>> Continuous			
Foundation Material(s)		>> Poured Concre	te Footing		
	ai(s) Concrete Masonry	Units			
Exterior Fabric(s)					
		Contraction of the second s	and a second of the second second		
Roof Type(s)		>> Shed			
Other Roof Type(s) She	ed.				
Roof Material(s)		>> Asphalt Shing	les		
Other Roof Material(s) C	omposition Roll				
Roof Secondary Structure( Other Roof Secondary St	s) (dormers etc)		>> Not applicable		
Number of ChimneysO Chimney Material					
Other Chimney Material					
Other Otherney material(	• /				

_				
-	007	THE OWNER WHEN BE	ALL .	continued)
	S			continued)
	JUI	115 11	<b>WIN</b> 1	CONTINUES
			A DESCRIPTION OF	and the second state of the second state of the

	- Metal - Rectangular 8 lite, Plate Glass w/SHS side windows, SHS
lain Entrance Description (styli	stic details) Modern multi-panel wood door with concrete steps & wood shed roof
Porches: #open #clos Porch Roof Types(s) Metal	ed 1 #incised Location(s) Northeast
Condition Fair	Other Interior Plan
Structure Surroundings	
Commercial:	Residential: MOSTLy this category
Institutional:	Undeveloped: SOME of this category
	of outbuildings, major landscape features) Wood carport and enclosed storage / shop area with
shed roof.	
Archaeological Remains (descri	ihe). None evident
	resent, was an Archaeological Site Form completed?
	This residence has been heavily modified. Both the front door and windows
	Vinyl siding has also been added to the exterior.
	HISTORY
	nsivat
Construction year 1950 Architect (last name first): Un	known Builder (last name first): Unknown
Changes in Locations or Condit	tions
Type of Change	Year of Change Date Change Noted Description of Changes
>> Altered-not to a	tandards;;;;Windows & Door replaced
Structure Use History	
Ușe	Year Use Started Year Use Ended >> Homeprivate;;
Other Structure Uses	original owner, dates, profession, etc.)
	RESEARCH METHODS
	RESEARCH METHODS >> Windshield
Ownership History (especially o Research Methods	>> Windshield
Ownership History (especially o	records
Ownership History (especially o Research Methods Other research methods <u>Tax</u>	>> Windshield
Ownership History (especially o Research Methods Other research methods <u>Tax</u> Potentially Eligible for a Local F	windshield         records         SURVEYOR'S EVALUATION OF SITE         Register?         YES       Name of Local Register if Eligible Parrish Historic District
Ownership History (especially o Research Methods Other research methods <u>Tax</u> Potentially Eligible for a Local f Idividually Eligible for National	windshield         records         SURVEYOR'S EVALUATION OF SITE         Register?         YES       Name of Local Register if Eligible Parrish Historic District         Register?       NO
Ownership History (especially o Research Methods Other research methods <u>Tax</u> Potentially Eligible for a Local F Idividually Eligible for National Potential Contributor to NR Dis	records         Windshield         SURVEYOR'S EVALUATION OF SITE         Register?         NO         trict?       NO         NO
Ownership History (especially o Research Methods Other research methods <u>Tax</u> Potentially Eligible for a Local f Idividually Eligible for National	records         Windshield         SURVEYOR'S EVALUATION OF SITE         Register?         NO         trict?       NO         NO

8MA01223

#### DOCUMENTATION (Photos, Plans, etc.)

#### Photographic Negatives or Other Collections Not Filed with FMSF Including Field Notes. Plans other Important Documents

Document type: \_

Maintaining Organization:

File or Accession #:

Descriptive Information:

»

#### **RECORDER INFORMATION**

Recorder Name (Last, First) Parks, John T.

Recorder Address / Phone 1601 Dr. Martin Luther King Jr. St. N. St. Petersburg, FL 33703 727-821-2986

Recorder Affiliation


Other Affiliation Renker Eich Parks Architects, Inc.

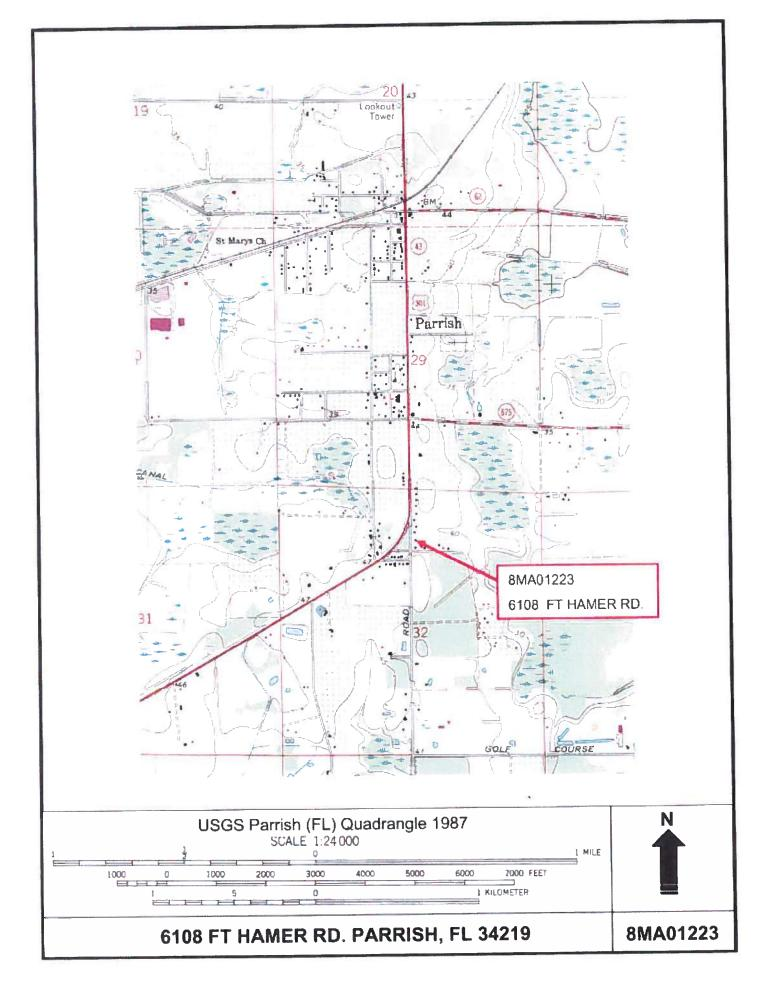
Is a Text-Only Supplement File Attached (Surveyor Only)?

#### 

Automat Blancing Trans		SHPO's E	valuation of Resource
Cultural Resource Type: Electronic Form Used:	The second s		Date
Form Type Code:			
Form Quality Ranking: Form Status Code:			
Supplement Information Status: Supplement File Status:	NG SUPPLEMENT	FMSF Statter. Computer Entry Date: 5/1/200	( <b>8</b> )
Form Comments:			

REQUIRED	(1) USGS 7.5" MAP WITH STRUCTURE PINPOINTED IN RED	
PAPER	(2) LARGE SCALE STREET OR PLAT MAP	
ATTACHMENTS	(3) PHOTO OF MAIN FACADE, B&W, AT LEAST 3"X5"	





Florida	1
Master	ARE THAN
E Site	THEN
THE 🗢	

Other Names

l

#### HISTORICAL STRUCTURE FORM

Electronic Version 1.1.0

MA01224			
479100059			
4/25/2008			
5/1/2008			
200804			
FormNo = Field Date (YYYYMM)			

First Site Form Recorded for this Site? NO

#### **GENERAL INFORMATION**

>>

Site Name (address if none) Tam, Robin T.

Multiple Listing (DHR only)

Survey#

Survey or Project Name Manatee Co. Historical Structures Survey Phase I

National Register Category Building(s)

	1	1440.00	A LONDAN	A THE PARTY OF A THE A	A.6.		in the stand of the stand
				TIFICATI	19 I A 1	· · · · · · · · · · · · · · · · · · ·	
4	LAAN	1 1 1 1 1 1 1	And I have been a se-		a statistical in		

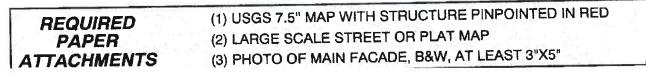
Address			
Street No. Direction	Street Name	Street Type	Direction Suffix
6112	Ft. Hamer	Road	
City / Town (within 3 miles) Pa	n) Between Doris Rd. & US 301 Mrrish, FL 34219	In Current City Limit	s?
County Manatee	Tax Parcel #(s) 47910	Block Lot	
Subdivision Name N/A Ownership Private Indi			
Name of Public Tract (e.g., park	1		
Route to (especially if no street	address) Between Doris Rd. & U	JS 301 N. on East side	of Ft. Hamer Rd.
USGS 7.5' Map Name	and and a second s	territers	RISH: 1987
	Section: 1/4 section:	>>	338 ;198 ;32;RE
Landgrant UTM: Zone 17 Easting 3	59290 Northing 3050160		
Plat or Other Map (map's name		SCRIPTION	Third Participation of a
Style Frame Vernacular			
Exterior Plan Irregular	Other Exterior	Pian	
Number of Stories 1 Structural System(s)		<b>C</b>	
Other Structural System(s)			
	>> Unknown		
Other Foundation Types		and the second	
Foundation Material(s)			
Other Foundation Material(s)			
Exterior Fabric(s)			
Other Exterior Fabric(s)			
Roof Type(s)			
Other Roof Type(s) Shed			
Roof Material(s)	>> Asphalt I	thingles	
Other Roof Material(s)		>> Not applicable	
Roof Secondary Structure(s) ( Other Roof Secondary Struct		>>Not applicable	14年1月2日日本1月1日日 1月11日 1月111 1月111 1月111 1月111 1月111 1月1111 1月1111 1月1111 1月1111 1月1111 1月1111 1月11111 1月11111 1月11111 1月11111 1月11111 1月11111 1月111111
Number of Chimneys 1			
Chimney Material Brick			
Other Chimney Material(s)			
Chimney Location(s) East	Exterior		


8MA01224

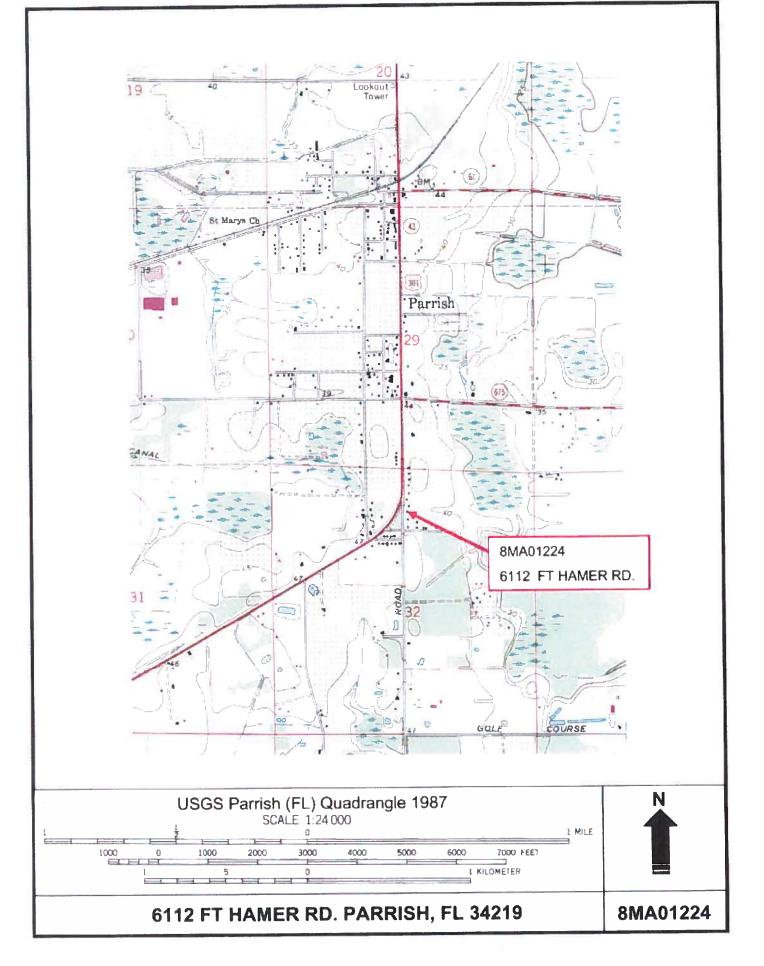
	and the second second second second
DESCRIPTION	(continued)
DESCHILL LIAM.	COHMINNE

fain Entrance Description (styl steps .	istic details) Glazed lunette over 4 vertical panel door on open porch with concrete
	sed#incisedLocation(s)
	le / 1 shed ed vent in gable
nterior Plan Condition Good	
Structure Surroundings	
Commercial:	Residential: MOSTLy this category
Institutional:	Undeveloped: SOME of this category
Ancillary Features (Number / type	e of outbuildings, major landscape features) Modern metal shed.
A	the Neme avident
Archaeological Remains (desci	resent, was an Archaeological Site Form completed?
Narrative Description (optional	) Modifications to this residence include the replacement of the porch roof and
railing and replacem	ent of windows. Lattice has been added at the crawl space and Vinyl siding has
been added to the ex	
	HISTORY
	NISTORT
Construction year 1940	
Architect (last name first): Ur	aknown Builder (last name first): Unknown
Changes in Locations or Cond	itions
Type of Change	Year of Change Date Change Noted Description of Changes
>> Altered-not to B	standards;;;Windows,Vinyl aiding add, Porch rail rep.
Structure Use History	
Use	Year Use Started Year Use Ended >> Romeprivate;;
Other Structure Uses	
Oursechin History (especially	original owner, dates, profession, etc.) Unknown
Ownership matory (capeerany	
	RESEARCH METHODS
	>> Windshield
Research Methods	>> W130SAF9 19: WHEN WE
Other research methods Tax	
	SURVEYOR'S EVALUATION OF SITE
Potentially Eligible for a Local	Register? NO Name of Local Register If Eligible Parrish Historic District
Idividually Eligible for Nationa	
Potential Contributor to NR Di	strict? NO
Area(s) of historical significan	ice >>
michta) or mawriedt argumiedt.	
• •	
Other Historical Associations	

Document type:	with FMSF including Field Notes, Plans, other important Documents Maintaining Organization:
File or Accession #:	
>	
	RECORDER INFORMATION
order Name (Last, First) Parks , John T.	
order Address / Phone 1601 Dr. Martin Lu	ther King Jr. St. N. St. Petersburg, FL 33703 727-821-2986
	and the state of t
order Affiliation	Other Affiliation Renker Eich Parks Architects, Inc.
order Affiliation	Other Affiliation Renker Eich Parks Architects, Inc.
order Affiliation	Other Affiliation Renker Eich Parks Architects, Inc.
order Affiliation	Other Affiliation Renker Eich Parks Architects, Inc
order Affiliation	Other Affillation Renker Eich Parks Architects, Inc.
order Affiliation Text-Only Supplement File Attached (Surveyor Only Cultural Resource Type: 85	Other Affillation Renker Eich Parks Architects, Inc.  y)?







Florida	1
Master Site File	
IIT File 😕	

# HISTORICAL STRUCTURE FORM Electronic Version 1,1,0

MA01225
478400005
4/25/2008
5/1/2008
200804
= Field Date (YYYYMM)

First Site Form Recorded for this Site? NO

			OH		

Site Name (address If none) Schell, Joan K.	Muitiple Listing (DHR only)
Other Names	»
Survey or Project Name Manatee Co. Historical Structure	es Survey Phase I Survey#

Survey or Project Name Manatee Co. Historical Structures Survey Phase I

National Register Category Building(s)

----

LOCATION	& IDENTIFICATION	요즘 말 같은 것이 같은 것이 같은 것이 같은 것이 같이 많이 많이 많이 했다.	

Address				
Street No. Direction	Street Name		Street Type	Direction Suffix
6204	Ft. Hamer		Road	
Cross Streets (nearest/ between) Betw	een Doris Rd. &	US 301 N.		
City / Town (within 3 miles) Parrish			In Current City Limits?	
County Manatee	Tax Parcei #(	s) 478400005		Contraction in the local data and the local data an
Subdivision Name N/A		Block	Lot	
Ownership Private Individual		-		
Name of Public Tract (e.g., park)				6 Dk Daman Då
Route to (especially if no street address	Between Doris	Rd. & US 301 F	. on East side o	IFT. Hamer Ku.
	······	· · · · · · · · · · · · · · · · · · ·		
		MAPPIN		
				(SE;1987
	Section: 1		> 3	38 ;190 ;32;NE
Irregular Section Name:		-		
Landgrant				
UTM: Zone 17 Easting 359300		10		
Plat or Other Map (map's name, location	)			
	이 수 시험의 프로젝트	DESCRIPT	ION	
Style Frame Vernacular	Other Style			
Exterior Plan Irregular		er Exterior Plan		
Number of Stories 1				
Structural System(s)	>> Wc	od frame		
Other Structural System(s)			A CONTRACTOR OF A CONTRACTOR O	
	C	lara		
Other Foundation Types				
Foundation Materiai(s)	>> C	uncrete Block	的政治和政治的	
Other Foundation Material(s)				
Parks days Parks (a)		Iny1		
Other Exterior Fabric(s)				
Roof Type(s)				
Other Roof Type(s) Shed	kitte			
Roof Material(s)	>> 🕅	sphalt Shingles		
Other Roof Material(s) Metal				
Roof Secondary Structure(s) (dormers of Other Roof Secondary Structure(s)	etc)	>	Not app licable	
Number of Chimneys			telle -	
Chimney Material				
Other Chimney Material(s)				
Chimney Location(s)				

8MA01225

	Double unit Jalousie
Main Entrance Description (stylistic deta	ails)
Porches: #open #closed Porch Roof Types(s) Shed	#incised Location(s)
Exterior Ornament None	
Interior Plan Unknown	Other interior Plan
Condition Fair	
Structure Surroundings	
Commercial:	Residential: MOSTLy this category
Institutional:	Undeveloped: SOME of this category
Anciilary Features (Number / type of outbu	ildings, major landscape features) Metal Shed
Archaeological Remains (describe): No	one evident
	vas an Archaeologicai Site Form completed?
	existing windows have been replaced with jalousie windows and vinyl
siding has been added to t	the exterior of this residence.
Construction year 1950 Architect (last name first): Unknown Changes in Locations or Conditions	Bulider (last name first): Unknown
Type of Change	
	Year of Change Date Change Noted Description of Changes
>> Addition;;;windows, vi	Year of Change Date Change Noted Description of Changes
Structure Use History Use	Inyl siding added, Porch added       Year Use Started Year Use Ended >> Kome private;;
Structure Use History Use	inyl siding addel, Porch added
Structure Use History Use Other Structure Uses	Invi siding added, Porch added       Year Use Started Year Use Ended
Structure Use History Use Other Structure Uses	Invi siding added, Porch added       Year Use Started Year Use Ended
Structure Use History Use Other Structure Uses Ownership History (especially original o	Inyl siding added, Porch added         Year Use Started Year Use Ended         Wome         Wome         Wome         Wome         Owner, dates, profession, etc.)
Structure Use History Use Other Structure Uses Ownership History (especially original o	Invi siding added, Porch added   Year Use StartedYear Use Ended> Homeprivate::   owner, dates, profession, etc.)   RESEARCH METHODS > Mindebiald
Structure Use History Use Other Structure Uses Ownership History (especially original of the second	Invi siding added, Porch added   Year Use StartedYear Use Ended> Homeprivate::   owner, dates, profession, etc.)   RESEARCH METHODS > Mindebiald
Structure Use History         Use         Other Structure Uses         Ownership History (especially original of the search Methods         Research Methods         Other research methods         Tax         Potentially Eligible for a Local Register	Inyl siding added, Porch added         Year Use Started       Year Use Ended         year Use Started       Year Use Ended         owner, dates, profession, etc.)         RESEARCH METHODS         > Windshidld         rds         SURVEYOR'S EVALUATION OF SITE         ? NO       Name of Local Register if Eligible
Structure Use History         Use         Other Structure Uses         Ownership History (especially original of the second	Inyl siding added, Porch sidded         Year Use StartedYear Use Ended> Womeprivate;;         owner, dates, profession, etc.)         RESEARCH METHODS         > Windshield         rds         SURVEYOR'S EVALUATION OF SITE         ? NO         No         No         No         No         No
Structure Use History         Use         Other Structure Uses         Ownership History (especially original of the second	Inyl siding added. Porch added   Year Use Started Year Use Ended >> Homeprivate;; owner, dates, profession, etc.)   RESEARCH METHODS   >> Mindshield   rds   SURVEYOR'S EVALUATION OF SITE   ? No   No   No   Name of Local Register if Eligible Parrish Historic District

DOCUMENTATION (Photos, Plans, etc.)

Photographic Negatives or Other Collections Not Filed with FMSF. Including Field Notes. Flans, other Important Decuments.

Maintaining Organization:

Document type: \_\_\_\_\_ File or Accession #:

Descriptive Information:

#### RECORDER INFORMATION

Recorder Name (Last, First) Parks, John T.

Recorder Address / Phone 1601 Dr. Martin Luther King Jr. St. N. St. Petersburg, FL 33703 727-821-2986

Recorder Affiliation

Other Affiliation Renker Eich Parks Architects, Inc.

is a Text-Only Supplement File Attached (Surveyor Only)?

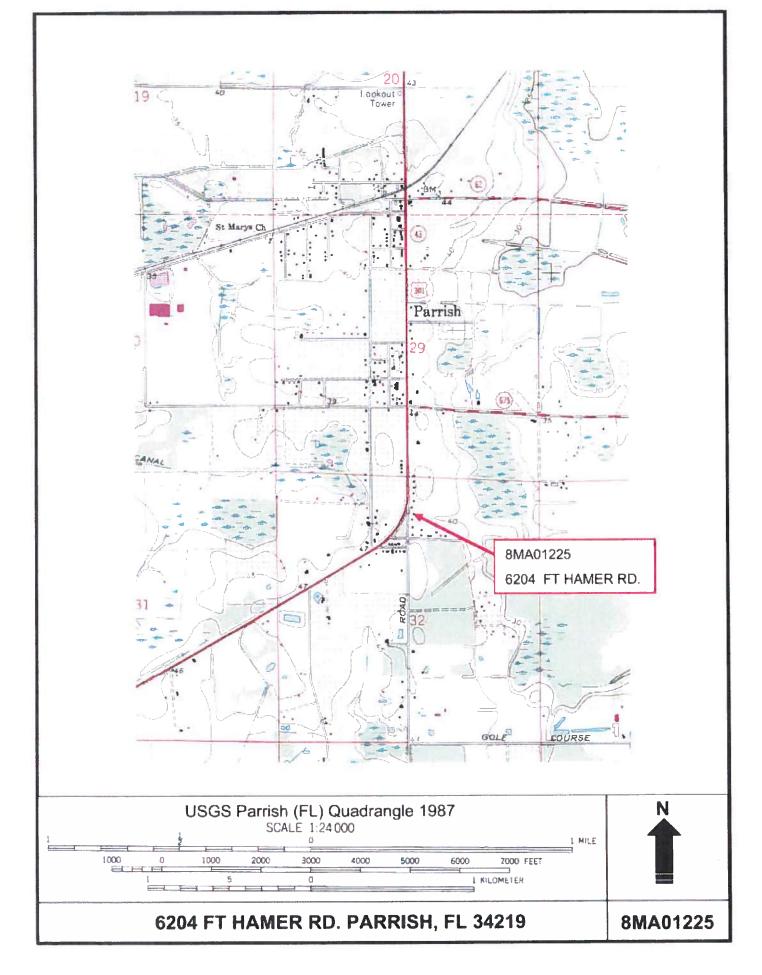
	Fig. 1. Sector of Resource
Cultural Resource Type: 58 Electronic Form Used: \$110	Date
Form Type Code: HORM	
Form Quality Ranking: NEW	
Form Status Code: SCAT	
Supplement Information Status: RO SUPPLEMENT	Parch Statier.
Supplement File Status: NO SUPPLEMENT FILE	Computer Entry Date: 5/1/2008
im Comments	

REQUIRED	(1) USGS 7.5" MAP WITH STRUCTURE PINPOINTED IN RED	
PAPER	(2) LARGE SCALE STREET OR PLAT MAP	
ATTACHMENTS	(3) PHOTO OF MAIN FACADE, B&W, AT LEAST 3"X5"	



MAIN FACADE







Electronic Version 1.1.0

 Site #8
 MA01226

 Recorder #
 478600000

 Field Date
 6/11/2008

 Form Date
 6/15/2008

 FormNo
 200806

 FormNo
 = Field Date (YYYYMM)

First Site Form Recorded for this Site? NO

GENERAL	INFORMATION

Site Name (address if none)	Mason, Wi	lliam R.	Muitip	ble Listing (DHR only)
Other Names			>> Mason, Karen Lynn	
Survey or Project Name Ma	natee Co.	Historical	Structures Survey Phase I	Survey#
National Register Category	Building(	5)		
		L.	OCATION & IDENTIFICATION	

Street No. Direction	street Name		Street Type	Direction Suffix
	JS 301		Highway	North
12129	3 301			
ross Streets (nearest/between) NE co		amer Rd. & US 301		
ity / Town (within 3 miles) Parrish,			In Current City Limits	7 YES
County Manatee	Tax Parc		al. lat	
Subdivision Name			ock Lot _	
Ownership Private Individual				
Name of Public Tract (e.g., park) Route to (especially if no street address)	NE corner	of Ft. Hamer Rd.	& US 301 N.	
toute to (capecially in no ou cet address)				
		MAPPI	NG	
USGS 7.5' Map Name		Publication	et an	158;1987
Township: Range:	Section:		>> a	38 ;198 ;327; Vague / Onknow
Irregular Section Name:				
Landgrant				
UTM: Zone 17 Easting 359300	Northing 30	50300		
Plat or Other Map (map's name, iocation	)			
		DESCRIF	TION	
Style Ranch	Other St	yie		
Exterior Plan Rectangular		Other Exterior Plan		
Number of Stories 1		Masonry - Gene		
Structural System(s)	>>	Masonry - Gene		
Other Structural System(s)	10.00	Contribution		
	>>	Laterine and the second state in the		
Other Foundation Types	>>	Other		
Foundation Material(s)		WARDARE STREET	NAMES OF TAXABLE PARTY OF THE PARTY OF	
Other Foundation Material(s) Concre		Stucco		
Exterior Fabric(s)		SEUCCO		
Other Exterior Fabric(s)		Rip		
Other Roof Type(s)	· >>	ITTITUTE ISTAN		
			in a constant of the set of the s	
Other Roof Material(s) Roof Secondary Structure(s) (dormers of	utc)		>> Not applicable	
Other Roof Secondary Structure(s)			tersten for filling of standard and an instantion of the	PROTECTION CONTRACTOR
Number of Chimneys 2				
Chimney Material Concrete bloc				
Other Chimney Material(s)				
Chimney Location(s) Interior ea				

	Vindow Descriptions 9 Steel casement, 12 steel casement, 3 fixed aluminum, 1/1 Single hung aluminum
M	Main Entrance Description (stylistic details) Single door at front porch
	Porches: #open _1 #closed #incised Location(s)
	Porch Roof Types(s) Under Main hip roof Exterior Ornament Porch roof supported w/ decorative metal columns
	nterior Plan Other Interior Plan Condition
	Structure Surroundings
	Institutional: Undeveloped: SOME of this category
Ĺ	Ancillary Features (Number / type of outbuildings, major landscape features)
ſ	
1	
1	Archaeological Remains (describe):
İ	if archaeological remains are present, was an Archaeological Site Form completed?
	Narrative Description (optional) This rancher built in 1950 is largely intact. The main front window has been
2	replaced.
-	HISTORY
	Construction year <u>1950</u> Architect (last name first): Unknown Builder (last name first): Unknown
	Changes in Locations or Conditions
	Type of Change Year of Change Date Change Noted Description of Changes
	>> Altered-not to standards;;;Nindows replaced
l	Structure Use History
ſ	Use Year Use Started Year Use Ended >> Repidence - private;;
	Other Structure Uses
L	Ownership History (especially original owner, dates, profession, etc.) Philip & Nolan S. Faucette 1931-2000; Karen Lynn
	Harper 2000-2002; Karen Lynn Mason 2002-current
	RESEARCH METHODS
	Research Methods >> Windshield
	Other research methods Tax records
	SURVEYOR'S EVALUATION OF SITE
	Potentially Eligible for a Local Register? YES Name of Local Register if Eligible Parrish Historic District
	Potential Contributor to NR District? NO
	The second se
	Area(s) of historical significance >> Architecture
	The second se
	Area(s) of historical significance >> Architecture

8MA01226

DOCUMENTATION (Photos, Plans, etc.)

Photographic Negatives or Other Collections Not Filed with FMSF. Including Held Notes. Flans other important Documents

Document type:

Maintaining Organization:

File or Accession #:

Descriptive Information:

#### **RECORDER INFORMATION**

Recorder Name (Last, First) Parks, John T.

Recorder Address / Phone 1609 Dr. Martin Luther King Jr. St. N. St. Petersburg, FL 33704 727-821-2986

Recorder Affiliation

Other Affiliation Renker Eich Parks Architects, Inc.

is a Text-Only Supplement File Attached (Surveyor Only)?

#### 

			SHPO's Evaluation of Resource
Cultural Resource Type:	the second s		Date
Electronic Form Used:	8110		Vara
Form Type Code:			
Form Quality Ranking:			
Form Status Gode:	SCAT		
Supplement Information Status:	NO SUPPLEMENT	IMSI Statler	
Supplement File Status:	RO SUPPLIER TO DUE	Computer Entry Date: 6	/3/2008
Form Comments:			
A Design of the second s			

REQUIRED	(1) USGS 7.5" MAP WITH STRUCTURE PINPOINTED IN RED
PAPER	(2) LARGE SCALE STREET OR PLAT MAP
ATTACHMENTS	(3) PHOTO OF MAIN FACADE, B&W, AT LEAST 3"X5"



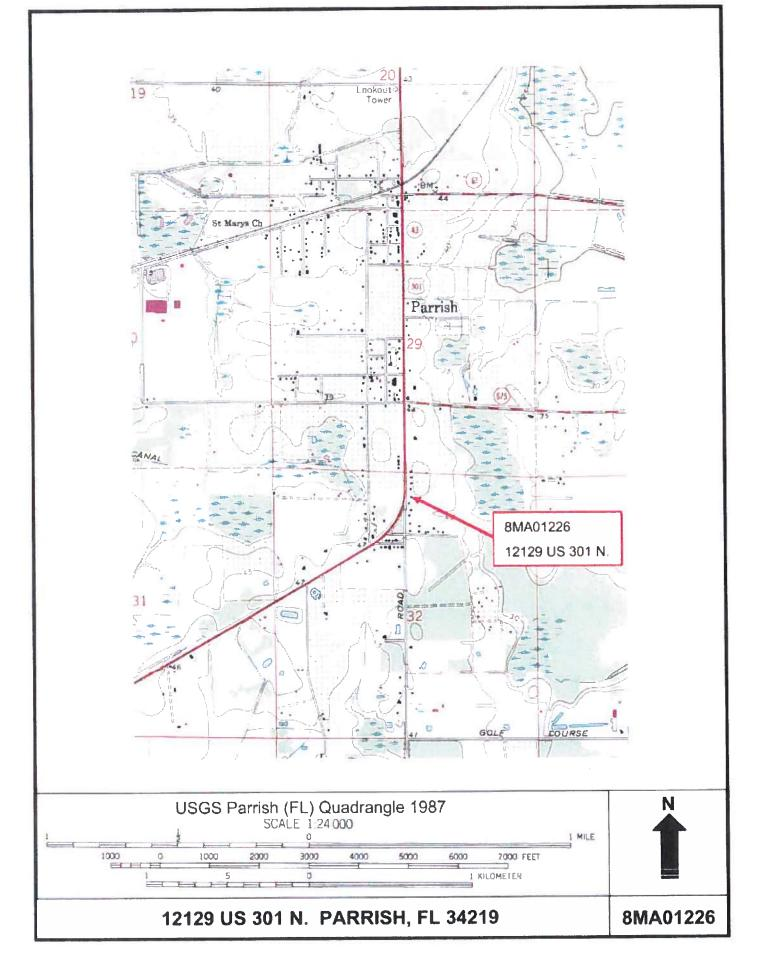
MAIN FACADE



LARGE SCALE STREET MAP

12129 US 301 N. PARRISH, FL 34219

8MA01226



Page 1





### DHR USE ONLY totatatate DHR USE ONLY totatate DHR USE ONLY

Check the ONE box that best describes the Resource Group:

A Don-archaeological district (coded "district" on NR Nomination): buildings and NR structures only: NO buildings or NR structures
 B. Archaeological district (coded "district" on NR Nomination): archaeological sites only: NO buildings or NR structures

C Mixed district (NR category "district"): both (1) archaeological sites and (2) cultural resources other than archaeological sites

- D. D FMSF building complex (coded "building(s)" on Nomination): multiple buildings in close spatial and functional association;
  - if this box is checked, as many as possible of the associated buildings must also be listed on the Site File.

Use this form to document an historical district or a "building complex." In each case, multiple individual cultural resources should also be documented at the Site File. Do not use this form for NR multiple property submissions: NR multiple property submissions (MPSs) are treated as Site File manuscripts, while individual NR resources and districts listed under a given MPS cover each have the MPS manuscript number field in the "Survey #" field.

 Resource Group Name
 Palmetto Pines Golf Course\_\_\_\_\_\_\_
 FMSF Survey #\_\_\_\_\_\_

 Project Name
 Upper Manatee River Road PD&E\_\_\_\_\_\_
 FMSF Survey #\_\_\_\_\_\_

#### LOCATION & IDENTIFICATION

In Current City Limits? Dyes X no

City / Town within 3 miles Parrish	in ourient only Linite
County or Counties (Do not abbreviate) Manatee	
Ownership Categories (Proportions in public, private profit and private non-profit)* private profit	

Name of Public Tract (e.g., park)		
(1) Township 33S Range 19E Section 33_;		_34S, Range _19E, Section _03
(2) Township33S, Range19E, Section _34;	(4) Township _	34S_, Range _19E, Section _04
USGS 7.5' Map (Photocopy OK; show map name, publication date) Parrish	Fla. 1973	
0202 1.3 Map (Photocopy OK, show map name, publication date) in arritight		

USGS 7.5' Map Names & Dates (Boundaries for district or complex must be plotted on attached photocopy of map)

Plat or other map (map's name, originating office with location)

#### **DESCRIPTION & HISTORY**

Total number of individual r	esources incl	uded in this Resource	Group (for districts,	both contributing and non	-contributing):	5 _
	12	A 11 A				

If this is a district, how many individual resources are contributing? 2\_\_\_\_\_

Time period(s) of significance (for prehistoric districts, use archaeological phase name\* and approximate dates; for historical districts, use date range(s), e.g. 1895-1925) 1950s

Summary Description (NR Bull 16A pp. 33-34; fit a summary into 3 lines, but attach supplementary sheet[s] if a longer description is also needed)

\* Consult Guide to Resource Group Form for preferred descriptions of coded fields.

Florida Master Site File, Division of Historical Resources. R. A. Gray Building, 500 South Bronough Street, Tallahassee, FL 32399-0250 Phone (850) 245-6440/ Suncom 205-6440/Fax (850) 245-6439/E-mail fmsfile@mail.dos.state.fl.us HR6E05711-01 \\CCF\_GRAYDHR\DHRShare\FSF\DOCS\MOM\mom\_docs\DIST\_Form.doc Last changed: 10/9/2006 3:16:00 PM Last printed: 10/26/2006 1:37:00 PM

### **Resource Group Form**

Florida Master Site File

Consult Guide to Resource Group Form for detailed instructions.

### SURVEYOR'S EVALUATION OF DISTRICT (Check one choice on each line)

 Potentially eligible for local register?
 Dyes: name register at right
 X no
 Dinsufficient info
 Name of local register if eligible:

 Eligible as National Register district?
 Dyes
 X no
 Dinsufficient info

 Area(s) of Historical Significance (See National Register Bulletin 15, p. 8 for categories: e.g. "architecture", "ethnic heritage", "community planning & development", etc.)

 Community Planning and Development; Recreation

Summary of Significance (Required, see NR Bull 16A p. 48-49. Attach longer statement, if needed, on separate sheet.)

This is an example of a typical golf course complex throughout Manatee County, and the contributing buildings are also typical examples of their respective styles. Furthermore, limited research revealed no significant historical associations. Therefore, 8MA1472 does not appear eligible for listing in the NRHP.

#### TABULATION OF RESOURCES

**Required.** Attach a tabulation of cultural resources within the district/complex, with the following information: (1) common or historical name for the resource, (2) file number at Florida Master Site File; (3) If district, is the resource contributing? Y/N, (4) National Register resource category: building, structure, site, object; and (5) street address for buildings, or township-range-section for sites, as appropriate.

#### FURTHER INFORMATION

Location of important records not submitted to the Site File (e.g., planning department file; photo negatives; field notes; see Guide to Resource Group Form) Archaeological Consultants, Inc, Sarasota; Roll 9/27/06, photos 9-12.

Name (last name first) / Address / Phone / Fax / Email / Affiliation: Slovinac, Trish and Tesa Norman, Archaeological Consultants, Inc., \_\_\_\_\_\_\_8110 Blaikie Court, Suite A, Sarasota, FL 34240 \_\_\_\_\_\_\_

\* Consult Guide to Resource Group Form for preferred descriptions.

REQUIRED	<ul> <li>(1) Photocopied USGS 7.5' map with district borders in red</li> <li>(2) Street map or plat or aerial, at least 1"=400' scale; resources mapped &amp; labeled</li> </ul>
ATTACHMENTS:	<ul> <li>(3) At least one B&amp;W photographic print at least 3X5: general streetscape or view required; optional: aerial photographs, views of typical resources</li> <li>(4) Tabulation of all included resources (Name, FMSF #, Contributing? Y/N, resource category, street address or township-range-section if no address)</li> </ul>

DHRU	SE ONLY MANAGEMENT OFFICIAL EVALUATIONS MANAGEMENT DHR USE ONLY	
NR DATE  DELIST DATE	KEEPER-NR ELIGIBILITY       Upes       Ino       Date/         SHPO-NR ELIGIBILITY:       Upes       Upotentially elig.       Dinsufficient Info       Date/         LOCAL DESIGNATION:	_
NR Reference Number	NR Criteria for Evaluation a b c d If covered by MPS, FMSF manuscript #	

#### CONTINUATION SHEET


Summary Description:

This is a 217-acre golf course complex at 14355 Golf Course Road in Manatee County. The resource group includes five individual resources, two of which are contributing, and three of which are non-contributing. The tw contributing resources are the Clubhouse (8MA1474), and the original 40-acre nine hole golf course, known as the "White Course," which dates to ca. 1956. The course was constructed by Floyd Myers.<sup>1</sup> The three non-contributing resources are three additional 9-hole courses, the "Blue Course," the "Orange Course," and the "Red Course," all of which date to the mid-1960s.

<sup>&</sup>lt;sup>1</sup> Bates, Randy. Personal Communication with Trish Slovinac and Tesa Norman of Archaeological Consultants, Inc., September 27.

Site #8 MA1472


#### PHOTOGRAPHS





### Page 3b

PHOTOGRAPHS

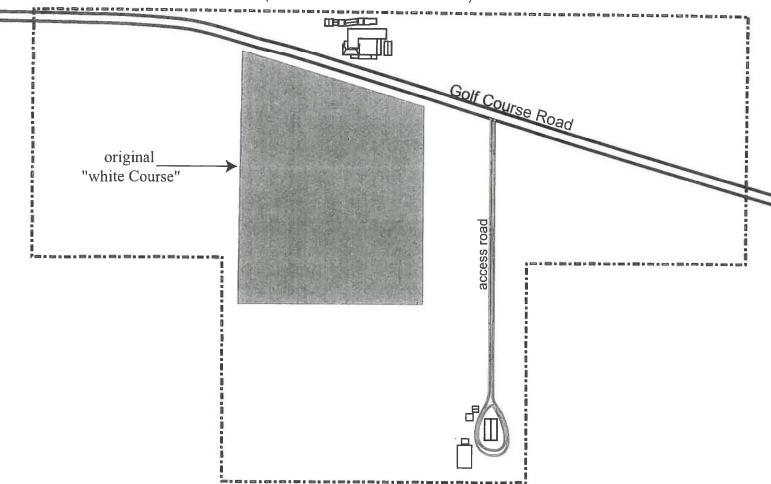




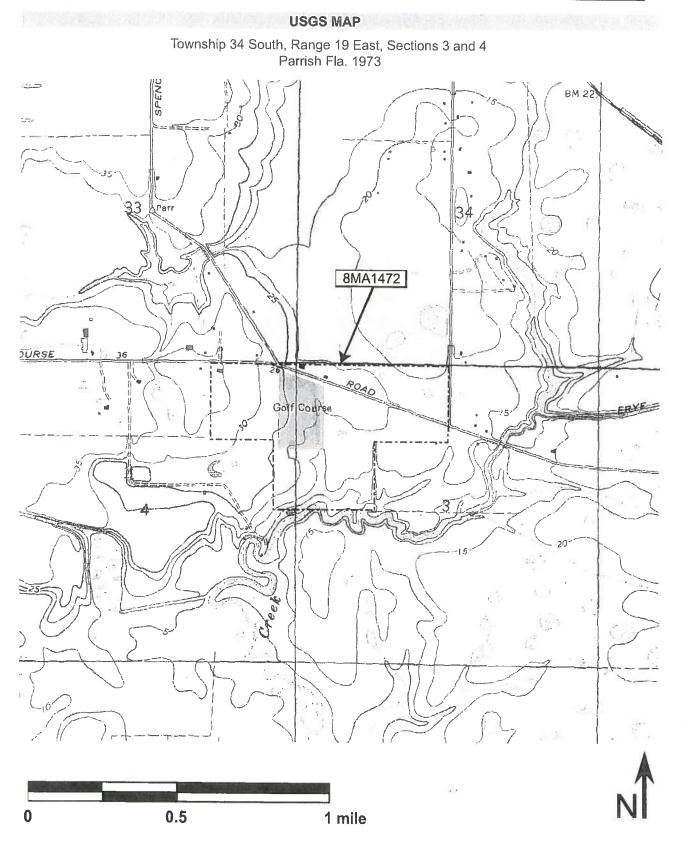
The section

STREET OR PLAT MAP

#### 14355 Golf Course Road (Palmetto Pines Golf Course)







## CONTINUATION SHEET

## TABULATION OF RESOURCES

#### CONTRIBUTING

FMSF SITE NAME & ADD	RESS
----------------------	------

8MA1474 Clubhouse 14355 Golf Course Road

> "White Course" 14355 Golf Course Road

RESOURCE CATEGORY Building

## NON-CONTRIBUTING

"Blue Course" 14355 Golf Course Road

"Orange Course" 14355 Golf Course Road

"Red Course" 14355 Golf Course Road

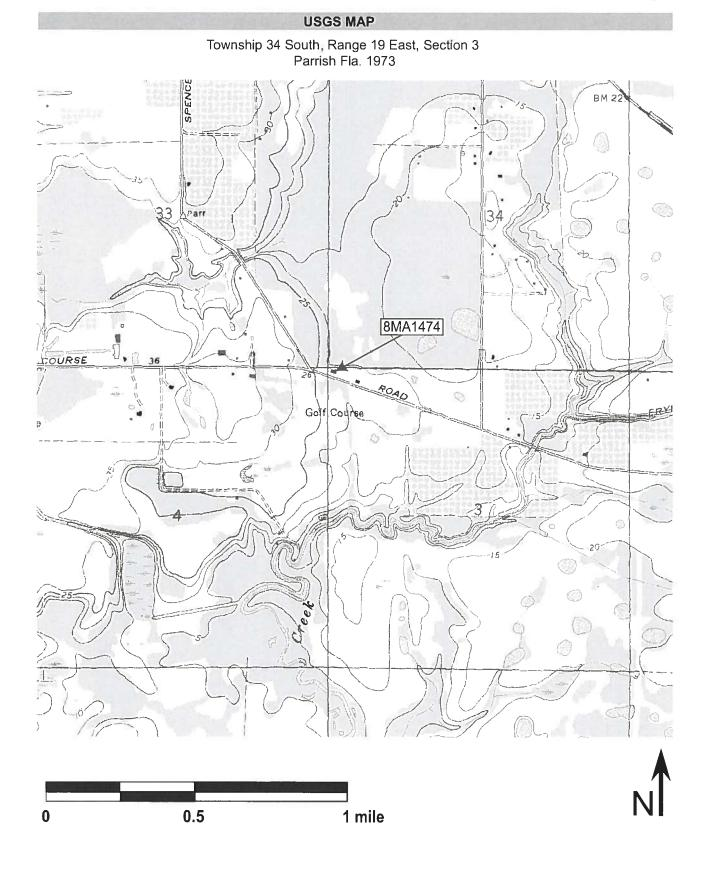
FLORIDA MASTER SITE FILE     Re       Image: Consult Guide To Historical Structure Forms for detailed instructions.     Fie       (give site #)     Consult Guide To Historical Structure Forms for detailed instructions.	te #8 MA1474 ecorder # 1-9 eld Date 9/27/06 orm Date 10/9/06 sting [DHR only]
Site Name(s)       (address if none)       Clubhouse/Faimetto Fines Gon Course       Multiple Lis         Survey       Upper Manatee River Road, PD&E       Survey #         National Register Category       (Please check one: consult with Site File before using last four):       X building       structure	site object
LOCATION & IDENTIFICATION	
Address       (Include N,S,E,W;#;St.,Ave.,etc.)       14355 Golf Course Road         Cross Streets       (nearest/between)       Between Spencer Parrish Road and Jim Davis Road on north         City/Town       (within 3 miles)       Parrish       In Current City Limits:       y       X         County       Manatee       Tax Parcel #(s)       497300004         Subdivision name       Block         Ownership       (Please check one):       X       private-profit       private-individual       city       county       Native Am         Name of Public Tract       (e.g., park)       Route to       (especially if no street address)	Lot
MAPPING	
	Irregular-name; orthing 3048939
DESCRIPTION	
Style*       Masonry Vernacular       Exterior Plan*       irregular       Nu         Structural System(s)*       concrete block       concrete block       Material(s)*       concrete block       Nu         Foundation: Type(s)*       continuous       Material(s)*       concrete block       Exterior Fabric(s)*       concrete block       Nu         Exterior Fabric(s)*       concrete block; brick veneer; plywood       Material(s)*       concrete block       Concrete block         Roof: Type(s)*       hip; shed; flat       Material(s)*       composition shingle       Material(s)*         Roof secondary strucs.       (dormers etc.)*       Location(s)*       north interior slope       Material(s)*         Windows (types, materials, etc.)*       2/2 SHS, metal, ribbon (3);       3-light awning, metal, independent; 4-light case         8-light fixed flanked by 4-light casement, metal, independent; 1-light fixed, wood, independent       Material(s)*       metal swing door with 1/1 SHS - south elevation         Porches:       #open       1       #closed       #incised       Location(s) south elevation/entrance         Porch roof type(s) shed       Exterior Ornament projecting window sills; rounded corners       South elevation/entrance       South elevation/entrance	umber of Stories <u>1</u>
Interior Plan* unknown Condition (Please check one): excellent X good fair deteriorated ruinous Surroundings (N=None, S=Some, M=Most, A=All/nearly all) S commercial S residential N institutional Ancillary Features (No., type of outbuildings; major landscape features. Use continuation sheet for descriptions of interior, landscaping, etc) 4 sheds to north (2 metal, 2 wood); attached car shed to north; 1 shed (metal) to east	S undeveloped
Archaeological Remains Check if Archaeolo *Consult Guide to Historical Structure Forms for preferred descriptions (coded fields at the S	ogical Form completed Site File).
DHR USE ONLY*******OFFICIAL EVALUATIONS*******DHR USE	EONLY
NR DATE       KEEPER-NR ELIGIBILITY       yes       no         SHPO-NR ELIGIBILITY:       yes       no       potentially elig;       insufficient info         DELIST DATE       LOCAL DESIGNATION:	Date Date Date

HR6E06308-96 Florida Master Site File/Division of Historical Resources/R.A. Gray Building/500 South Bronough Street, Tallahassee, FL 32399-0250 Phone (904) 487-2299/Suncom 277-2299/Fax (904) 921-0372/E-mail fmsfile@mail.dos.state.fl.us Computer File P:\FSF\DOCS\FORMS\SS \_FORM\_V3.0DOC


Page 2	HISTORICAL	STRUC	TURE FORM	N	Site # 8 MA1474	1
	Consult Guide to Historical	Structure Forms fo				
Construction date: Exactly (ye Architect (last name first): unknown Moves: yes X no unknown Alterations: yes X no unknown Additions: X yes no unknown Original Use* (give date ranges) unknown Intermediate Uses* (give date ranges) golf c	Dates Dates Dates ca. 1975;95	Builde Original add Nature*	Earlier than r (last name first): un ress t addition; car shed	(year) known	Later than	(year)
Present Use* (give date ranges) golf course Ownership History (especially original owner, (1984 to 2005); William C. Grims TR (unl	dates, profession, etc.)	MML II LLC d & Alma My	(since 2005); Paln ers (unknown date:	netto Pine s)	s Golf Course Inc	
*Consult Guide to Histor	ical Structure Forms fo	or preferred de	escriptions (coded fie	elds at the S	Site File).	
RESEARCH METHO	DS (Check all cl	noices the	it apply; if nee	ded wri	ite others at l	oottom)
<ul> <li>informal archaeological inspection</li> <li>Public Lands Survey (DEP)</li> <li>tax records/property deeds</li> <li>tax records only</li> </ul>	past surveys search at past sites search at FM FL Archives (Gray Buil FL Photo Archives (Gra occupant/owner intervi neighbor interview	<i>I</i> SF ding) ay Building)	local library res non-local librar building permits demolition permits commercial per occupation permits	y research s nits rmits	Sanborn ma subdivision plat maps local newsp	maps
SURVEYOR'S	EVALUATION O	F SITE (C	heck one cho	ice on e	ach line)	
Potentially eligible for local register? Individually eligible for National Register? Potential contributor to Nat. Reg. district? Area(s) of Historical Significance (See National Community Planning and Development; F	yes: name register at yes yes Register Bulletin 15, p. 8 for ca Recreation - building	X no X no	insufficient info insufficient info insufficient info hitecture," "ethnic heritage," "		local register if eligib	
Explanation of Evaluation (required, whether p This is a typical example of the Masonry V and limited research revealed no significa eligible for listing in the NRHP.	/ernacular style foun	d throughout	Manatee County,			
	DOCUMENTA	TION (Ph	otos, Plans, et	c.)		
Bibliographic References (Use Continuation S			(C)		Appraiser	
Photographs (required) B&W print(s) at least Location of negatives & negative numbers	Archaeological Cons	ultants, Inc. F				
Name (last name first)/Address/Phone/Fa Archaeological Consultants, Inc./ P.O. Bo ACIFlorida@comcast.net	x/Email/Affiliation SI		and Tesa Normar		16/	
Remember: Use a Supplement for S	Site Forms or other co	ontinuation s	heet for descriptior	is that do i	not fit in the space	es above.
REQUIRED: (1) USGS 7.5' M	AP WITH STRUC	TURE PIN	POINTED IN RE	Ð		

EQUIRED:	(1) USGS 7.5' MAP WITH STRUCTURE PINPOINTED IN RED
	(2) LARGE SCALE STREET OR PLAT MAP
	(3) PHOTO OF MAIN FACADE, PREFER B&W, AT LEAST 3x5

## HISTORICAL STRUCTURE FORM

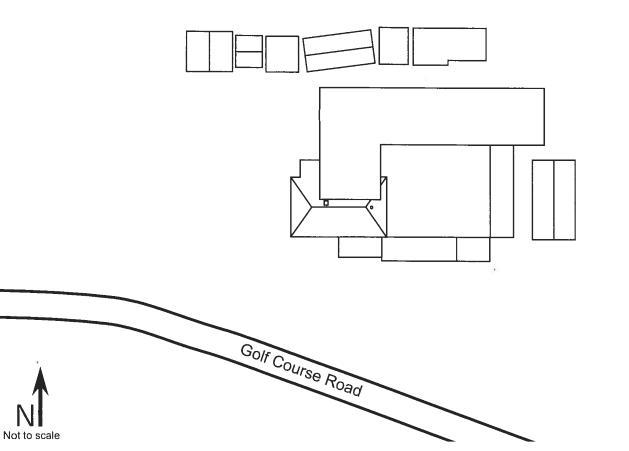


PHOTOGRAPH



## STREET OR PLAT MAP

14355 Golf Course Road (Palmetto Pines Golf Course)



Page 1	HISTORICAL STRUCTURE FORM	Site #8 MA1475
Original Update (give site #)	FLORIDA MASTER SITE FILE Version 3.0 11/96 Consult Guide To Historical Structure Forms for detailed instructions.	Recorder # 1-13 Field Date 9/27/06 Form Date 10/9/06
Site Name(s) (address if none) <u>1545</u> Survey <u>Upper Manatee River Road, R</u> National Register Category (Please check one:	PD&E	Multiple Listing [DHR only] Survey # e district site object
	LOCATION & IDENTIFICATION	and the second second
City/Town (within 3 miles) Parrish County Manatee Subdivision name Ownership (Please check one): X private	15450 Golf Course Road reen Jim Davis Road and North Rye Road on north In Current City Limits: Tax Parcel #(s) 497900001 Block	y X n unknown Lot Native American foreign unknown
	MAPPING	
	UTM: Zone 🗌 16 🔀 17 Easting 03630	X NE Irregular-name: 097 Northing 3048452
	DESCRIPTION	
1/1 SHS, metal, independent; 2/2 SHS, metal, in         Main Entrance (stylistic details)       6-panel         Porches: #open       #closed       #in         Porch roof type(s)       inset         Exterior Ornament projecting window sills	Exterior Plan* irregular Material(s)* concrete block oard Material(s)* Location(s)* north interior slope uning, metal, independent; 4-light awning, metal, paired; 3-light awn dependent; 2/2 SHS, metal, paired; 1/1 SHS, metal, paired (6/6 SE wood swing door - south elevation wood swing door - south elevation s; stationary wood shutters on some south elevation wing	DL); 1/1 SHS, metal, independent (4/4 SDL)
	$ \begin{array}{c c c c c c c c c c c c c c c c c c c $	ional <u>M</u> undeveloped etc)
Archaeological Remains *Consult Guide to Hi	Storical Structure Forms for preferred descriptions (coded fie	Archaeological Form completed elds at the Site File).
DHR USE ONLY***	************OFFICIAL EVALUATIONS****************	DHR USE ONLY
	ELIGIBILITY yes no IGIBILITY: yes no potentially elig. Insuffic GNATION:	Date clent info Date Date

HR6E06308-96 Florida Master Site File/Division of Historical Resources/R.A. Gray Building/500 South Bronough Street, Tallahassee, FL 32399-0250 Phone (904) 487-2299/Suncom 277-2299/Fax (904) 921-0372/E-mail fmsfile@mail.dos.state.fl.us Computer File P.\FSF\DOCS\FORMS\SS\_FORM\_V3.0DOC

Page 2

# HISTORICAL STRUCTURE FORM

Site # 8 MA1475

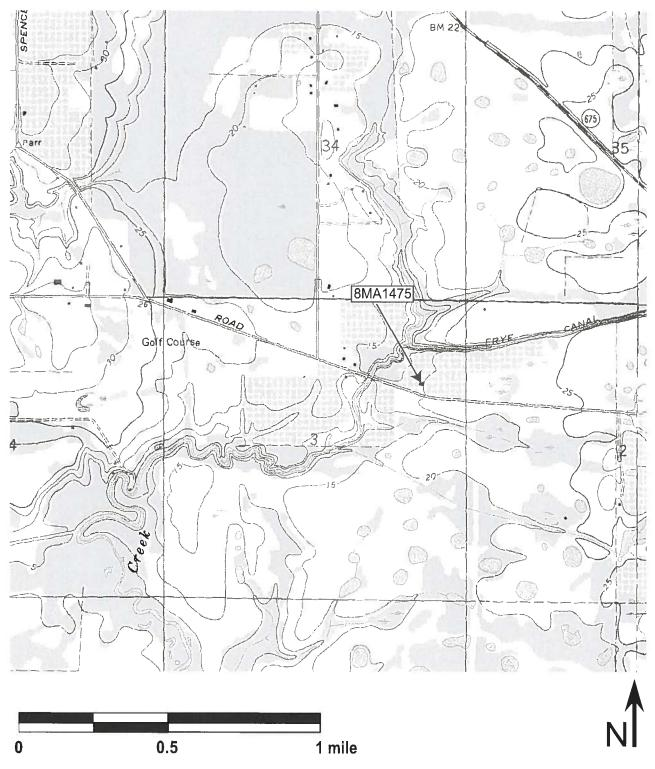
Consult Guide to Historical Structure Forms for detailed instructions

HISTORY
Construction date:       Exactly       (year)       Approximately 1950       (year)       Earlier than       (year)       Later than       (year)         Architect       (last name first):       unknown       Dates       Original address       Original address         Alterations:       X yes       no       unknown       Dates ca.1970;85       Nature* replacement windows (2/2 SHS); replacement windows (1/1 SHS)         Additions:       X yes       no       unknown       Dates ca.1960       Nature* garage         Original Use*       (give date ranges)       private residence       Intermediate Uses*       (give date ranges)       private residence
Present Use* (give date ranges) private residence Ownership History (especially original owner, dates, profession, etc.) Theola B. Cannon (since 2005)
*Consult Guide to Historical Structure Forms for preferred descriptions (coded fields at the Site File).
RESEARCH METHODS (Check all choices that apply; if needed write others at bottom)
formal archaeological survey       X past surveys search at FMSF       local library research       Sanborn maps         informal archaeological inspection       X past sites search at FMSF       non-local library research       subdivision maps         X Public Lands Survey (DEP)       FL Archives (Gray Building)       building permits       plat maps         tax records/property deeds       FL Photo Archives (Gray Building)       demolition permits       local newspaper files         X tax records only       occupant/owner interview       commercial permits       local newspaper files         interior inspection       neighbor interview       occupation permits       occupation permits         other methods (specify)
SURVEYOR'S EVALUATION OF SITE (Check one choice on each line)
Potentially eligible for local register? ves: name register at right individually eligible for National Register? ves in an insufficient information of the Name of local register if eligible: ves insufficient information of the Masonry Vernacular style found throughout Manatee County, and limited research revealed no significant historical associations. Therefore, MA1475 does not appear eligible for listing in the NRHP.
DOCUMENTATION (Photos, Plans, etc.)
Bibliographic References (Use Continuation Sheet, give FMSF Manuscript # if relevant) Manatee County Property Appraiser
Photographs (required) B&W print(s) at least 3x5, at least one main facade. Location of negatives & negative numbers <u>Archaeological Consultants</u> , Inc. Roll 1, photos 13-16.
RECORDER
Name (last name first)/Address/Phone/Fax/Email/Affiliation <u>Slovinac</u> , Trish and Tesa Norman Archaeological Consultants, Inc./ P.O. Box 5103, Sarasota, FL 34277-5103/(941)379-6206/(941)379-6216/ ACIFlorida@comcast.net
Remember: Use a Supplement for Site Forms or other continuation sheet for descriptions that do not fit in the spaces above.
REQUIRED: (1) USGS 7.5' MAP WITH STRUCTURE PINPOINTED IN RED (2) LARGE SCALE STREET OR PLAT MAP (3) PHOTO OF MAIN FACADE, PREFER B&W, AT LEAST 3x5

## HISTORICAL STRUCTURE FORM

## USGS MAP

Township 34 South, Range 19 East, Section 3 Parrish Fla. 1973




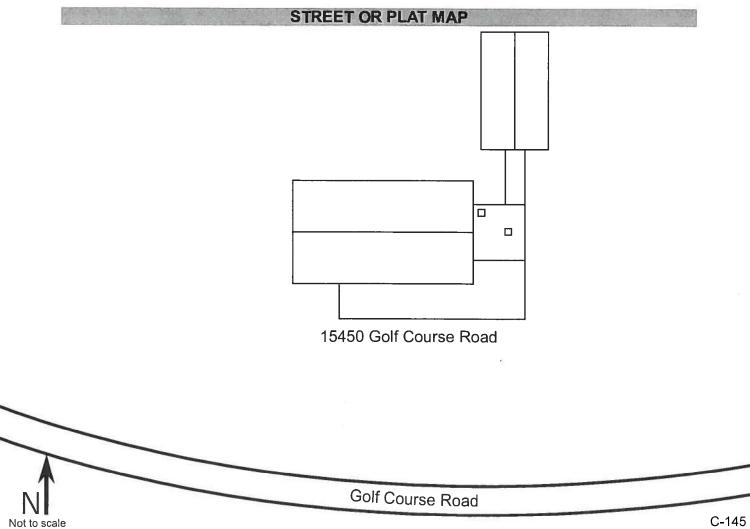
# Site #8 MA1475

# Page 3

# HISTORICAL STRUCTURE FORM







Page 1  Original Update (give site #)  Site Name(s) (address if none) 3250 Survey Upper Manatee River Road, I National Register Category (Please check one:		Recorder # 1-17 Field Date 9/27/06
	LOCATION & IDENTIFICATION	
City/Town (within 3 miles) Parrish County Manatee Subdivision name Ownership (Please check one): X privat	een Golf Course Road and Upper Manatee Riv In Current City I Tax Parcel #(s) 512200007 Block e-profit private-individual city co	ver Road on east Limits: y X n unknown Lot unty Native American Jeral foreign unknown
	MAPPING	
USGS 7.5' Map Name & Date <u>Rye</u> , Fla Township 34S <u>Range 19E</u> Sect Landgrant <u>Plat or other map (map's name, location)</u>	a. 1972, PI 1979 on <u>11</u> 14 section: NW SW UTM: Zone 16 X 17 Easti	SE X NE Irregular-name: ng 0364834 Northing 3047289
	DESCRIPTION	
2/2 SHS, metal, paired; 1/1 SHS, metal, Main Entrance (stylistic details) 9-light, Porches: #open 2 #closed #ir Porch roof type(s) shed; shed Exterior Ornament gable vents; cornerbo	3-panel wood swing door - west elevation cised Location(s) west elevation/entrance;	shingle dependent;
Interior Plan* unknown		
Ancillary Features (No., type of outbuildings; major shed to east; coop to east	t good X fair deteriorated ruinou A=All/nearly all) N commercial S residential landscape features. Use continuation sheet for descriptions of interior,	N institutional S undeveloped
Archaeological Remains *Consult Guide to H	storical Structure Forms for preferred descriptions	Check if Archaeological Form completed (coded fields at the Site File).
DHR USE ONLY***	*******************************	********DHR USE ONLY
NR DATE KEEPER-NR	ELIGIBILITY yes no IGIBILITY: yes no potentially elig. GNATION:	Date Insufficient info Date Date

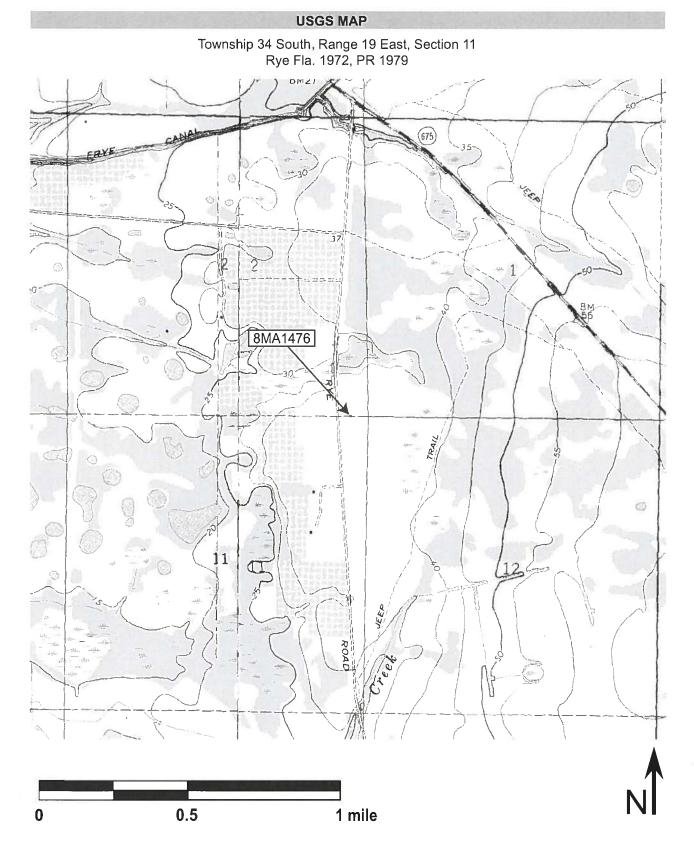
HR6E06308-96 Florida Master Site File/Division of Historical Resources/R.A. Gray Building/500 South Bronough Street, Tallahassee, FL 32399-0250 Phone (904) 487-2299/Suncom 277-2299/Fax (904) 921-0372/E-mail fmsfile@mail.dos.state.fl.us Computer File P:\FSF\DOCS\FORMS\SS\_FORM\_V3.0D0C

Page	2
------	---


# **HISTORICAL STRUCTURE FORM**

Consult Guide to Historical Structure Forms for detailed instructions


HISTORY
Construction date:       Exactly       (year)       Approximately 1945       (year)       Earlier than       (year)       Later than       (year)         Architect       (last name first):       unknown       Builder       (last name first):       Unknown       Original address         Moves:       yes       no       unknown       Dates       Original address         Alterations:       X yes       no       unknown       Dates ca. 1955;75;85       Nature*       repl. windows (awning); rep. windows (2/2 SHS); vinyl siding         Additions:       X yes       no       unknown       Dates ca. 1985       Nature*       south and east additions         Original Use*       (give date ranges)       private residence       Intermediate Uses*       (give date ranges)       private residence
Present Use* (give date ranges) private residence
Ownership History (especially original owner, dates, profession, etc.) Manatee Property Ltd (since 2005); Gilbert Charles Hine (1999 to 2005 Gilbert C. & Virginia C. Hine (1999); Gilbert C. Hine Sr. (1981 to 1999); Gilbert C. and Kathleen E. Hine (unk. to 1981)
*Consult Guide to Historical Structure Forms for preferred descriptions (coded fields at the Site File).
RESEARCH METHODS (Check all choices that apply, if needed write others at bottom)
formal archaeological survey       X past surveys search at FMSF       local library research       Sanborn maps         informal archaeological inspection       X past sites search at FMSF       non-local library research       subdivision maps         X Public Lands Survey (DEP)       FL Archives (Gray Building)       building permits       plat maps         tax records/property deeds       FL Photo Archives (Gray Building)       demolition permits       local newspaper files         X tax records only       occupant/owner interview       commercial permits       local newspaper files         interior inspection       neighbor interview       occupation permits       local newspaper files         other methods (specify)
SURVEYOR'S EVALUATION OF SITE (Check one choice on each line)
Potentially eligible for local register?       yes: name register at right       Ino       insufficient info       Name of local register if eligible:         Individually eligible for National Register?       yes       Ino       insufficient info         Potential contributor to Nat, Reg. district?       yes       Ino       insufficient info         Area(s) of Historical Significance       (See National Register Bulletin 15, p. 8 for categories: e.g. "architecture," "ethnic heritage," "community planning & development," etc.)         Community Planning and Development
Explanation of Evaluation (required, whether positive or not; limit to three lines; attach longer statement, if needed, on separate sheet) This is a typical example of the Frame Vernacular style found throughout Manatee County, and limited research revealed no significant historical associations. Furthermore, numerous alterations and additions have compromised its architectural integrity. Therefore, 8MA1476 does not appear eligible for listing in the NRHP.
DOCUMENTATION (Photos, Plans, etc.)
Bibliographic References (Use Continuation Sheet, give FMSF Manuscript # if relevant) Manatee County Property Appraiser
Photographs (required) B&W print(s) at least 3x5, at least one main facade. Location of negatives & negative numbers Archaeological Consultants, Inc. Roll 1, photos 17-19.
RECORDER
Name (last name first)/Address/Phone/Fax/Email/Affiliation Slovinac, Trish and Tesa Norman Archaeological Consultants, Inc./ P.O. Box 5103, Sarasota, FL 34277-5103/(941)379-6206/(941)379-6216/ ACIFlorida@comcast.net
Remember: Use a Supplement for Site Forms or other continuation sheet for descriptions that do not fit in the spaces above.
REQUIRED: (1) USGS 7.5' MAP WITH STRUCTURE PINPOINTED IN RED (2) LARGE SCALE STREET OR PLAT MAP (3) PHOTO OF MAIN FACADE, PREFER B&W, AT LEAST 3x5



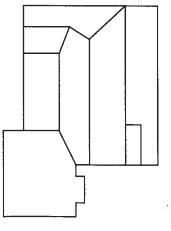
# PHOTOGRAPH



## STREET OR PLAT MAP











Not to scale

Page 1

X Original □Update (give site #)



## **HISTORICAL BRIDGE FORM** FLORIDA MASTER SITE FILE

Version 2.0 10/97

Site #8MA1477 \_\_\_\_\_ Recorder # 1-20 Field Date 09/27/06

Consult Guide to the Historical Bridge Form for detailed instructions

Form Date 10/09/06 \_\_\_\_ Multiple Listing IDHP only

Bridge Name(s) Rye Road Bridge	
Survey Name Upper Manatee River Road PD&E	
Route(s) Carried/Feature(s) Crossed Manatee River	

uitiple Listing [DHR only]	
FDOT Bridge # 134022	
FMSF Survey #	

## **LOCATION & IDENTIFICATION**

County Manatee _			Dorivato individual		ity limits: □yes X no	-
Ownership Type.				· · ·		
Name of Public Tra	act (e.g., park)					
N/E: Township	34S, Range	_19E, Section1	3_, 1⁄₄ section: □NW	X SW DSE DNE	E Irregular-name:	
				OSW OSE ONE		
USGS 7.5' Map (Pl	hotocopy OK; sho	w map name, pub. d	ate) Rye, Fla. 1972, F	1979		
Landgrant						
-						

## DESCRIPTION

#### GENERAL

Overall Bridge Des	ign* Beam/O	Girder				
Overall Condition	□excellent	X good	□fair	□poor	deteriorated	□ruinous
Style and Decorati	ve Details:	-				

#### SUPERSTRUCTURE:

Spans: Number2 Total Length(ft) _100'-6 1/2"
Main Span(s): Number1 Length(ft)89'-10 1/2" Width(ft)21'-6" Roadway width(ft)19'-0"
Main Span Type(s): (Designs*/Materials*)
Approach Span(s): Number_1 Length(ft)_10'-8" Width(ft)_36'-8" Roadway width(ft)_19'-0"
Approach Span Type(s): (Designs*/Materials*) Slab/Blacktop

Deck materials\* Concrete; blacktop \_\_\_\_\_\_

#### SUBSTRUCTURE:

Abutments (Materials*/Description): Backwall of concrete, good condition		
Piers (materials*/description): Bent with four piles, concrete, seven total	• • • •	

Alterations: Dates and Descriptions: metal guardrail, unknown date

Tender Station Description: none \_\_\_\_\_

	*Consult Guide to the Historical Br	idge For	m for p	referred descriptior	ns (coded fields at the	e Site File).	
	DHR USE ONLY testestestestestestestestestestestestest	OFFIC	IAL E	VALUATIONS *	Literestetete DHRU	SEONLY	
NR DATE	KEEPER-NR ELIGIBILITY:	□yes	□no	9/6.09(10-		Date _/_/	
	SHPO-NR ELIGIBILITY:	□yes	□no	Dpotentially elig.	□insufficient info.	Date/_/	
DELIGT DATE	LOOM DEMONIATION					D / / /	

DELIST DATE	LOCAL DE: Local offi	TION:			Date/_/
National Register Criteria for		 □b	□c	□d (See National Register Bulletin 15, p. 2)	

Florida Master Site File/Division of Historical Resources/R. A. Gray Building/500 South Bronough Street, Tallahassee, FL 32399-0250 Phone (850) 487-2299/ Suncom 277-2299/Fax (850) 921-0372/E-mail fmsfile@mail.dos.state.fl.us HR6E06510-97 Computer Document File \\CCF\_GRAY\DHRSHARE\FSF\DOCS\FORMS\BR2a\_97.doc

## HISTORICAL BRIDGE FORM

Consult Guide to the Historical Bridge Form for detailed instructions

#### **HISTORY OF BRIDGE**

Prior Fords, Ferries, or Bridges at this Location: unknown

Year(s) Built	1950	Still in use?	X yes	□no	□ restricted use (describe)
Bridge Use: ori	iginal and current v	vith dates (Sta	ndard d	lescripti	ons: auto, railway, pedestrian, fishing pier, abandoned)*
Auto (original a					

Ownership history: County Highway Agency Designers/Engineers: unknown Builders/Contractors: unknown Text of Plaque or Inscription (Write "None" if absent) none

Narrative History (How did the bridge come to be built? How was it financed, etc... If necessary, attach separate sheet)

\*Consult Guide to the Historical Bridge Form for preferred descriptions (coded fields at the Site File) **RESEARCH METHODS** (Check all choices that apply; if needed write others at bottom)

X FDOT database search HABS/HAER search X Past sites search at FMSF □ FL Archives (Gray Building) □ Other methods (specify) \_

- □ FL Photo Archives (Gray Building) X Past surveys search at FMSF Non-local library research □ Informant interview
- Local library research Local newspaper files □ Informal archaeological inspection Formal archaeological survey

X Public Lands Survey Records

## SURVEYOR'S EVALUATION OF BRIDGE (Check one choice on each of first 3 lines)

Potentially eligible for a local register?	Dyes: name register at right	Х по	□insufficient info.	Name of local register if eligible:
Individually eligible for National Register?	□yes	Х по	□insufficient info.	
	□yes		□insufficient info.	
Area(s) of historical significance (See National	Register Bulletin 15, p. 8 for cate	egories:	e.g. "architecture", "	ethnic heritage", "community planning & development", etc.)
Transportation; Engineering				

Explanation of Evaluation (required, whether significant or not; limit to three lines; attach longer statement, if needed, on separate sheet) This Beam/Girder bridge is an example of a common bridge style found throughout Manatee County, therefore, it is neither architecturally nor technologically significant. Thus, 8MA1477 does not appear eligible for listing in the NRHP.

### **DOCUMENTATION (Photos, Plans, etc.)**

Bibliographic References (Use Continuation Sheet, give FMSF Manuscript # if relevant) Jackson, Roy, ed. The Historic Highway Bridges of Florida. Tallahassee: EMO, FDOT, 1992. National Bridge Inventory Structures Inventory & Appraisal, on file at FDOT District Structures & Facilities Office

PHOTOGRAPH IS REQUIRED. B&W prints preferred, at least 3 x 5. Either a long lateral view or an aerial view of whole bridge is required. Also, closeups of main spans, approach spans, tender's house, machinery, and decoration are all appropriate. Historical prints are encouraged. Location of negatives/negative file nos. Archaeological Consultants, Inc, Sarasota; Roll 9/27/06, photos 20-25.


#### RECORDER


Name (last name first) / Address / Phone / Fax / Email / Affiliation Slovinac, Trish and Tesa Norman, Archaeological Consultants, Inc., \_\_\_8110 Blaikie Court, Suite A, Sarasota, FL 34240 \_\_\_\_

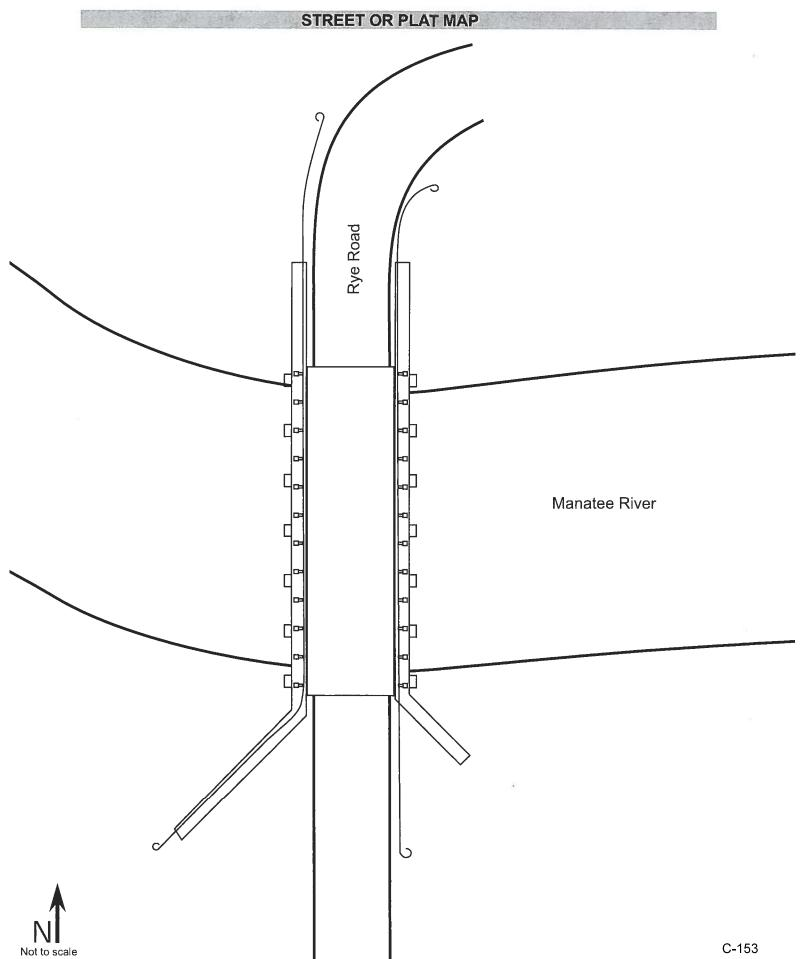
REQUIRED: (1) 7.5' USGS MAP; (2) B & W PHOTOS; ATTACH SUPPLEMENTARY SHEETS IF NEEDED.

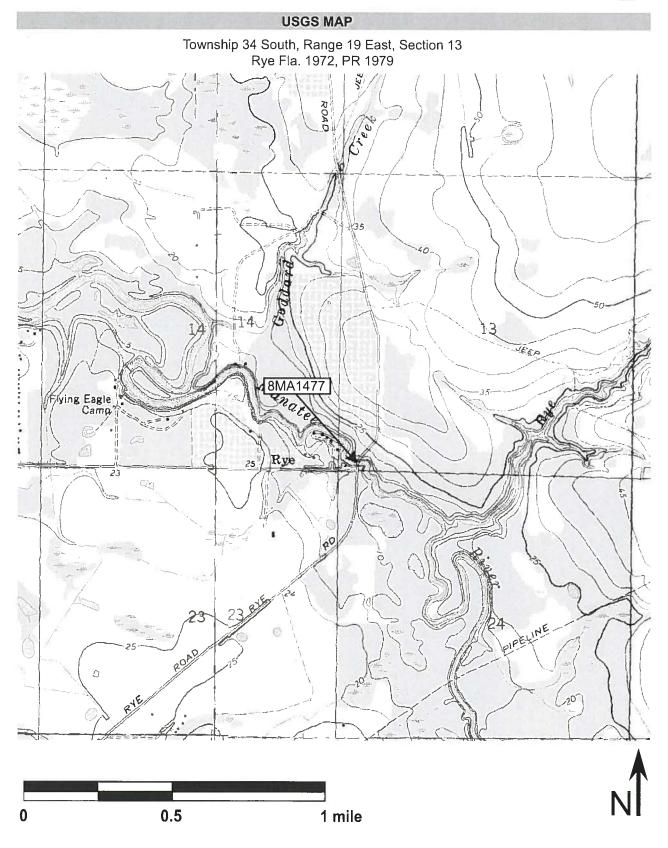
1.5.7

PHOTOGRAPHS











Bridge #134114 (previously #134022) looking north.



Bridge #134114 (previously #134022) looking northeast.

Florida Master Site	

Chimney Location(s)

# HISTORICAL STRUCTURE FORM Electronic Version 1,1.0

MAISZY Site #8-MA01599-Recorder # 478700008 Field Date 6/13/2008 Form Date 6/14/2008

First Site Form Recorded for this Site? <u>YES</u>	FormNo 200806 FormNo = Field Date (YYYVADA)
GENE	RAL INFORMATION
Site Name (address if none) Reed, Michael Todd	Multiple Listing (DHR only)
Other Names	>> Reed, Gayle Wyland
Survey or Project Name Manatee Co. Historical Struct	
National Register Category Building (s)	
LOCATI	ON & IDENTIFICATION
Address	
Street No. Direction Street Name	Street Type Direction Suffix
12125 US 301	Highway North
County Manatee Tax Parcel #(s) 4 Subdivision Name Ownership Private Individual Name of Public Tract (e.g., park) Route to (especially if no street address) Between Doris Rd.	Block Lot
USGS 7.5' Map Name Township: Range: Section: 1/4 sec Irregular Section Name: Landgrant UTM: Zone 17 Easting 359273 Northing 3050731	MAPPING Publication Date >> PARRISH; 1987 fion: >> 335; 19E; 327; Vague / Ilakaowa
Plat or Other Map (map's name, location)	
	DESCRIPTION
Style Frame Vernacular Other Style	
	erlor Plan
Number of Stories 1	
Structural System(s) >> Wood i	frame
Other Structural System(s)	
Foundation Type(s) >> Unknow	ATT.
Other Foundation Types	
Foundation Material(s) >> Unspec	cified
Other Foundation Material(s)	
Exterior Fabric(s) >>> Viny1 Other Exterior Fabric(s)	
Roof Type(s) >> Flat	
Other Roof Type(s) // ELAC	
Roof Material(s) >> Built-	-110
Other Roof Material(s)	
Coof Secondary Structure(s) (dormers etc) Other Roof Secondary Structure(s)	>> Not applicable
Number of Chimneys 0	
Chimney Material	
Other Chimney Material(s)	

# HISTORICAL STRUCTURE FORM

	tylistic detalls) Single door
Porches: flopen fit	losed #inclsed Location(s)
Porch Roof Types(s)	
Exterior Ornament Cloth	awning at entry
nterior Plan	Other Interior Plan
Condition Good	
Structure Surroundings	
Commercial:	Residential: MOSTly this category
institutional:	
Ancillary Features (Number /	ype of outbuildings, major landscape features)
Archaeological Remains (de	scribe):
f archaeological remains an	present, was an Archaeological Site Form completed?
	en added to the exterior walls.
	HISTORY
	HISTORI
Construction year <u>1940</u> Architect (last name first):	Unknown Builder (last name first): Unknown
Changes in Locations or Co	ditions
Type of Change	Year of Change Date Change Noted Description of Changes
>> Altered-not to	standbrds;;;;vinyl siding added, windows changed
Structure Use History	
	Year Use Started Year Use Ended >> Homeprivate;;
Use	
Use Other Structure Uses	
Other Structure Uses Ownership History (especial	y original owner, dates, profession, etc.) Maxwell Fiske 1931-1983; Jessie M. Cannon 1983; -2005; Michael Todd Reed 2005-current
Other Structure Uses Ownership History (especial Berbert Comer 1993	2005; Michael Todd Reed 2005-current
Other Structure Uses Ownership History (especial Rerbert Comer 1993:	2005; Michael Todd Reed 2005-current RESEARCH METHODS
Other Structure Uses Ownership History (especial Rerbert Comer 1993 Research Methods	2005; Michael Todd Reed 2005-current RESEARCH METHODS >> Examine local tax records
Other Structure Uses Ownership History (especial Rerbert Comer 1993	2005; Michael Todd Reed 2005-current           RESEARCH METHODS           >> Examine local tax records
Other Structure Uses Ownership History (especial Research Comer 1993 Research Methods Other research methods	2005; Michael Todd Reed 2005-current RESEARCH METHODS >> Examine local tax records ax records SURVEYOR'S EVALUATION OF SITE
Other Structure Uses Ownership History (especial Herbert Comer 1993 Research Methods	2005; Michael Todd Reed 2005-current          RESEARCH METHODS         > Examine local tax records         SURVEYOR'S EVALUATION OF SITE         Name of Local Register if Eligible Parrish Historic District         al Register?         YES         Name of Local Register if Eligible Parrish Historic District
Other Structure Uses Ownership History (especial Herbert Comer 1993 Research Methods Other research methods Ta Potentially Eligible for a Loca dividually Eligible for Nation	2005; Michael Todd Reed 2005-current         RESEARCH METHODS         >> Examine local tax records         SURVEYOR'S EVALUATION OF SITE         Name of Local Register if Eligible Parrish Historic District         al Register?       YES         No       No

# HISTORICAL STRUCTURE FORM

DOCUMENTATION (Photos, Plans, etc.)

Photographic Negatives or Other Collections Not Filed with FMSF, Including Field Notes, Plans, other Important Documents,

Document type:

Maintaining Organization:

File or Accession #:

Descriptive Information:

## RECORDER INFORMATION

Recorder Name (Last, First) Parks, John T.

Recorder Address / Phone 1609 Dr. Martin Luther King Jr. St. N. St. Petersburg, FL 33704 727-821-2986

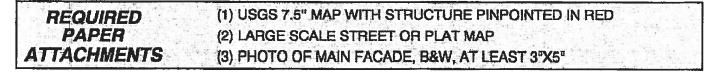
Recorder Affiliation

Other Affiliation Renker Eich Parks Architects, Inc.


Is a Text-Only Supplement File Attached (Surveyor Only)?

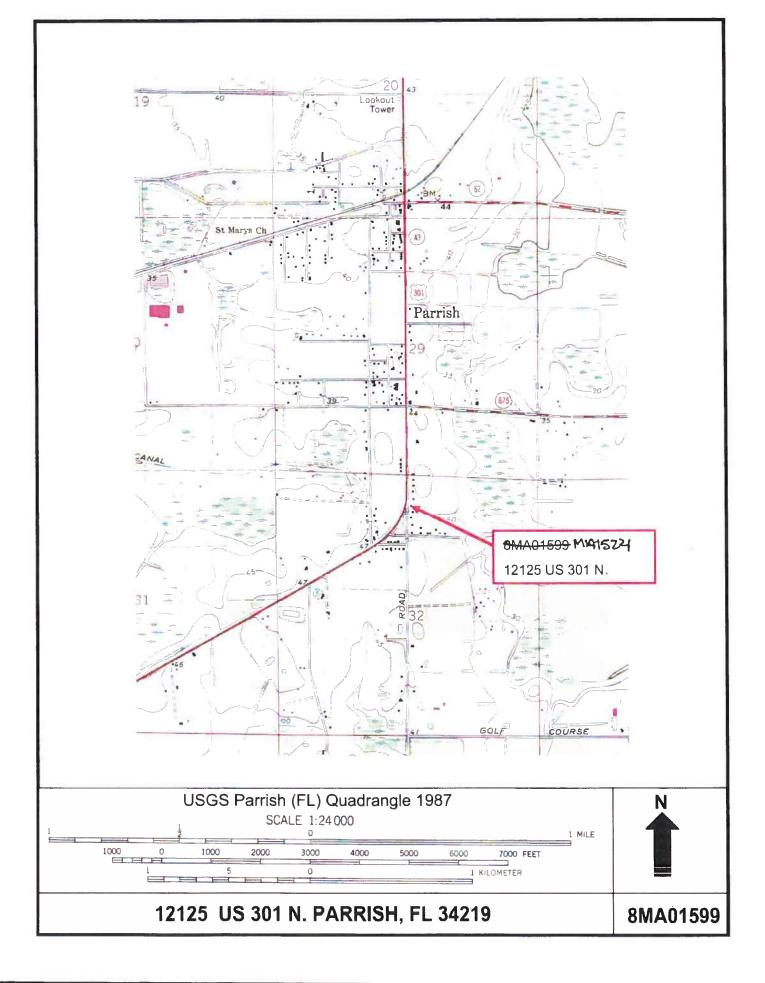
MASTER SITE FILE USE ONLY \*\*\*\*\*

Cultural Resource Type:	SS.	SHPO's Evaluation of Resource
Electronic Form Used:	the second s	Date
Form Type Code: Form Quality Ranking: Form Status Code:	NEW	
Supplement Information Status: Supplement File Status; Form Comments:	NO SUPPLEMENT FILE Computer Entry Date: 2	//5/2008
$\frac{1}{1+\frac{1}{2}} = \frac{1}{1+\frac{1}{2}} = \frac{1}{1+1$		



Page 3 of 3





**APPENDIX C: Preliminary Pond Ranking for the Rye Road APE** 

## PROPOSED POND RANKING FORT HAMER BRIDGE EIS MANATEE COUNTY, FLORIDA

#### **Executive Summary**

This proposed pond ranking reflects background research for 17 Proposed Pond Sites for the Rye Road APE of the Fort Hamer Bridge EIS. This research indicates that, at this preliminary stage, no pond site needs to be avoided because of the presence of significant cultural resources. No archaeological sites have been recorded previously within any of the 17 Proposed Pond Sites. Based on environmental characteristics, as well as results of archaeological surveys performed in the project vicinity, each proposed pond site was determined to have a high, moderate, or low potential for the occurrence of prehistoric or historic sites. Of the 17 proposed pond sites, eight are considered to have a moderate probability for the occurrence of archaeological site, and the remainder are considered to have a low potential. Systematic archaeological survey will be conducted to identify cultural resources in selected pond sites. No historic structures (50 years of age or older) are located within or immediately adjacent to the proposed pond sites.

#### <u>Results</u>

To assess the archaeological probability of the pond sites, the Soil Survey of Manatee County (USDA 1958, 1983), the Lorraine, Parrish, and Rye USGS quadrangle maps, and previous archaeological field surveys performed in the general pond areas (ACI 2001a, 2001b, 2004, 2006a, 2006b, 2010) were reviewed. Table 1 lists the proposed ponds with their assessed archaeological probabilities - Moderate Probability Zone (MPZ) and Low Probability Zone (LPZ).

Eight of the ponds are labeled as MPZ for the occurrence of prehistoric or historic archaeological sites based on soil drainage characteristics, proximity to fresh water, and the general elevation of the area, as well as their proximity to previously recorded archaeological sites or lack of sites despite previous archaeological survey. Although Proposed Pond Sites 7 and 10 are situated near natural drainages, they are located in general areas of previous archaeological survey, and, therefore, are considered to have moderate potential for sites as opposed to high potential. Proposed pond site 8 is located adjacent to a low-density historic surface scatter (8MA1344). However, subsurface testing in the site yielded negative results (ACI 2004). Thus, there were no high probability zones.

#### **Conclusions**

In summary, based on the initial research described above, it appears that the use of the twelve proposed pond sites will have no adverse effect on any known National Register of Historic Places (NRHP)-eligible cultural resources. Following the final selection of pond sites, ACI will conduct systematic subsurface archaeological testing and provide the results in a second technical memorandum. Perhaps one or more small artifact scatter type archaeological sites may be found. This type of site is rarely eligible for listing in the NRHP.

Pond Number	Soil Type	Soil Characteristics	Archaeological Potential*; Comments	
	•	Gulf Course Road	•	
1	EauGallie fine sand	Nearly level, poorly drained; on flatwoods	MPZ; No recorded cultural resources within or adjacent	
2	EauGallie fine sand	Nearly level, poorly drained; on flatwoods	LPZ; No recorded cultural resources within or adjacent	
3	EauGallie fine sand	Nearly level, poorly drained; on flatwoods	LPZ; No recorded cultural resources within or adjacent	
4	EauGallie fine sand	Nearly level, poorly drained; on flatwoods	LPZ; No recorded cultural resources within or adjacent	
5	EauGallie fine sand	Nearly level, poorly drained; on flatwoods	LPZ; No recorded cultural resources within or adjacent	
		Rye Road	•	
6	EauGallie fine sand	Nearly level, poorly drained; on flatwoods	MPZ; No recorded cultural resources within or adjacent	
7	EauGallie fine sand	Nearly level, poorly drained; on flatwoods	MPZ; No recorded cultural resources within or adjacent. Near Goddard Creek, but located in previously surveyed area with negative results in pond area (ACI 2001)	
	Cassia fine sand, moderately well-drained	Nearly level; moderately well drained; on ridges and knolls on the uplands		
8	Palmetto sand	Nearly level, poorly drained; on flatwoods	MPZ; Adjacent archaeological site 8MA1344. Located in previously surveyed area (ACI 2004)	
	Tavares fine sand, 0-5% slopes	Moderately well drained; on ridges and knolls		
9	EauGallie fine sand	Nearly level, poorly drained; on flatwoods	MPZ; No recorded cultural resources within or adjacent	
10	Nearly level, poorly		MPZ; No recorded cultural resources within or adjacent. Near natural drainage, but located in previously surveyed area (ACI 2006).	
	•	Golf Course Road to US 301	i	
8A	Floridana fine sand	Nearly level; very poorly drained; on flatwoods	LPZ; No recorded cultural resources within or adjacent	
9A	Palmetto sand	Nearly level; poorly drained; on flatwoods	LPZ; No recorded cultural resources within or adjacent	
9B	Palmetto sand	Nearly level; poorly drained; on flatwoods	LPZ; No recorded cultural resources within or adjacent	

 Table 1.
 Proposed Pond Ranking.

Pond Number	Soil Type	Soil Characteristics	Archaeological Potential*; Comments	
10A	Orlando fine sand, moderately wet	Nearly level; moderately well drained; on uploads	LPZ; No recorded cultural resources within or adjacent; located in previously surveyed area (ACI 2006, 2010)	
10B	Orlando fine sand, moderately wet	Nearly level; moderately well drained; on uploads	LPZ; No recorded cultural resources within or adjacent; located in previously surveyed area (ACI 2006, 2010)	
11	EauGallie fine sand	Nearly level, poorly drained; on flatwoods	MPZ; No recorded cultural resources	
	Wabasso fine sand	Nearly level, poorly drained; on flatwoods	within or adjacent	
12	EauGallie fine sand	Nearly level, poorly drained; on flatwoods	MPZ; No recorded cultural resources	
	Wabasso fine sand	Nearly level, poorly drained; on flatwoods	within or adjacent	

\*Proposed ponds ranked by Zones of Archaeological Probability: MPZ=Moderate Probability; LPZ=Low Probability; there were no zones of High Probability.

#### **References Cited**

Archaeological Consultants, Inc. (ACI)

- 2001a A Cultural Resources Assessment Survey Upper Manatee River Road from SR 64 to US 301, Manatee County, Florida. ACI, Sarasota.
- 2001b A Cultural Resources Assessment Survey River Chase Subdivision, Manatee County, Florida. ACI, Sarasota.
- 2004 Cultural Resource Assessment Survey Waters Edge, Florida. ACI, Sarasota.
- 2006a Cultural Resource Assessment Woodbridge Property, Florida. ACI, Sarasota.
- 2006b A Cultural Resources Assessment Survey US 301 (SR 43)/Fort Hamer Road Intersection Safety Improvement Project Development and Environmental (PD&E) Study, Manatee County, Florida. ACI, Sarasota.
- 2010 A Cultural Resources Assessment Survey Manatee County Intersection Improvements at US 301 (SR 43) and Fort Hamer Road, Manatee County, Florida. ACI, Sarasota.

## United States Department of Agriculture (USDA)

- 1958 Soil Survey of Manatee County, U.S. Government Printing Office, Washington, D.C.
- 1983 Soil Survey of Manatee County, U.S. Government Printing Office, Washington, D.C.

#### United States Geological Survey (USGS)

- 1972 Rye, Fla., Photorevised 1979.
- 1973 Lorraine, Fla., Photorevised 1987.
- 1973 Parrish, Fla., Photorevised 1987.

P1021A; Appendix C

**APPENDIX D: SHPO Letters** 

FLORIDA DEPARTMENT OF STATE Office of the Secretary Office of International Relations Division of Administrative Services Division of Corporations Division of Cultural Affairs



MEMBER OF THE FLORIDA CABINET Division of Library & Information Services Division of Historical Resources Ringling Museum of Art Division of Licensing Division of Elections

FLORIDA DEPARTMENT OF STATE Sandra B. Mortham Secretary of State DIVISION OF HISTORICAL RESOURCES

February 23, 1998

Mr. Richard W. Estabrook Janus Research P.O. Box 919 St. Petersburg, Florida 33731 In Reply Refer To: Frank J. Keel Historic Preservation Planner Project File No. 980853

RE: Cultural Resource Assessment Review Request Cultural Resource Assessment Survey for the Wading Bird Golf and Country Club Project Site in Manatee County, Florida February 1998

Dear Mr. Estabrook:

In accordance with the procedures contained in 36 C.F.R., Part 800 ("Protection of Historic Properties"), as well as with the provision contained in Chapter 1A-46, *Florida Administrative Code*, we have reviewed the results of the field survey for the referenced project and find them to be complete and sufficient.

We note that three previously unrecorded archaeological sites (8MA1003-1005), two two previously unrecorded historic structures (8MA1006 and 1007), and one previously recorded archaeological site, the Fort Hamer site (8MA315), were located and assessed during the course of this survey. Based on data obtained, archaeological sites 8MA1003-1005 and the historic structures were determined to be ineligible for listing in the National Register of Historic Places. We concur with this determination.

With regards to the Fort Hamer site, we have consulted with Henry Baker, Bureau of Archaeological Research and concur with your determination the site is potentially eligible for listing in the National Register and that significant portions of the is likely to occur in the project area. Therefore, it is the recommendation of this agency that the site being plotted on all project maps and avoided. If avoidance is not feasible, Phase II testing will need to be conducted in order to better assess site significance and to mitigate adverse project impacts. The final results of this testing would then need to be forwarded to this office to complete the review process.

Mr. Baker has conducted investigations at Fort Chokonikla, a similar site at the Paynes Creek State Historic Site. The results of the investigations and earlier investigations by James Miller can be obtained by contacting Henry Baker at (850) 487-2299.

#### DIRECTOR'S OFFICE

R.A. Gray Building • 500 South Bronough Street • Tallahassee, Florida 32399-0250 • (850) 488-1480 FAX: (850) 488-3353 • WWW Address http://www.dos. state.fl.us

 ARCHAEOLOGICAL RESEARCH (850) 487-2299 • FAX: 414-2207 HISTORIC PRESERVATION (850) 487-2333 • FAX: 922-0496

☐ HISTORICAL MUSEUMS (850) 488-1484 • FAX: 921-2503<sub>C-166</sub> Mr. Estabrook February 23, 1998 Page 2

If you have any questions concerning our comments, please do not hesitate to contact us. Your interest in protecting Florida's historic properties is appreciated.

Sincerely,

Laura R. Kammerer

George W. Percy, Director Division of Historical Resources and State Historic Preservation Officer

GWP/Kfk Enclosure (1)

C-167

FLORIDA DEPARTMENT OF STATE Office of the Secretary Office of International Relations **Division of Administrative Services** Division of Corporations Division of Cultural Affairs



MEMBER OF THE FLORIDA CABINET Division of Library & Information Services Division of Historical Resources **Ringling Museum of Art** Division of Licensing **Division of Elections** 

FLORIDA DEPARTMENT OF STATE Sandra B. Mortham Secretary of State DIVISION OF HISTORICAL RESOURCES

May 1, 1998

Mr. Richard W. Estabrook Janus Research P.O. Box 919 St. Petersburg, Florida 33731 In Reply Refer To: Frank J. Keel Historic Preservation Planner Project File No. 982638

RE: Cultural Resource Assessment Review Request Phase II Archaeological Investigations of the Fort Hamer Site (8MA315) in Manatee County, Florida. By Janus Research, April 1998.

Dear Mr. Estabrook:

In accordance with the procedures contained in 36 C.F.R., Part 800 ("Protection of Historic Properties"), as well as with the provision contained in Section 373.414, Florida Statutes and Chapter 1A-46, Florida Administrative Code, we have reviewed the results of the archaeological investigations for the referenced project and find them to be complete and sufficient.

We note that the additional archaeological investigations conducted at the Fort Hamer (8MA315) failed to produce evidence of subsurface features. We concur with your determination that the portion of the Fort Hamer site within the project area is not eligible for listing in the National Register. Therefore, it is the opinion of this office that the project area will have no effect on historic properties listed or eligible for listing in the National Register of Historic Places, or otherwise of historical or archaeological value.

If you have any questions concerning our comments, please do not hesitate to contact us. Your interest in protecting Florida's historic properties is appreciated.

Sincerely.

Laura a. Kammara George W. Percy, Director Division of Historical Resources

and

State Historic Preservation Officer

GWP/Kfk

DIRECTOR'S OFFICE

R.A. Gray Building • 500 South Bronough Street • Tallahassee, Florida 32399-0250 • (850) 488-1480 FAX: (850) 488-3353 • WWW Address http://www.dos. state.fl.us

ARCHAEOLOGICAL RESEARCH (850) 487-2299 • FAX: 414-2207

HISTORIC PRESERVATION (850) 487-2333 • FAX: 922-0496

HISTORICAL MUSEUMS

(850) 488-1484 • FAX: 921-2503

DIVISIONS OF FLORIDA DEPARTMENT OF STATE Office of the Secretary Office of International Relations Division of Elections Division of Corporations Division of Cultural Affairs Division of Historical Resources Division of Licensing Division of Licensing Division of Administrative Services



MEMBER OF HE FLORIDA CABINET State Board of Education Trustees of the Internal Improvement Trust Fund Administration Commission Florida Land and Water Adjudicatory Commission Siting Board Division of Bond Finance Department of Revenue Department of Law Enforcement Department of Highway Safety and Motor Vehicles Department of Veterana' Affairs

FLORIDA DEPARTMENT OF STATE Katherine Harris Secretary of State DIVISION OF HISTORICAL RESOURCES

Mr. James E. St. John U.S. Department of Transportation Federal Highway Administration, Florida Division 227 N. Bronough Street, Suite 2015 Tallahassee, Florida 32301

October 26, 2001

Re: DHR No. 2001-09120 / Additional Information Received October 26, 2001 A Cultural Resource Assessment Survey, Upper Manatee River Road from SR 64 to US 301, Manatee County, Florida

#### Dear Mr. St. John:

Our office has received the referenced project in accordance with Section 106 of the National Historic Preservation Act of 1966 (Public Law 89-665), as amended in 1992, and 36 C.F.R., Part 800: Protection of Historic Properties, Chapters 267, Florida Statutes, and implementing state regulations, for possible impact to historic properties listed, or eligible for listing, in the National Register of Historic Places, or otherwise of historical, architectural or archaeological value. The State Historic Preservation Officer is to advise and assist state and federal agencies when identifying historic properties, assessing effects upon them, and considering alternatives to avoid or minimize adverse effects.

Results of the survey indicate that 14 previously unrecorded historic buildings (8MA1213 – 8MA1226) and one previously recorded historic building (8MA763) were identified. In addition, the location of one previously recorded archaeological site (8MA315) was investigated. Previously recorded building 8MA763 has been determined ineligible for listing in the National Register of Historic Places. Due to extensive modifications and lack of significant historical association, none of the newly recorded historic buildings are considered eligible for listing in the National Register. Based on the information provided, this agency concurs with these determinations and finds the submitted report complete and sufficient.

Archaeological testing within the vicinity of site 8MA315 resulted in the recovery of a single military button that dates between 1837 and 1865. No subsurface features were identified. Although it is evident that nineteenth-century military activities took place in the vicinity, data recovered from this specific location are not indicative of a significant cultural resource (FMSF Survey #5270, DHR #1998-2638). However, due to the unique nature of this site, it is possible that standard archaeological sampling may have been unsuccessful in locating intact, discrete activity areas resultant from historic construction and habitation of the Fort Hamer compound. This project will impact the portion of 8MA315 located within the proposed right-of-way, unlike previous projects (DHR #1998-2638). Therefore, it is the opinion of this office that prior to any ground disturbing activities, controlled stripping supervised by a professional archaeologist should be conducted within the area recorded as site 8MA315. A report that describes the findings of this investigation must be forwarded to this office for review.

500 S. Bronough Street . Tallahassee, FL 32399-0250 . http://www.flheritage.com

Director's Office		© Archaeological Research		Preservation	Historical Museums
(850) 245-6300 • FAX: 245-6435		(850) 245-6444 • FAX: 245-6436		• FAX: 245-6437	(850) 245-6400 • FAX: 245-6433
<b>C Palm Beach Regional Office</b>		5t. Augustine Regional Office		Tampa Regional Office	
(561) 279-1475 • FAX: 279-1476		(904) 825-5045 • FAX: 825-5044		(813) 272-3843 • FAX: 272-2340	

¥.

Mr. St. John October 26, 2001 Page 2

.

If you have any questions concerning our comments, please contact Mary Beth Fitts, Historic Sites Specialist, at mbfitts@mail.dos.state.fl.us or (850) 245-6333. Your interest in protecting Florida's historic properties is appreciated.

Sincerely,

thand

Jane Snyder Matthews, Ph.D., Director, and State Historic Preservation Officer

Xc: Mr. Richard Combs, FDOT District 1 - EMO

TUYURE
RECEIVED
SEP 1 5 2004
BY:



FLORIDA DEPARTMENT OF STATE **Glenda E. Hood** Secretary of State DIVISION OF HISTORICAL RESOURCES

Ms. Marion Almy Archaeological Consultants, Inc. 8110 Blaikie Court, Suite A Sarasota, FL 34240 September 9, 2004

Re: DHR Project File No. 2004-7727 (2004-5812, 2004-5815)/ Received by DHR: August 9, 2004 *Cultural Resource Assessment Survey Waters Edge Development, Manatee County, Florida.* Southwest Florida Water Management District Application No.: 4402727.000, 44027141000

Dear Ms. Almy:

Our office received and reviewed the above referenced survey report in accordance with procedures outlined in Chapters 267 and 373 of the *Florida Statutes*, for possible adverse impact to historic properties listed or eligible for listing in the *National Register of Historic Places (NRHP)*, or otherwise of historical, architectural or archaeological value.

In March 2004, Archaeological Consultants, Inc. (ACI) conducted an archaeological and historical survey of the Waters Edge Development project area in Manatee County. Three previously unrecorded archaeological sites and one previously unrecorded historic cemetery were identified within the project area during the investigation.

The Waters Edge Historic Scatter site (8MA1344), a Late 19<sup>th</sup>–Early 20<sup>th</sup> Century surface artifact scatter, was identified within the project area. Due to low density, low diversity, low research potential and the lack of intact features or cultural strata, it is the opinion of ACI that 8MA1344 does not appear eligible for listing in the *NRHP*.

The Waters Edge Prehistoric site (8MA1345), a Middle-Archaic lithic scatter, was identified within the project area. Due to low density, low diversity, low research potential and the lack of intact features or cultural strata, it is the opinion of ACI that 8MA1345 does not appear eligible for listing in the *NRHP*.

The Waters Edge Multi-component site (8MA1346), a Late 19<sup>th</sup>–Early 20<sup>th</sup> Century surface artifact scatter and a prehistoric lithic scatter, was identified within the project area. Due to low density, low diversity, low research potential and the lack of intact features or cultural strata, it is the opinion of ACI that 8MA1346 does not appear eligible for listing in the *NRHP*.

The Rye Bridge Mound site (8MA715), a prehistoric mound, was previously recorded within the project area. Evidence of this site was not identified within the project area, therefore it is the opinion of ACI that the portion of 8MA715 located within the project area does not appear eligible for listing in the *NRHP*.

500 S. Bronough Street • Tallahassee, FL 32399-0250 • http://www.flheritage.com									
Director's Office (850) 245-6300 • FAX: 245-6435	Archaeological Research (850) 245-6444 • FAX: 245-6436		<b>Historic Preservation</b> (850) 245-6333 • FAX: 245-6437		Historical Museums (850) 245-6400 • FAX: 245-6433				
<b>Palm Beach Regional Office</b> (561) 279-1475 • FAX: 279-1476		<b>St. Augustine Regional Office</b> (904) 825-5045 • FAX: 825-5044		□ Tampa Regional Office (813) 272-3843 • FAX: 272-2340					

Ms. Almy September 9, 2004 Page 2

The Mitchellville Cemetery (8MA1343), a late 19<sup>th</sup> Century historic cemetery, was identified within the project area. Due to low research potential and deteriorated state, it is the opinion of ACI that 8MA1343 does not appear eligible for listing in the *NRHP*. ACI recommends that the legal boundaries be physically delineated by a fenced cemetery area within the Waters Edge development. ACI recommends no further investigation of the subject parcel.

It is the opinion of this office that should construction activities occur within 20 meters of the legal boundaries of 8MA1343, a professional archaeologist should monitor the construction activities since burials often occur outside boundaries of historic cemeteries.

Based on the information provided, our office concurs with these determinations and finds the submitted report complete and sufficient in accordance with Chapter 1A-46, *Florida Administrative Code*.

If you have any questions concerning our comments, please contact Ron Grayson, Historic Sites Specialist, by phone at (850) 245-6333, or by electronic mail at <u>rigrayson@dos.state.fl.us</u>. Your continued interest in protecting Florida's historic properties is appreciated.

Sincerely,

Lana h. Kammerer, Deputy SHPD

Frederick Gaske, Director, and State Historic Preservation Officer

Xc: BJ Jarvis - Director, Southwest Florida Water Management District



#### FLORIDA DEPARTMENT OF STATE Glenda E. Hood Secretary of State DIVISION OF HISTORICAL RESOURCES

Ms. Manu Chacko U.S. Department of Transportation Federal Highway Administration, Florida Division 545 John Knox Road, Suite 200 Tallahassee, FL 32303 July 19, 2005

RE: DHR Project File Number: 2005-3943
Received by DHR: April 18, 2005
Financial Project ID No.: 199668 1 22 01
Federal-aid Project No.: 8888 650 A
Project: Upper Manatee River PD&E Study, Manatee County, Florida.

Dear Ms. Chacko:

Our office received and reviewed the above referenced project in accordance with Section 106 of the *National Historic Preservation Act of 1966*, as amended, *36 CFR Part 800: Protection of Historic Properties*, and Chapter 267, *Florida Statutes*. It is the responsibility of the State Historic Preservation Officer to advise and assist, as appropriate, Federal and State agencies in carrying out their historic preservation responsibilities; to cooperate with Federal and State agencies to ensure that historic properties are taken into consideration at all levels of planning and development; and to consult with the appropriate Federal agencies in accordance with the *National Historic Preservation Act of 1966*, as amended, on Federal undertakings that may affect historic properties and the content and sufficiency of any plans developed to protect, manage, or to reduce or mitigate harm to such properties.

The submitted Cultural Resources Assessment Survey (CRAS) included extensive documentary research concerning the history of Fort Hamer and the Seminole emigration from this post. This was conducted in order to provide a thorough examination into the daily operations of the fort and its cultural and historical associations. Through these means, this study was successful in documenting the history of Fort Hamer.

500 S. Bronough Street • Tallahassee, FL 32399-0250 • http://www.flheritage.com

□ Director's Office □ Archaeological Research □ Historic Preservation □ Historica (850) 245-6300 • FAX: 245-6436 (850) 245-6436 (850) 245-6437 (850) 245-6437 (850) 245-6437 (850) 245-6400

□ Southeast Regional Office (954) 467-4990 • FAX: 467-4991 □ Northeast Regional Office (904) 825-5045 •FAX: 825-5044 ☐ Historical Museums (850) 245-6400 •FAX: 245-6433

□ Central Florida Regional Office (813) 272-3843 •FAX: 272-2340 Ms. Manu Chacko July 18, 2005 Page 2

Based on the information provided in the submitted CRAS, it is the opinion of the Federal Highway Administration (FHWA) that the proposed undertaking will have no effect on any historic properties within the project Area of Potential Effect (APE) listed, determined eligible, or potentially eligible for listing in the *National Register of Historic Places*. Our office concurs with this determination and finds the submitted report complete and sufficient.

However, in the event of fortuitous finds during project development (such as archaeological artifacts or features), it is the recommendation of our office that construction cease in the immediate area of the discovery until a qualified professional archaeologist can assess the significance of the discovery. If the finds are determined potentially significant, please contact our office immediately to continue consultation on this project.

If you have any questions concerning our comments, please contact Brian Yates, Compliance Review Archaeologist, by electronic mail *byates@dos.state.fl.us*, or at 850-245-6372.

Sincerely, Deputy SHPO for Auroug & Registration

Frederick P. Gaske, Director, and State Historic Preservation Officer

\*

XC: Dick Coombs, FDOT District One, EMO Gwen Pipkin, FDOT District One Marion Almy, Archaeological Consultants, Inc.

POG11 5



FLORIDA DEPARTMENT OF STATE Sue M. Cobb Secretary of State DIVISION OF HISTORICAL RESOURCES

AUG LY ZANG

A ANAGEMENT OFFICE

David C. Gibbs Federal Highway Administration 545 John Knox Road, Suite 200 Tallahassee, FL 32303

August 22, 2006

RE: DHR Project File Number: 2006-7231 Received by DHR: August 18, 2006 Financial Project ID Number: 198230-1-22-08 Project: A Cultural Resource Assessment Survey State US 301 (SR 43) Fort Hamer Road Intersection Safety Improvement Project Development and Environmental (PD&E) Study, Manatee County

Dear Mr. Gibbs:

Our office received and reviewed the above referenced project in accordance with Section 106 of the National Historic Preservation Act of 1966 as amended and 36 CFR Part 800: Protection of Historic Properties, and Chapter 267. Florida Statutes. It is the responsibility of the State Historic Preservation Officer to advise and assist, as appropriate. Federal and State agencies in carrying out their historic preservation responsibilities; to cooperate with Federal and State agencies to ensure that historic properties are taken into consideration at all levels of planning and development; and to consult with the appropriate Federal agencies in accordance with the National Historic Preservation Act of 1966, as amended, on Federal undertakings that may affect historic properties and the content and sufficiency of any plans developed to protect, manage, or to reduce or mitigate harm to such properties.

A cultural resource assessment survey has been conducted for the intersection improvement project. No previously recorded archaeological sites were identified. Sixty-nine shovel tests and ground observation did not locate any archaeological sites. Three historic resources (8MA763, 8MA1217, and 8MA1219) had been previously recorded. Three additional historic structures were recorded in this survey (8MA1468, 8MA1469, and 8MA1470). None of the previously or newly recorded historic resources were determined eligible for listing in the National Register of Historic Places (NRHP).

500 S. Bronough Street • Tallahassee, FL 32399-0250 • http://www.fiheritage.com

Director's Office C Archaeological Research 2 Historic Preservation D Historical Museums (850) 245-6300 • FAXI 245-6435 (850) 245-6444 • FAX: 245-6452 (850) 245-6333 • FAX: 245-6437 (850) 245-6400 + FAX: 245-6435 Palm Beach Regional Office 🗇 St. Augustine Regional Office 🗇 Tampa Regional Office (561) 279-1475 + FAX: 279-1476 (904) \$25-5045 + FAD: \$25-5044 (813) 272-3843 · FAX: 272-2340

C-175

Mr. David C. Gibbs Page 2 August 22, 2006

,

As a result, the Federal Highway Administration concluded that the project will have no affect on historic properties listed, or considered eligible for listing in the *NRHP*, or otherwise of historical or archaeological value. Based on the information provided, our office finds the submitted report complete and sufficient and concurs with this finding.

If you have any questions, please contact Duane Denfeld. Architectural Historian, Transportation Compliance Review Program, by email *dhdenfeld@dos.state.fl.us* or at 850-245-6430.

Sincerely.

eich P. Gale

Frederick P. Gaske, Director, and State Historic Preservation Officer

XC: Ms. Elizabeth Serdynski

**APPENDIX E: Survey Log** 

Page 1

Ent D (FMSF only)



# Survey Log Sheet

Survey # (FMSF only)

Florida Master Site File Version 4.1 1/07

Consult Guide to the Survey Log Sheet for detailed instructions.

Survey Project (name and project phase) Fort Hamer Bridge EIS, Phase I	
Report Title (exactly as on title page) Cultural Resource Assessment Survey, Fort Hamer Bridge EIS, Manate	2
County, Florida	
Report Authors (as on title page, last names first) 1. Almy, Marion 3. Lumang, Marielle	
Report Authors (as on title page, last names first)       1. Almy, Marion       3. Lumang, Marielle         2. Hutchinson, Lee       4.	
Publication Date (year) 2011 Total Number of Pages in Report (count text, figures, tables, not site forms) 78	
Publication Information (Give series, number in series, publisher and city. For article or chapter, cite page numbers. Use the style of American An	tiauitv.)
P1121A, ACI, Sarasota	
Supervisors of Fieldwork (even if same as author) Names Marion Almy	
Affiliation of Fieldworkers: Organization Archaeological Consultants Inc City Sarasota	
Key Words/Phrases (Don't use county name, or common words like archaeology, structure, survey, architecture, etc.)	
1. <u>Ft. Hamer</u> 3. 5. 7.	
1. Ft. Hamer       3.       5.       7.         2. Rye       4.       6.       8.	
Survey Sponsors (corporation, government unit, organization or person directly funding fieldwork)	
Name URS Corporation Organization	
Address/Phone/E-mail 7650 West Courtney Campbell Causeway, Tampa, FL 33607	
Recorder of Log Sheet         Lee Hutchinson         Date Log Sheet Completed         5-26-2	011
Is this survey or project a continuation of a previous project? 🖾 No 🗌 Yes: Previous survey #s (FMSF only)	
Mapping	
<b>Counties</b> (List each one in which field survey was done; attach additional sheet if necessary)	
1. Manatee 3. 5.	
2 6	
USGS 1:24,000 Map Names/Year of Latest Revision (attach additional sheet if necessary)	
1. Name     LORRAINE     Year     1973     4. Name     Year	
2. Name     PARRISH     Year     1973     5. Name     Year	
3. Name         RYE         Year         1972         6. Name         Year         Year	
Description of Survey Area	
	res
Number of Distinct Tracts or Areas Surveyed 6	
If Corridor (fill in one for each) Width:metersfeet Length:kilometers11.4_miles	

HR6E066R0107 Florida Master Site File, Division of Historical Resources, Gray Building, 500 South Bronough Street, Tallahassee, Florida 32399-0250 Phone 850:245-6440, FAX 850-245-6439, Email: SiteFile@dos.state.fl.us

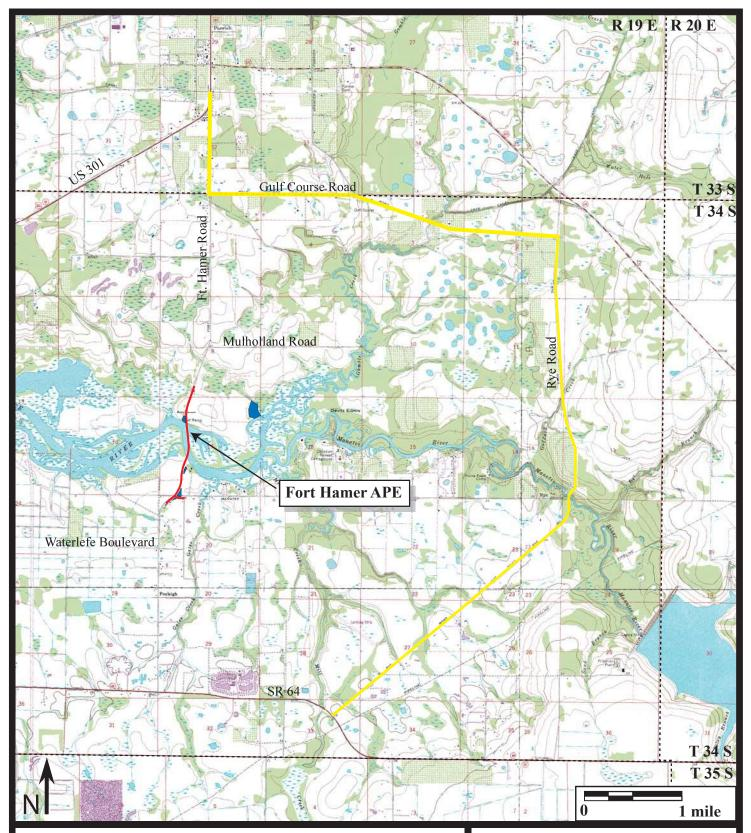
#### Page 2

# Survey Log Sheet

Survey #

Research and Field Methods					
Types of Survey (check all that apply):	⊠archaeological	architectural		al/archival	underwater
	□damage assessment	monitoring repo			
Scope/Intensity/Procedures This		ilation of re	eports for	the area	conducted since 2001
(2001-2011); scope, etc. w	as variable				
Preliminary Methods (check as many a	as annly to the project as a v	whole)			
	Stapping to the project as a Kibrary research- <i>local public</i>		local property or 1	ax records	🗵 other historic maps
	library special collection - <i>nor</i>		]newspaper files		Soils maps or data
	▼Public Lands Survey (maps at	t DEP) 🛛 🕨	literature search		🗙 windshield survey
Site File survey search	local informant(s)	E	Sanborn Insuranc	e maps	🗙 aerial photography
Dother (describe):					
Archaeological Methods (check as ma	any as annly to the project a	s a whole)			
Check here if <b>NO</b> archaeological metho		s a whole/			
surface collection, controlled	shovel test-o	ther screen size		block exc	avation (at least 2x2 m)
surface collection, <u>un</u> controlled	water screen	1		🗌 soil resist	ivity
Shovel test-1/4"screen	posthole test	ts		magnetor	
☐ shovel test-1/8″ screen ☐ shovel test 1/16″ screen	□ auger tests □ coring			□side scan □pedestria	
shovel test-unscreened		ion (at least 1x2 m)			n survey
Xother (describe): <u>ACI 2001, 2005</u>					
<u></u>	, 2000, 2007, 2010	5			
Historical/Architectural Methods (ch	neck as many as apply to the	e project as a whole	e)		
Check here if <b>NO</b> historical/architectura	al methods were used.				
building permits	demolition permits		neighbor interviev		subdivision maps
☐ commercial permits ☐ interior documentation	exposed ground inspected local property records		]occupant intervie ]occupation permit		□tax records □unknown
other (describe):		L		.5	
	Survey Results	cultural resou	irces recorde	d)	
Site Significance Evaluated? $\boxtimes Y$	es 🗆 No				
Count of Previously Recorded Sites	16	<b>C</b> ount of New	y Recorded Sit	tes	
Previously Recorded Site #'s with S	ite File Update Forms (List	t site #'s without "a	3″. Attach additio	nal pages if n	ecessary) <u>MA315, MA1216-1218;</u>
MA1220, MA1222-1226, MA1472, M	IA1474-MA1477, MA1524	1			
Newly Recorded Site #'s (Are all orig	inals and not updates? List s	site #'s without "8"	. Attach addition	al pages if neo	cessary.)
Site Forms Used: □Site File Pa	per Form 🛛 🖾 Site File	Electropic Poser	ding Form		
			any form		
***REQUIRED: ATTACH			ΙΟΤΟΓΟΡΥ		1.2/I 000 MAD/Q\***
REQUIRED. ATTACH	FLUT OF SUNVET			01 0303	1.24,000 WAF(3)
SHPO USE ONLY		HPO USE ONL	v		SHPO USE ONLY
				c 🗆 Contrac	
Origin of Report:		Compliance Re	eview: CRAT #		
Type of Document: Archaeological Survey Historical/Architectural Survey Marine Survey Cell Tower CRAS Monitoring Report					
	avation Report  Multi-Site				
	TG 0ther:				
Document Destination:		Plotability:			

HR6E066R0107 Florida Master Site File, Division of Historical Resources, Gray Building, 500 South Bronough Street, Tallahassee, Florida 32399-0250 Phone 850-245-6440, FAX 850-245-6439, Email: SiteFile@dos.state.fl.us



Environmental setting of the Fort Hamer Bridge EIS project. Townships 33 and 34 South, Range 19 East, (Parrish, Fla. 1973, PR 1987; Rye, Fla. 1972, PI 1979; Lorraine, Fla. 1973, PR 1987; Verna, Fla. 1973, PR 1979). The Fort Hamer corridor is shown in red, the Rye Road corridor is in yellow, and the pond sites and mitigation site are shown in blue.

CRAS Fort Hamer Bridge EIS Manatee County, Florida

# DEPARTMENT OF HOMELAND SECURITY U.S. COAST GUARD FINAL ENVIRONMENTAL IMPACT STATEMENT

FOR

PROPOSED NEW BRIDGE ACROSS THE MANATEE RIVER, MILE 15.0, AT PARRISH, MANATEE COUNTY, FLORIDA

# **APPENDIX D**

# WETLANDS EVALUATION REPORT

JANUARY 2014

# TABLE OF CONTENTS

# **Section**

# Page 1

1.0	INTRODUCTION	1-1
	1.1 Project Need	1-2
	1.2 Alternatives Considered	1-3
	1.3 Alternatives Recommended for Further Evaluation	1-4
	1.4 Preferred Alternative	1-5
2.0	EXISTING WETLANDS	2-1
	2.1 Methodology	2-1
	2.2 Soils	2-2
	2.2.1 Fort Hamer Alternative	2-2
	2.2.2 Soils within the Rye Road Alternative	2-3
	2.3 Wetland and Other Surface Water Features in the Study Areas	2-4
	2.3.1 Fort Hamer Alternative	2-4
	2.3.2 Rye Road Alternative	2-11
	2.4 Wetland and Other Surface Water Descriptions	2-20
	2.4.1 Fort Hamer Alternative	2-21
	2.4.2 Rye Road Alternative	2-28
3.0	POTENTIAL WETLAND AND OTHER SURFACE WATER IMPACTS	3-1
	3.1 Avoidance and Minimization of Wetland Impacts	3-1
	3.2 Analysis of Wetland Impacts	3-2
	3.2.1 Fort Hamer Alternative	3-2
	3.2.2 Rye Road Alternative	3-2
	3.3 Uniform Mitigation Assessment Method	3-4
4.0	ESSENTIAL FISH HABITAT	4-1
	4.1 Introduction	4-1
	4.2 Previous EFH Consultation	4-1
	4.3 Current EFH Coordination	4-1
	4.4 Existing EFH Resources	4-2
	4.5 Potential EFH Impacts	4-4
	4.5.1 Fort Hamer Alternative	4-4
	4.5.2 Rye Road Alternative	4-5
5.0	CONCEPTUAL MITIGATION	5-1
	5.1 Fort Hamer Alternative	5-3
	5.2 Rye Road Alternative	5-3
	5.3 Conceptual Mitigation Summary	5-4
6.0	WETLANDS PERMITTING AND COORDINATION	6-1
7.0	REFERENCES	7-1

i

# LIST OF APPENDICES

Appendix A NRCS Soil Types within the Fort Hamer Alternative

Appendix B NRCS Soil Types within the Rye Road Alternative

Appendix C Agency Correspondence

#### LIST OF TABLES

# <u>Table</u>

#### Page

1	Existing Soil Types within the Fort Hamer Alternative Study Area	2-2
2	Existing Soil Types within the Rye Road Alternative Study Area	2-3
3	Wetlands and Other Surface Waters within the Fort Hamer Alternative Study Area	2-10
4	Wetlands and Other Surface Waters within the Rye Road Alternative Study Area	2-20
5	Wetlands and Other Surface Waters within the Fort Hamer Alternative Construction	
	Limits	2-21
6	Wetlands and Other Surface Waters within the Rye Road Alternative Construction	
	Limits	2-44
7	Permanent Wetland Impact Summary – Fort Hamer Alternative	3-3
8	Permanent Wetland Impact Summary – Rye Road Alternative	3-5
9	Representative UMAM Scores for Wetlands (for Fill/Shade Impacts)	3-7
10	Representative UMAM Scores for Wetlands (for Secondary Impacts)	3-9
11	UMAM Summary for Fill/Shade Wetland Impacts	3-10
12	UMAM Summary for Fort Hamer Alternative Secondary Wetland Impacts	3-12
13	Total Wetland Impacts and UMAM Functional Loss	3-12
14	Gulf of Mexico Essential Fish Habitat – Managed Species Potential Occurrence	
	within the Fort Hamer Alternative Study Area	4-3
15	EFH Impact Summary – Fort Hamer Alternative	4-5

ii

# LIST OF FIGURES

Figure		<u>Page</u>
1	Location Map – Fort Hamer and Rye Road Alternatives	1-2
2	Fort Hamer Alternative Conceptual Plan View of Bridge and Approaches	1-6
3	Fort Hamer Alternative Typical Sections	1-7
4	Rye Road Alternative Typical Sections	1-8
5	Wetlands and Other Surface Waters within the Fort Hamer Alternative Study Area	2-5
6	Wetlands and Other Surface Waters within the Rye Road Alternative Study Area	2-12
7	Wetlands and Other Surface Waters within the Fort Hamer Alternative Construction	
	Limits	2-22
8	Wetlands and Other Surface Waters within the Rye Road Alternative Construction	
	Limits	2-29
9	Conceptual Mitigation Areas Fort Hamer Alternative	5-2

# Section 1.0 INTRODUCTION

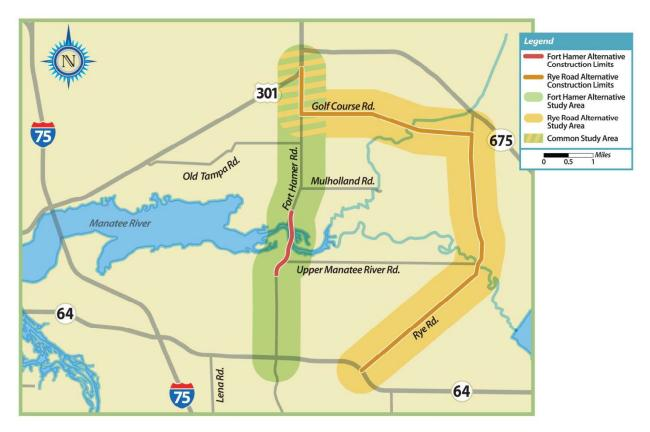
Manatee County (the County) has prepared a Final Environmental Impact Statement (FEIS), in conjunction with the United States Coast Guard (USCG), to document a study of proposed improvements to north/south traffic movements in eastern Manatee County, Florida and to evaluate the potential impacts associated with those improvements. The objective of this transportation study is to identify the type, conceptual design, and location of improvements necessary to provide additional capacity for the projected north/south travel demand. The FEIS has been developed to satisfy the requirements of the *National Environmental Policy Act of 1969* (NEPA) and other related federal and state laws, rules, and regulations that apply to the Proposed Action.

For the purpose of the FEIS, two build alternatives are being evaluated. **Figure 1** shows the location, study areas, and construction limits of these alternatives. The study area of each alternative is defined as the area contained within a 0.5-mile buffer of the centerline. The two build alternatives are described below.

- Fort Hamer Alternative This build alternative consists of a new two-lane bridge crossing the Manatee River connecting the existing two-lane Upper Manatee River Road with the existing two-lane Fort Hamer Road. The construction limits of this alternative begin just north of the main entrance of the Waterlefe subdivision and terminate on the north side of the Manatee River approximately 2,000 feet south of Mulholland Drive, a total of approximately 1.4 miles. The study area for this alternative extends south to State Road (SR) 64 and north to U.S. Highway (US) 301 because of the increased traffic between these points that would result from this alternative.
- **Rye Road Alternative** This build alternative consists of a new two-lane crossing the Manatee River adjacent to the existing Rye Road Bridge and the expansion of Rye Road from two to four lanes from SR 64 north to Golf Course Road, Golf Course Road from two to four lanes from Rye Road to Fort Hamer Road, and Fort Hamer Road from two to four lanes from Golf Course Road to US 301, a total of 10.2 miles.

The purpose of this Wetlands Evaluation Report (WER) is to document and describe existing wetland and surface water habitats found within the study area for each build alternative and to assess the potential wetland and surface water impacts associated with each build alternative.

FIGURE 1 LOCATION MAP – FORT HAMER AND RYE ROAD ALTERNATIVES



# 1.1 **PROJECT NEED**

Manatee County is proposing to add additional travel lanes across the Manatee River in eastern Manatee County. The purpose of the Proposed Action is to improve regional mobility by providing an alternative north/south transportation route between high-growth areas of Manatee County located east of Interstate 75 (I-75) and separated by the Manatee River. Studies have shown that there is a strong demand for multiple crossings over this waterway to alleviate the traffic burden on I-75. Several specific factors demonstrate the need for the Proposed Action, including:

- Accommodate existing and projected growth in eastern Manatee County,
- Improve the Level of Service (LOS) of the local roadway network,
- Improve emergency response times, and
- Improve evacuation capacity across the Manatee River.

The current river crossings located at I-75 and Rye Road create a circuitous route in eastern Manatee County that increases travel time/distance, reduces LOS, increases emergency response times, and are at capacity for evacuation scenarios.

# 1.2 ALTERNATIVES CONSIDERED

The Proposed Action is intended to service the demand for two additional lanes of capacity across the Manatee River east of I-75 and the other elements of the Purpose and Need statement noted in Chapter 1 of the FEIS. East of I-75, opportunities exist where existing roadways can be connected with a new crossing (Fort Hamer Alternative) or an existing bridge and roadway can be expanded (Rye Road Alternative). Other alternatives were considered preliminarily, but were discounted due to their obvious impacts to the natural and human environment or failure to meet the project's Purpose and Need.

For example, new crossing locations between I-75 and Fort Hamer Road would require not only a new crossing of the Manatee River, but miles of new roadway traversing established and growing residential developments, thus, displacing hundreds of residents. Natural environment impacts in this area were also obviously greater than those utilizing existing transportation corridors. A crossing location between Fort Hamer Road and Rye Road had similar issues related to residential developments, but substantially greater natural environment impacts due to the curvilinear nature of this section of the Manatee River, width of the 100-year floodplain, and habitats found along the river. For these reasons, alternatives that either did not utilize or expand existing transportation corridors were considered to be unreasonable and were not carried forward in the DEIS for further analysis.

Within the Fort Hamer Alternative, three bridge concept alternatives were evaluated:

- Bascule Concept
  - Single leaf bascule (moveable) bridge with a 10-foot vertical clearance
- Mid-Level Fixed Concept

   Fixed span bridge with a 26-foot vertical clearance
- High-Level Fixed Concept
  - Fixed span bridge with a 40-foot vertical clearance

A vessel survey was conducted during the Memorial Day weekend 1999 to determine vessel type, size, and usage along this portion of the Manatee River. At the time it was determined that a vertical clearance (air draft) of 26 feet would accommodate all vessels in this portion of the Manatee River. These results were presented to the USCG and a vertical clearance of 26 feet was found acceptable.

Due to the length of time since that survey was conducted, a second vessel survey was conducted in spring 2011. All property owners with water access between Fort Hamer Road and Rye Road were identified using the Manatee County Property Appraisers Office database and mailed a questionnaire. Based on the response of that survey, three respondents noted they had vessels that exceeded 26 feet in height. A subsequent field review in December 2011 indicated that one of these vessels (a small sailboat) was sunk in place at the owner's dock. The second vessel consisted of a houseboat with a flagpole that exceeded 26 feet in height; however, it was noted that the houseboat required less than 26 feet vertical clearance if the flagpole was lowered. The third vessel was a sailboat with a permanently mounted mast exceeding 26 feet in height. The results of both vessel surveys are provided in Appendix A of the FEIS.

Based on the estimated total lifetime cost (construction, maintenance, and operations) of the Bascule Bridge Concept (\$106,142,880 - \$111,083,600) and the very low number of vessels needing unlimited vertical clearance, it was recommended the Bascule Bridge Concept for the Fort Hamer Alternative be eliminated for further consideration.

The bridge height is the basis for the controversy related to the Waterlefe subdivision located immediately southwest of the proposed Fort Hamer Alternative crossing. The High-Level Fixed Bridge would increase the vertical clearance to 40 feet and be contradictory to the issues raised by that community. Additionally, because of the estimated total lifetime cost (construction, maintenance, and operations) of the High-Level Fixed Bridge Concept (\$14,906,580 - \$26,016,350) and the very low number of vessels needing a 40-foot vertical clearance, it was recommended the High-Level Fixed Bridge Concept for the Fort Hamer Alternative be eliminated for further consideration.

# 1.3 ALTERNATIVES RECOMMENDED FOR FURTHER EVALUATION

As a result of the preliminary evaluation of alternatives discussed above, it was determined that three alternatives would be considered "reasonable" for further, detailed analysis and evaluation in the DEIS:

- No-Build Alternative,
- Fort Hamer Alternative, and
- Rye Road Alternative.

The No-Build Alternative does not include any road capacity improvements other than the road safety improvements and scheduled maintenance already funded to be constructed in the Manatee County Capital Improvement Program (CIP), or improvements provided by private nongovernment entities, such as developers. For comparative purposes, the No-Build Alternative was retained and evaluated against the two build alternatives throughout the EIS process. The results of the No-Build Alternative analyses are presented in Chapter 2 of the FEIS. This WER only addresses the two build alternatives.

The Fort Hamer Alternative consists of a new two-lane bridge crossing the Manatee River connecting the existing two-lane Upper Manatee River Road with the existing two-lane Fort Hamer Road. The construction limits of this alternative extend from just north of the main entrance of the Waterlefe subdivision to the north side of the Manatee River, a total of approximately 1.4 miles. The length of the proposed bridge is approximately 2,570 feet. A conceptual plan view of the bridge, bridge approaches, and stormwater/floodplain features are shown on **Figure 2**. The proposed roadway and bridge typical sections for the Fort Hamer Alternative are shown in **Figure 3**.

The Rye Road Alternative consists of a new two-lane, 350-foot-long bridge crossing the Manatee River parallel to the existing Rye Road Bridge. To accommodate the two new lanes over the river, this alternative also includes the expansion of Rye Road from two to four lanes from SR 64 north to Golf Course Road, Golf Course Road from two to four lanes from Rye Road to Fort Hamer Road, and Fort Hamer Road from two to four lanes from Golf Course Road to US 301, a total of approximately 10.2 miles. Unlike the Fort Hamer Alternative, conceptual locations of the stormwater/floodplain compensation ponds have not been developed for the Rye Road Alternative since this alternative has not been advanced to preliminary designs. The proposed roadway and bridge typical sections for the Rye Road Alternative are shown in **Figure 4**.

# 1.4 PREFERRED ALTERNATIVE

The analysis presented in Chapter 2 of the FEIS resulted in the determination that the No-Build Alternative does not meet the stated Purpose and Need. The analysis further showed the Rye Road Alternative only minimally improves the local roadway network LOS and only minimally accommodates planned and approved growth in the area. The Rye Road Alternative does not improve emergency response times. As described in Section 3.0 of this WER, a greater area of wetlands would be impacted by construction of the new bridge for the Fort Hamer Alternative than would be impacted by the Rye Road Alternative. After consideration of each alternative's ability to meet the stated Purpose and Need and the social, cultural, natural environment, and physical impacts of the No-Build Alternative and the two build alternatives, **the Fort Hamer Alternative has been selected as the preferred alternative**.



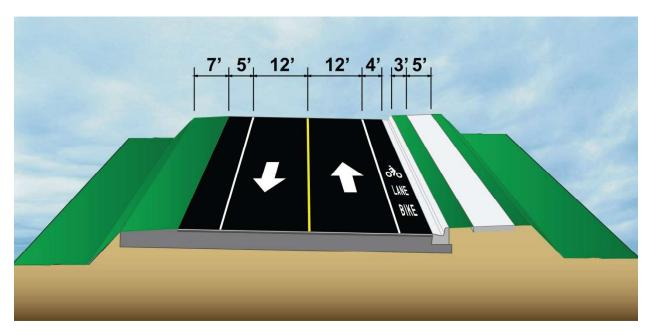
FIGURE 2 FORT HAMER ALTERNATIVE CONCEPTUAL PLAN VIEW OF BRIDGE AND APPROACHES

Proposed New Crossing of the Manatee River Wetlands Evaluation Report

1-6

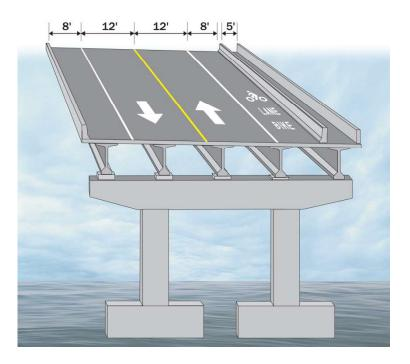
W:\12009385\_Fort Hamer Bridge\FEIS\508 Files\Word Files\Appendix D.docx/03/25/14

FIGURE 3 FORT HAMER ALTERNATIVE TYPICAL SECTIONS



#### **ROADWAY TYPICAL SECTION**

#### **BRIDGE TYPICAL SECTION**

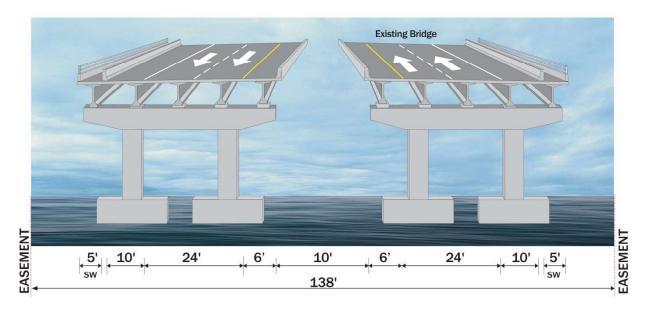


#### FIGURE 4 RYE ROAD ALTERNATIVE TYPICAL SECTIONS

# $M_{p} = \frac{16' + 4'_{p} + 24' + 24'_{p} + \frac{22'_{p} + 24'_{p} + 4'_{p} + 16'_{p}}{110'_{p}}$

#### **ROADWAY TYPICAL SECTION**

#### **BRIDGE TYPICAL SECTION**



Pursuant to Executive Order 11990 entitled *Protection of Wetlands*, federal actions should avoid, to the extent possible, the long- and short-term adverse impacts associated with the destruction or modification of wetlands and avoid direct or indirect support of new construction in wetlands wherever there is a practicable alternative. In accordance with this order, an assessment of wetlands and other surface waters, which may be affected by one or both of the build alternatives, has been undertaken.

Wetlands are defined by the U.S. Army Corps of Engineers (USACE) (Federal Register, 1982) and the U.S. Environmental Protection Agency (EPA) (Federal Register, 1980) as:

"Those areas that are inundated or saturated by surface water or ground water at a frequency and duration sufficient to support, and that under normal circumstances do support, a prevalence of vegetation typically adapted for life in saturated soil conditions. Wetlands generally include swamps, marshes, bog, and similar areas."

This section provides a summary discussion of the surface waters, including wetlands, found within the study areas of each alternative. This section also describes the existing conditions and potential impacts related to Essential Fish Habitat (EFH).

# 2.1 METHODOLOGY

Prior to field visits, the following information was reviewed to characterize habitat features and land use patterns within the study area of each alternative:

- U.S. Geological Survey (USGS) 7.5 minute Topographical Quadrangle Map, Parrish, FL, 1973 (Photo revised 1987) (USGS, 1987), Rye, FL (USGS, 1979), and Lorraine, FL (USGS, 2009);
- Southwest Florida Water Management District (SWFWMD) Florida Land Use, Cover and Forms Classification System (FLUCFCS) GIS Database (SWFWMD, 2009);
- Florida Department of Transportation (FDOT), *Florida Land Use, Cover and Forms Classification System Handbook* 3<sup>rd</sup> Edition (FDOT, 1999);
- U.S. Department of Agriculture (USDA), Natural Resource Conservation Service (NRCS), *Soil Survey of Manatee County, Florida* (NRCS, 2010);
- Florida Association of Professional Soil Scientists, *Hydric Soils of Florida Handbook*, 4<sup>th</sup> Edition (Hurt, 2007);
- High resolution orthorectified color aerial imagery (FDOT, 2011); and

• U.S. Fish and Wildlife Service (FWS), Classification of Wetlands and Deepwater Habitats of the United States (Cowardin, *et al.*, 1979).

In April and May 2010, environmental scientists familiar with Florida natural communities conducted field reviews of the study areas for each of the two build alternatives. The purpose of the reviews was to verify and refine preliminary wetland boundaries and classification codes established through literature reviews and photo-interpretation. During field reviews, the vegetative community and land use types within the study areas were visually inspected to verify approximate boundaries and dominant vegetation. Exotic plant infestations and any other disturbances, such as soil subsidence, canals, power lines, etc. were noted. Wetland and surface water boundaries noted in the field were approximated on aerials and the resulting files uploaded into a geographic information system (GIS) system for subsequent map production. Field activities also included identifying wildlife and signs of wildlife usage at each wetland and adjacent upland habitat.

All wetlands within the limits of both alternatives were classified using the FLUCFCS (FDOT, 1999; SWFWMD, 2009) and the FWS *Classification of Wetlands and Deepwater Habitats of the United States* (Cowardin, *et. al.*, 1979). Wetland boundaries within each alternative were approximated using Chapter 62-340, F.A.C., *Delineation of the Landward Extent of Wetlands and Surface Waters*, and the criteria found within the USACE (2010) *Regional Supplement to the USACE Wetlands Delineation Manual: Atlantic and Gulf Coastal Plain Region* (Version 2.0) (ERDC/EL TR-10-20).

Formal wetland boundary delineations and surveys would be conducted as part of the state and federal permit application process.

# 2.2 SOILS

# 2.2.1 FORT HAMER ALTERNATIVE

Based on the *Soil Survey of Manatee County, Florida* (NRCS, 2010) 16 soil types are reported within the Fort Hamer Alternative Study Area (see **Figures A1 through A5** in **Appendix A**). **Table 1** provides the approximate acreage of each soil type in the Fort Hamer Alternative Study Area.

Soil Type	Area (acres)	Percent of Study Area
4 – Bradenton fine sand	33.30	0.8
6 – Broward variant fine sand	7.08	0.2
7 – Canova, Anclote, and Okeelanta soils	227.65	5.2
11 – Cassia fine sand	145.65	3.4
13 – Chobee loamy fine sand	5.37	0.1
16 – Delray complex	64.71	1.5
17 – Delray-EauGallie Complex	16.49	0.4
20 – EauGallie fine sand	2,717.45	62.5
24 – Felda-Wabasso association, frequently flooded	77.37	1.8

 TABLE 1

 EXISTING SOIL TYPES WITHIN THE FORT HAMER ALTERNATIVE STUDY AREA

Continued on next page

# TABLE 1 (CONTINUED)EXISTING SOIL TYPES WITHIN THE FORT HAMER ALTERNATIVE STUDY AREA

Soil Type	Area (acres)	Percent of Study Area
25 – Floridana fine sand	65.56	1.5
26 – Floridana-Immokalee-Okeelanta association	207.10	4.8
34 – Okeelanta muck, tidal	189.98	4.4
36 – Orlando fine sand, moderately wet	90.72	2.1
38 – Palmetto sand	70.73	1.6
39 – Parkwood variant complex	19.04	0.4
48 – Wabasso fine sand	295.15	6.8
99 – Water	113.91	2.6
Total	4,347.24	100.0

Note: Numbers may not add due to rounding

#### 2.2.2 SOILS WITHIN THE RYE ROAD ALTERNATIVE

Based on the *Soil Survey of Manatee County, Florida* (NRCS, 2010), 28 soil types are reported within the Rye Road Alternative Study Area (see **Figures B1 through B8** in **Appendix B**). **Table 2** provides the approximate acreage of each soil type in the Rye Road Alternative Study Area.

Soil Type	Area (acres)	Percent of Study Area
3 – Braden fine sand	45.99	0.6
4 – Bradenton fine sand	15.68	0.2
7 – Canova, Anclote, and Okeelanta soils	371.73	5.0
10 - Canaveral sand, organic substratum	0.60	0.0
11 – Cassia fine sand	286.10	3.8
12 – Cassia fine sand, moderately well drained	56.38	0.8
13 – Chobee loamy fine sand	11.25	0.2
16 – Delray complex	84.14	1.1
17 – Delray-EauGallie Complex	58.92	0.8
18 – Delray-Pomona complex	5.68	0.1
19 – Duette fine sand, 0 to 5 percent slopes	62.73	0.8
20 – EauGallie fine sand	4,177.33	56.2
22 – Felda fine sand	15.87	0.2
23 – Felda-Palmetto complex	7.53	0.1
24 – Felda-Wabasso association, frequently flooded	307.70	4.1
25 – Floridana fine sand	176.03	2.4
26 – Floridana-Immokalee-Okeelanta association	320.92	4.3
30 – Myakka fine sand, 0 to 2 percent slopes	567.35	7.6
35 – Ona fine sand, orstein substratum	44.57	0.6

 TABLE 2

 EXISTING SOIL TYPES WITHIN THE RYE ROAD ALTERNATIVE STUDY AREA

Continued on next page

Soil Type	Area (acres)	Percent of Study Area
36 – Orlando fine sand, moderately wet	90.13	1.2
37 – Orsino fine sand, o to 5 percent slopes	12.68	0.2
38 – Palmetto sand	136.13	1.8
42 – Pomello fine sand, o to 2 percent slopes	42.27	0.6
43 – St. Johns fine sand, o to 2 percent slopes	0.60	0.0
44 – St. Johns-Myakka complex	74.76	1.0
45 – Tavares fine sand, 0 to 5 percent slopes	16.21	0.2
48 – Wabasso fine sand	394.65	5.3
54 – Zolfo fine sand, 0 to 2 percent slopes	13.87	0.2
99 – Water	34.02	0.5
Total	7,431.82	100.0

# TABLE 2 (CONTINUED)EXISTING SOIL TYPES WITHIN THE RYE ROAD ALTERNATIVE STUDY AREA

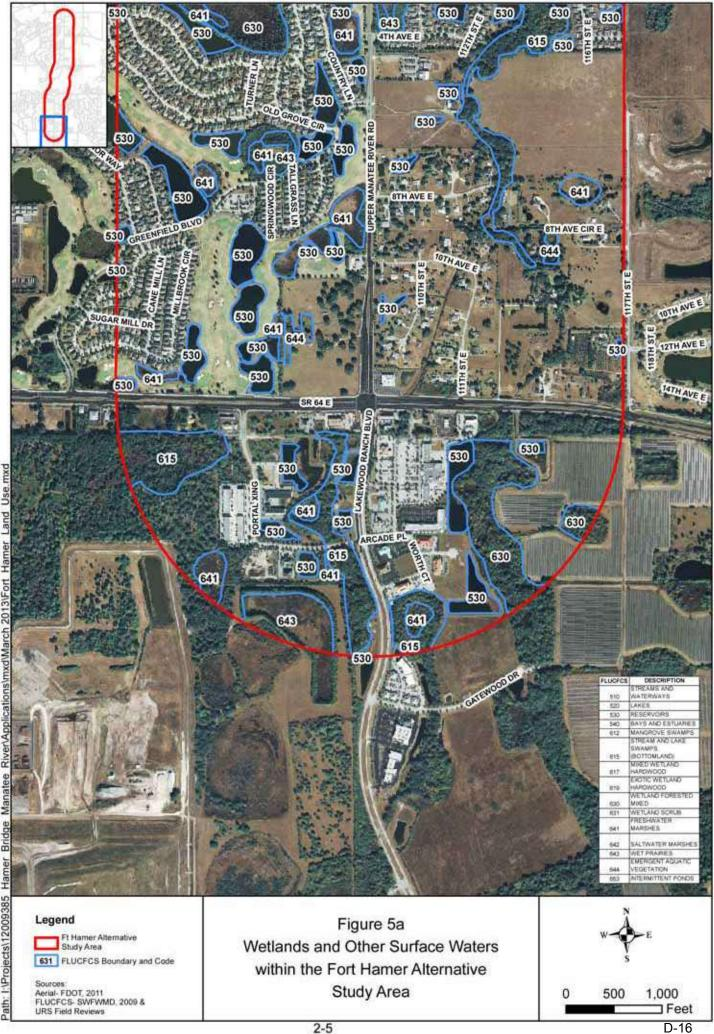
Note: Numbers may not add due to rounding.

# 2.3 WETLAND AND OTHER SURFACE WATER FEATURES IN THE STUDY AREAS

# 2.3.1 FORT HAMER ALTERNATIVE

**Figures 5a through 5e** show the wetland and other surface water types present within the Fort Hamer Alternative Study Area. The Fort Hamer Alternative is laterally bisected by the Manatee River, which flows east to west at this location. Within the study area, the Manatee River has a relatively slow current and is tidally influenced. The mean high water and mean low water elevations of the river at the Fort Hamer Park boat ramp at the southern terminus of Fort Hamer Road are +0.53 feet and -1.21 feet NAVD 88 (North American Vertical Datum), respectively. Large expanses of black needlerush (*Juncus roemerianus*) dominated salt marsh occur on both sides of the main channel. These marshes are interspersed with long, narrow depositional formations supporting mangroves, stream swamp, and mixed wetland forested habitats.

Within the study area, natural wetland systems north of the river include a large freshwater marsh on the west side of Fort Hamer Road and a large stream swamp east of Fort Hamer Road. The freshwater marsh is ringed by a narrow band of mixed wetland hardwoods which in turn are surrounded by residential developments and stormwater ponds. These wetlands drain south through the large freshwater marsh and eventually to the Manatee River via a small creek located along the western boundary of Fort Hamer Park. The stream swamp east of Fort Hamer Road is bordered by a residential development to the north and vacant land (former agricultural fields) to the south. This swamp drains east to Gamble Creek, a large tributary to the Manatee River.

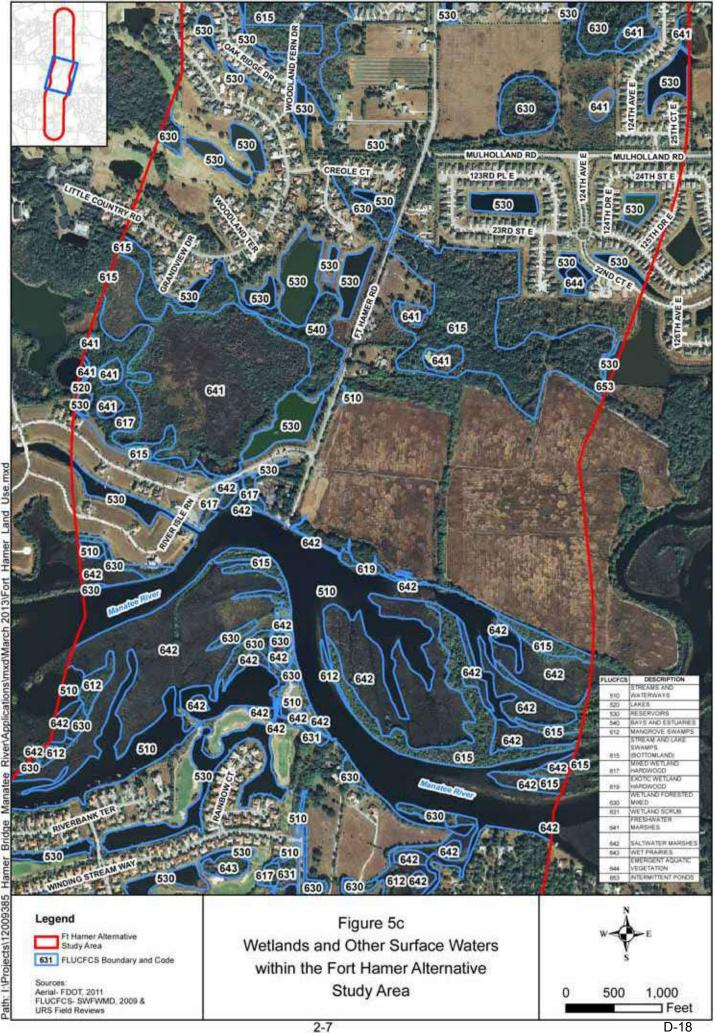


Use mxd Hamer River/Applications/mxd/March 2013/Fort Path: I:\Projects\12009385 Hamer Bridge Manatee

D-16



2-6



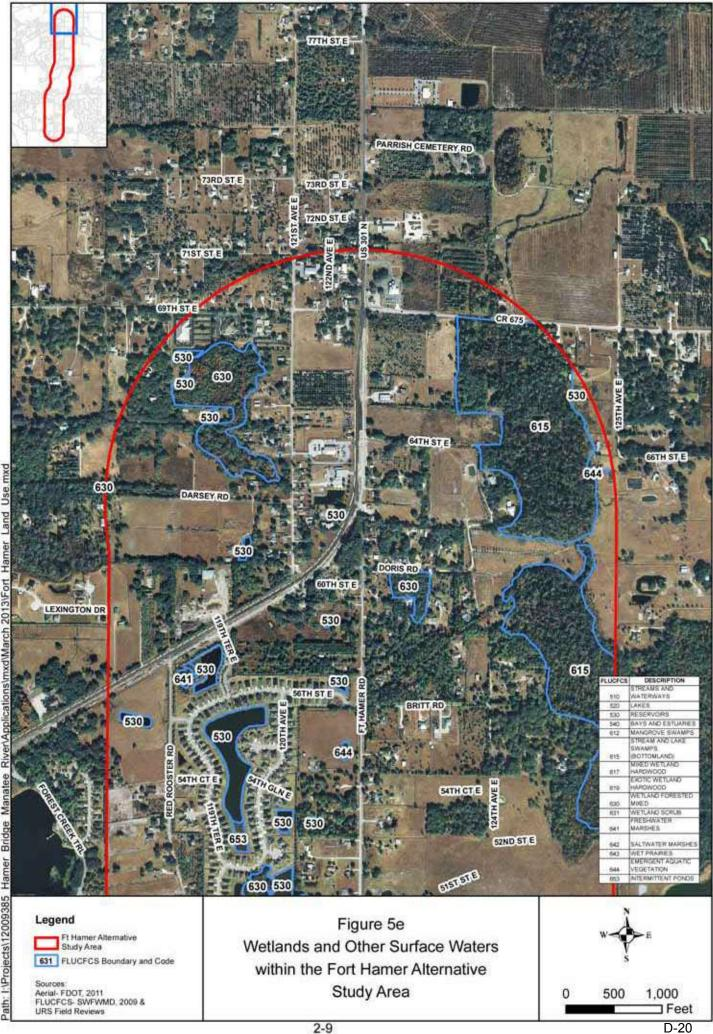
River/Applications/mxd/March 2013/Fort Hamer Land Use.mxd Path: I:\Projects\12009385

D-18



Path: I:\Projects\12009385 Hamer

D-19





Few natural wetland systems remain on the south side of the Manatee River within the study area. Narrow mixed forested wetlands that drain to the Manatee River are located within the Waterlefe subdivision adjacent to the river and in a low-density residential area on both sides of Upper Manatee River Road. Several other small, isolated wetlands are scattered throughout the study area south of the river. Numerous excavated stormwater ponds and golf course ponds are located throughout the western half of the study area on both sides of the river.

**Table 3** lists the wetlands and surface waters located within the study area. All wetlands and other surface waters combined account for 25.7 percent of the Fort Hamer Alternative Study Area.

Surface Water Type	FLUCFCS Classification <sup>1</sup>	FWS Classification <sup>2</sup>	Description	Acres in Study Area	Total Acres	Percent of Study Area
Freshwater Lakes and Reservoirs	530	POWHx	Ponds, Reservoirs (includes stormwater ponds)	228.8		
			Total Freshwater Lakes and	Reservoirs	228.8	5.3
Drainage Ditches	510	PEM2Jx	Upland-cut Drainage Ditches	17.5		
			Total Freshwat	ter Ditches	17.5	0.4
	615	PFO1P	Stream and Lake Swamps (Bottomland)	272.7		
	617	PFO1C	Mixed Wetland Hardwoods	17.0		
	619	PFO3Y	Exotic Wetland Hardwoods	1.1		
Freshwater	630	PFO6/7E	Wetland Forested Mixed	176.0		
Wetlands	631	PSS1C	Wetland Shrub	1.7		
	641	PEM1E	Freshwater Marshes	121.8		
	643	PEM2B	Wet Prairies	21.6		
	644	PEM1H	Emergent Aquatic Vegetation	9.6		
			Total Freshwater	r Wetlands	621.5	14.3
Estuarine Streams	510	E1UB2L/ E1UB2N	Streams and Waterways (including rivers)	123.5		
			Total Estuarir	ne Streams	123.5	2.8
	612	E2SS3N	Mangrove Swamps	11.7		
Estuarine	631	E2SS3A	Wetland Scrub	0.6		
Wetlands	642	E2EM1N/ E2EM1P	Saltwater Marshes	113.2		
Total Estuarine Wetlands					125.5	2.9
Total Surface Waters					1,116.8	25.7
Total Uplands					3,230.7	74.3
	Total Land Use, Forms, and Vegetative Cover					100.0

#### TABLE 3 WETLANDS AND OTHER SURFACE WATERS WITHIN THE FORT HAMER ALTERNATIVE STUDY AREA

<sup>1</sup> FDOT, 1999.

<sup>2</sup> Cowardin, *et al.*, 1979.

# 2.3.2 RYE ROAD ALTERNATIVE

**Figures 6a through 6h** show the wetland and other surface water types present within the Rye Road Alternative Study Area. Rye Road crosses the Manatee River immediately north of its intersection with Upper Manatee River Road. At this location the river is relatively narrow (approximately 73 feet wide) and shallow with a moderately swift current. Streams and lake swamps (bottomland) surround each side of this river crossing and consist predominately of red maple (*Acer rubrum*), sweetbay (*Magnolia virginiana*), laurel oak (*Quercus laurifolia*), swamp dogwood (*Cornus foemina*), water oak (*Quercus nigra*), pop ash (*Fraxinus caroliniana*), and cabbage palm (*Sabal palmetto*).

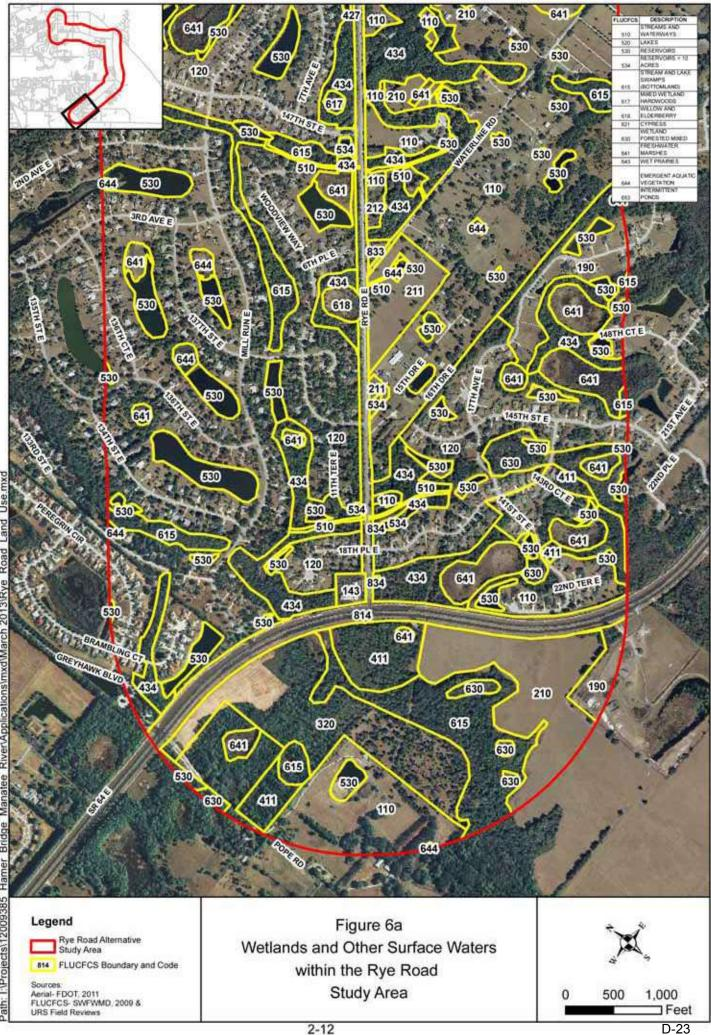
Golf Course Road crosses Gamble Creek approximately 900 feet east of Jim Davis Road. Gamble Creek flows north to south into the Manatee River. At this crossing, this channelized stream has a moderately swift current and shallow water depth. Adjacent land use types consist of abandoned citrus groves, improved pasture, and upland live oak forests.

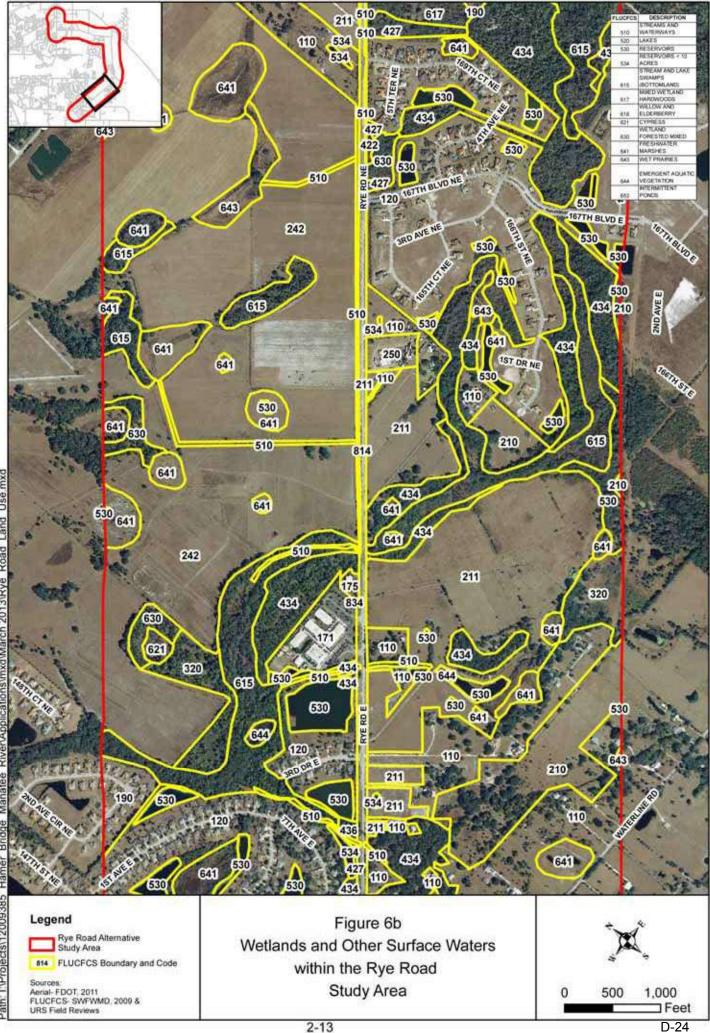
Natural wetland systems within the Rye Road Alternative Study Area include several channelized creeks surrounded by forested wetlands which, in turn, are bordered by residential areas or agricultural fields. Dominant vegetation within these forested wetlands consists of red maple, laurel oak, cabbage palm, and sweetbay. All eventually flow to the Manatee River either directly or via connected creeks.

In the southern portion of the Rye Road Alternative Study Area, isolated freshwater marshes are dominated by torpedo grass (*Panicum repens*), pickerelweed (*Pontederia cordata*), and primrose willow (*Ludwigia peruviana*).

Throughout the Rye Road Alternative Study Area, several isolated reservoirs are present that serve as either livestock ponds, stormwater management facilities for residential subdivisions/golf courses, or have been excavated by private landowners.

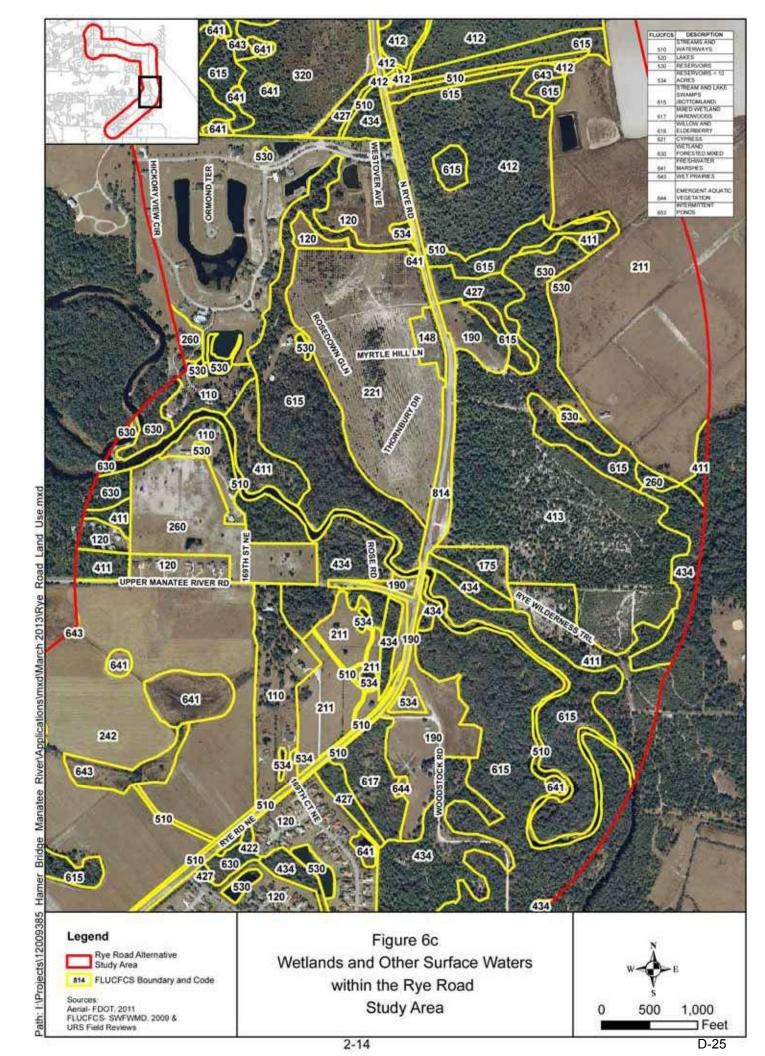
**Table 4** lists the wetlands and other surface waters located within the Rye Road Alternative Study Area. Freshwater wetlands and streams, including the Manatee River and Gamble Creek, account for approximately 17.3 percent of the study area. Freshwater lakes, reservoirs, and drainage ditches make up an additional 2.9 percent of the Rye Road study area.



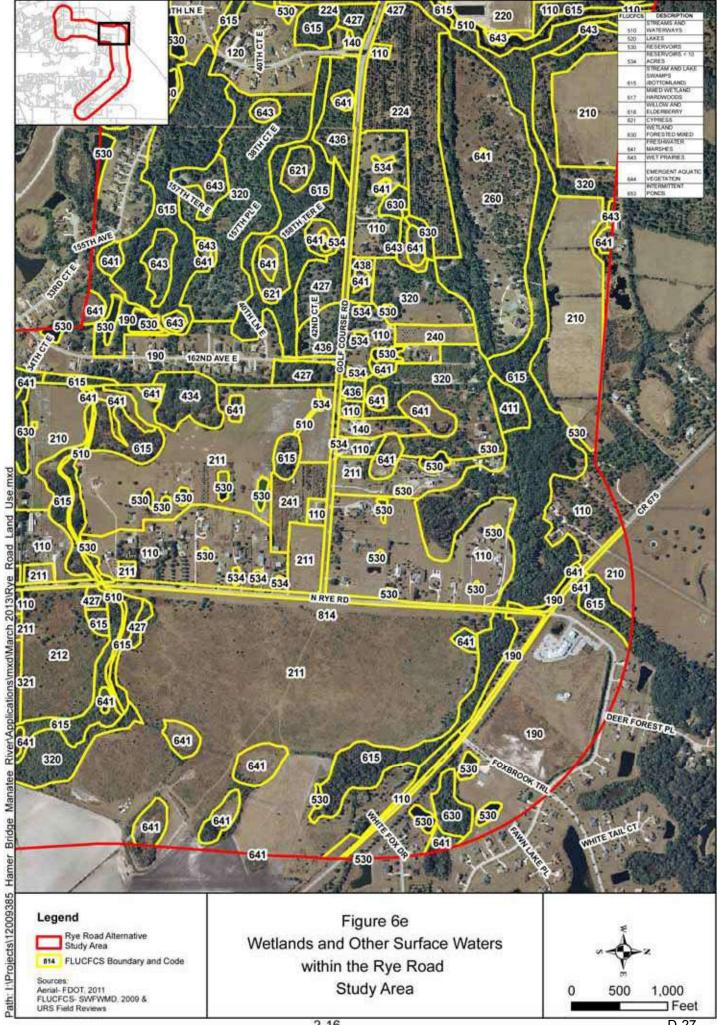


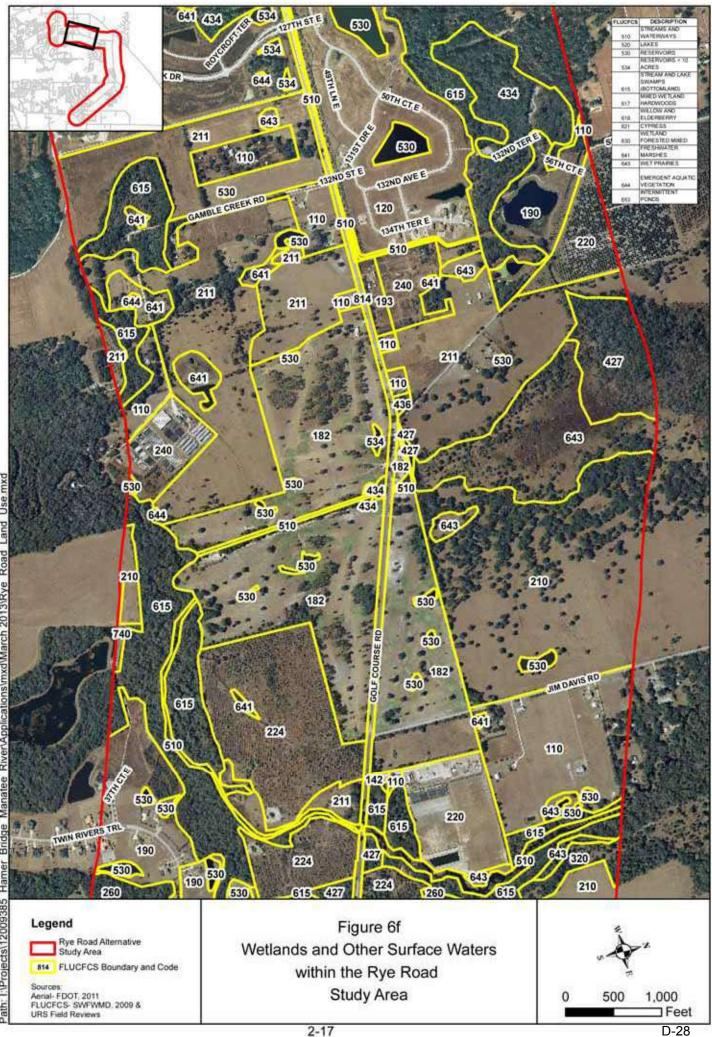
cations/mxd/March 2013/Rye Road Land Use.mxd RiverA Manatee Brida Hamer Path: I:\Projects\12009385

D-24



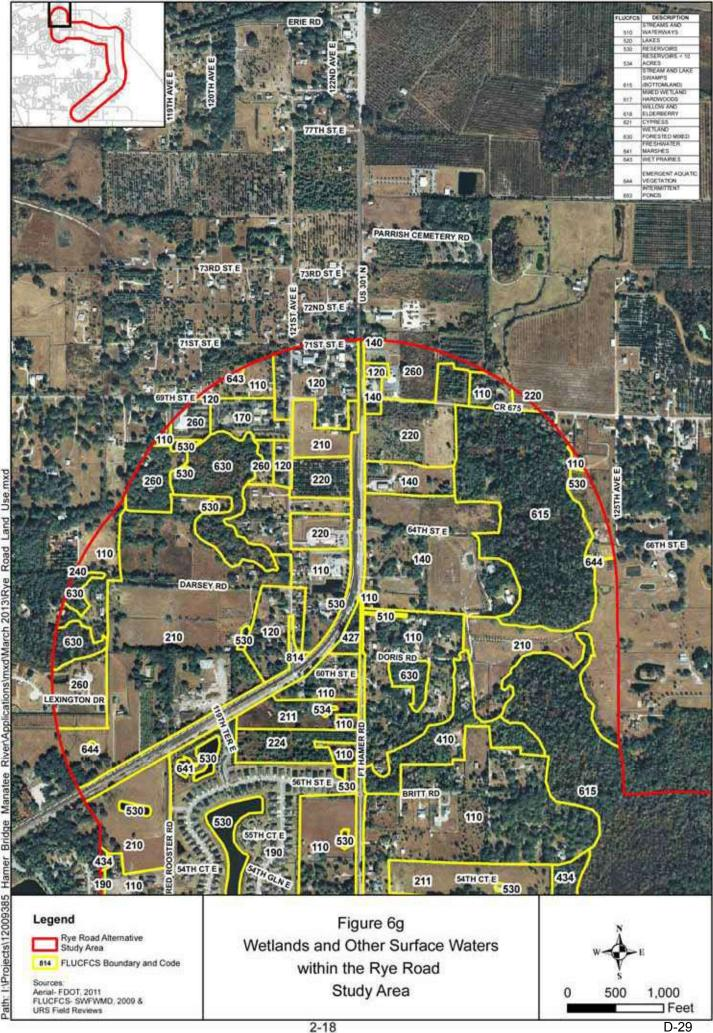






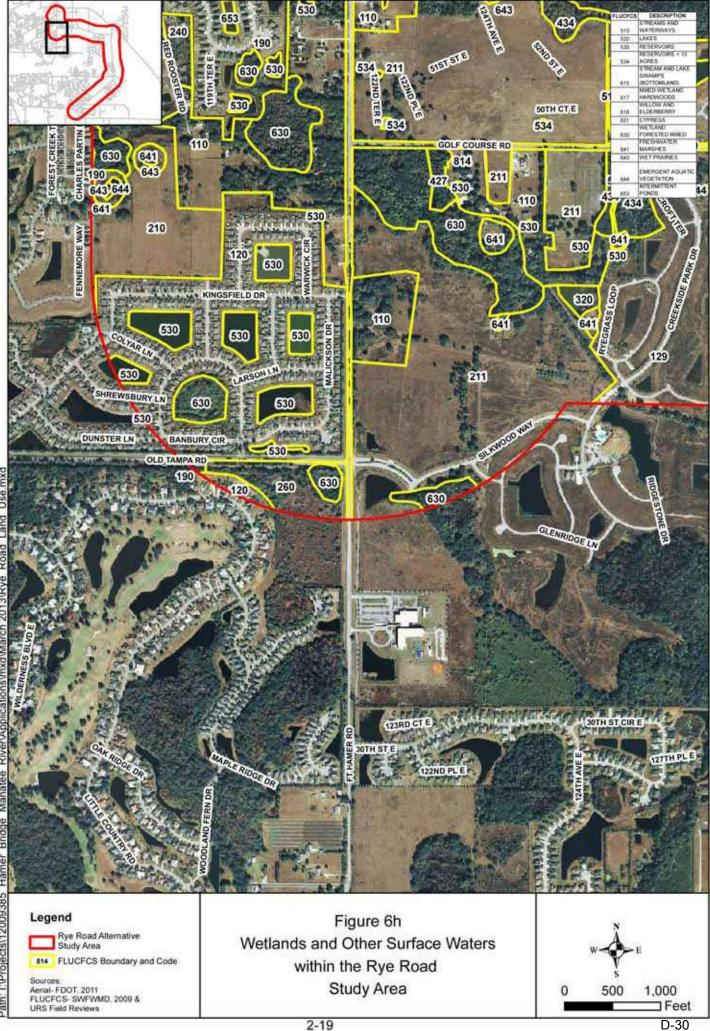
Manatee River/Applications/mxd/March 2013/Rye Road Land Use mxd Bridge Path: I:\Projects\12009385 Hamer

D-28



Bridge Manatee River/Applications/mxd/March 2013/Rye Road Land Hamer Path: I:\Projects\12009385

D-29



## TABLE 4WETLANDS AND OTHER SURFACE WATERS WITHINTHE RYE ROAD ALTERNATIVE STUDY AREA

	FLUCFCS Classification <sup>1</sup>	FWS Classification <sup>2</sup>	Description	Acres in Study Area	Total Acres	Percent of Study Area
Freshwater Lakes and	520	POWH	Lakes	0.2		
	530	POWHx	Reservoirs (includes stormwater ponds)	172.4		
Reservoirs	534	POWHx	Reservoirs less than 10 acres	13.2		
		1	Total Freshwater Lakes and I	Reservoirs	185.7	2.5
Drainage Ditches	510	PUB2Jx/PEM1Jx/ R2UB2	Upland-Cut Drainage Ditches/Channelized Creeks	31.0		
	Total Freshwater Ditches			31.0	0.4	
Freshwater Streams	510	R2UB2	Streams and Waterways (including rivers)	28.7		
			Total Freshwate	r Streams	28.7	0.4
Freshwater Wetlands	615	PFO1P	Stream and Lake Swamps (Bottomland)	814.4		
	617	PFO1C	Mixed Wetland Hardwoods	12.9		
	618	PSS1C	Willow and Elderberry	2.8		
	621	PFO2C	Cypress	7.9		
	630	PFO1C	Wetland Forested Mixed	133.9		
	641	PEM1C	Freshwater Marshes	169.8		
	643	PEM1C	Wet Prairies	102.3		
	644	PAB3	Emergent Aquatic Vegetation	8.2		
	653	PUB2	Intermittent Ponds	0.9		
Total Freshwater Wetlands					1,252.9	16.9
Total Surface Waters				1,498.3	20.2	
Total Uplands				5,933.0	79.8	
Total Land Use, Forms, Vegetative Cover				7,431.3	100.0	

<sup>1</sup> FDOT, 1999.

<sup>2</sup> Cowardin, *et al.*, 1979.

#### 2.4 WETLAND AND OTHER SURFACE WATER DESCRIPTIONS

The previous section provided an overview of the surface waters and wetlands within the study areas of the two build alternatives (i.e., within 0.5-mile of the alternative centerline). This section describes the wetlands and other surface waters present within the construction limits of each alternative. Section 3.0 of this WER describes the potential impacts to wetlands and other surface waters that would result from each build alternative.

#### 2.4.1 FORT HAMER ALTERNATIVE

Four wetlands, one river, and five roadside ditches were identified within the construction limits of the Fort Hamer Alternative. Figures 7a and 7b show the location of each of these surface water features and Table 5 summarizes the type and acreage of each surface water habitat identified within the construction limits.

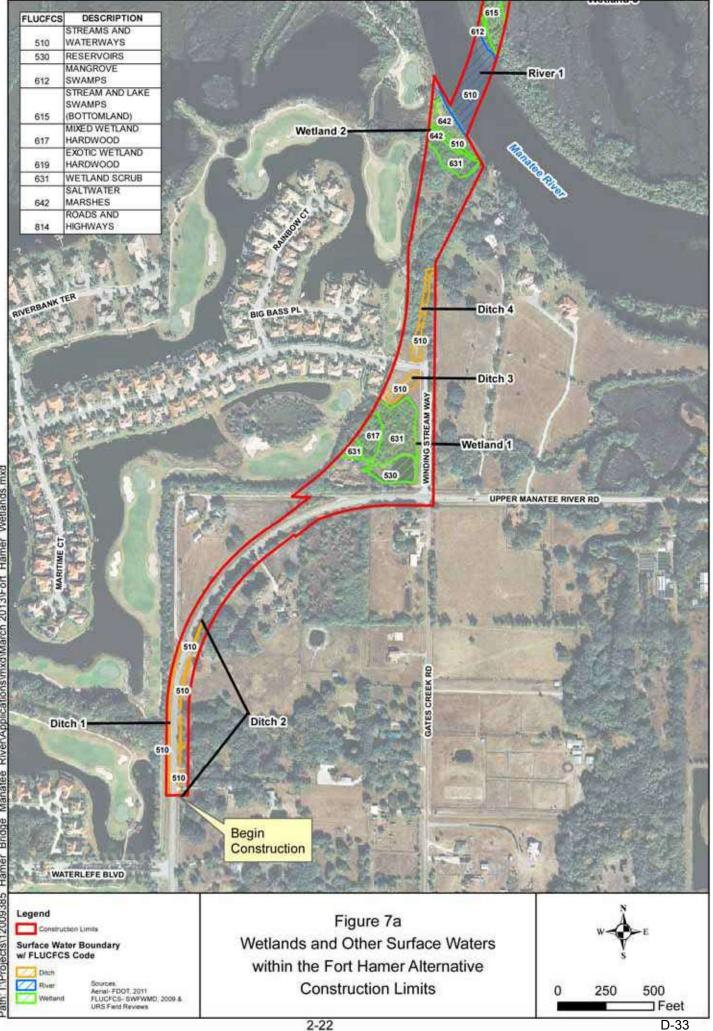
Feature	FLUCFCS Classification <sup>1</sup>	FWS Classification <sup>2</sup>	Description	Acres
Drainage Ditch 1	510	PEM2Jx	Upland-cut Drainage Ditch	0.52
Drainage Ditch 2	510	PEM2Jx	Upland-cut Drainage Ditch	0.09
Drainage Ditch 3	510	PEM2Jx	Upland-cut Drainage Ditch	0.24
Drainage Ditch 4	510	PEM2Jx	Upland-cut Drainage Ditch	0.35
Drainage Ditch 5	510	PEM2Jx	Upland-cut Drainage Ditch	0.17
Total Drainage Ditches				1.37
	530	POWHx	Pond	0.59
Wetland 1	617	PFO1C	Mixed Wetland Hardwoods	0.50
wettand 1	631	PSS1C	Wetland Scrub	1.48
			Sub-total Wetland 1	2.57
	510	E1UB2N	Tidal Creek	0.12
Wetland 2	631	E2SS3A	Wetland Scrub	0.59
wettand 2	642	E2EM1P	Saltmarsh	0.67
	Sub-total Wetland 2			
	612	E2SS3N	Mangroves	0.16
Wetland 3	615	PFO1P	Stream and Lake Swamps (Bottomland)	0.65
	642	E2EM1N	Saltmarsh	1.58
			Sub-total Wetland 3	2.39
Wetland 4	642	E2EM1N	Saltmarsh (Shoreline)	0.14
wettand 4			Sub-total Wetland 4	0.14
			Total Wetlands	6.48
River 1	510	E1UB2L	Manatee River (open water portion)	3.22
			Total Rivers	3.22
			<b>Total Surface Waters</b>	11.07

TABLE 5
WETLANDS AND OTHER SURFACE WATERS WITHIN
THE FORT HAMER ALTERNATIVE CONSTRUCTION LIMITS

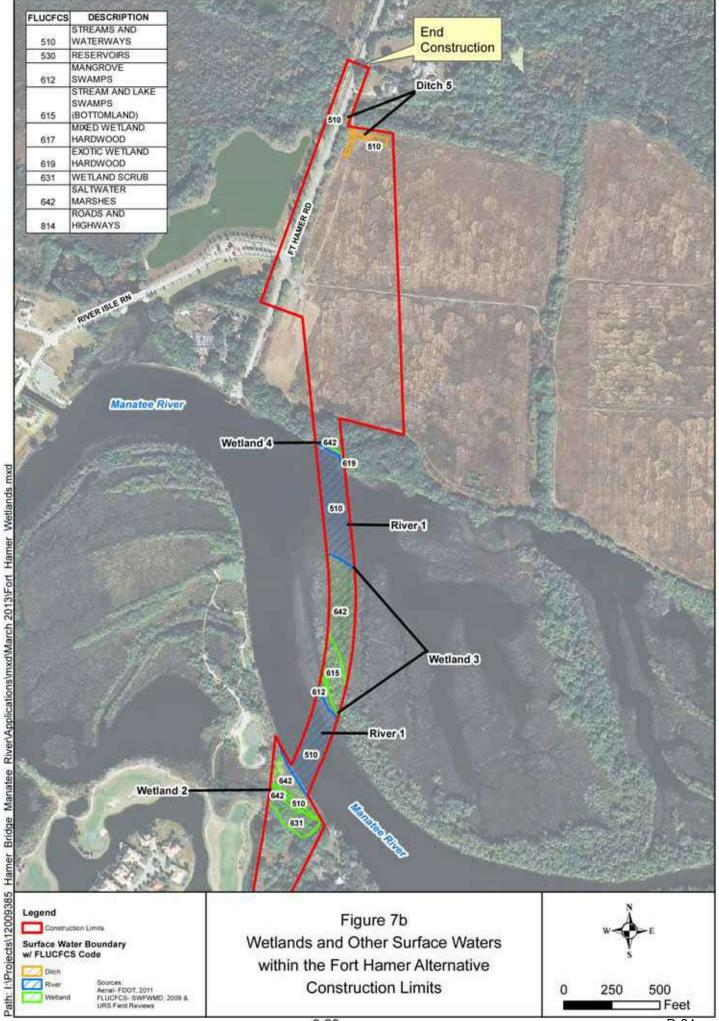
<sup>1</sup> FDOT, 1999.

<sup>2</sup> Cowardin, *et al.*, 1979.

Descriptions of these surface waters are provided in the following paragraphs beginning at the southern terminus of the construction limits and continuing to the northern terminus of the construction limits.



D-33



2-23

#### **Drainage Ditch 1**

# FLUCFCS:510 – Streams and WaterwaysFWS:PEM2Jx (Palustrine, Emergent, Non-Persistent, Intermittently Flooded,<br/>Excavated)

Drainage Ditch 1 is located along the west side of Upper Manatee River Road north of the entrance to the Waterlefe subdivision. This ditch consists of a maintained swale excavated from upland soils and is connected to Drainage Ditch 2 (described below) via metal culverts underneath Upper Manatee River Road. This swale does not have vegetation along the banks, but does contain herbaceous groundcover such as torpedo grass and dayflower (*Commelina* spp.). Drainage Ditch 1 comprises 0.52 acre of the Fort Hamer Alternative.

#### Drainage Ditch 2

# FLUCFCS:510 – Streams and WaterwaysFWS:PEM2Jx (Palustrine, Emergent, Non-Persistent, Intermittently Flooded,<br/>Excavated)

Drainage Ditch 2 is located along the east side of Upper Manatee River Road north of the entrance to the Waterlefe subdivision. This maintained ditch is constructed within upland soils and is connected to Drainage Ditch 1 via metal culverts beneath Upper Manatee River Road. The ditch flows eastward along Upper Manatee River Road and eventually drains to an estuarine creek that serves as a tributary to the Manatee River. This ditch does not have vegetation along the banks, but does contain herbaceous groundcover such as torpedo grass and dayflower. Drainage Ditch 2 comprises 0.09 acre of the Fort Hamer Alternative.

#### Wetland 1

FLUCFCS:	530 – Reservoirs
	617 – Mixed Wetland Hardwoods
	631 – Wetland Scrub
FWS:	POWHx (Palustrine, Open Water, Permanently Flooded, Excavated)
	PFO1C (Palustrine, Forested, Broad-Leaved Deciduous, Seasonally Flooded)
	PSS1C (Palustrine, Scrub-Shrub, Broad-Leaved Deciduous, Seasonally
	Flooded)

Wetland 1 is located south of the Manatee River at the intersection of Winding Stream Way and Upper Manatee River Road. This isolated wetland is a combination of three wetland habitat types; wetland scrub-shrub, mixed wetland hardwood forest, and freshwater pond. The wetland scrub is dominated by woody shrub and herbaceous species including saltbush (*Baccharis halimifolia*), Carolina willow (*Salix caroliniana*), wax myrtle (*Myrica cerifera*), buttonbush (*Cephalanthus occidentalis*), ragweed (*Ambrosia artemisiifolia*), yellow-eyed grass (*Xyris spp.*), water pennywort (*Hydrocotyle umbellata*), bushy broom grass (*Andropogon glomeratus*), arrowhead (*Sagittaria spp.*), soft rush (*Juncus effusus*), and sand cord grass (*Spartina bakeri*). The scrub component of Wetland 1 covers 1.48 acres of the Fort Hamer Alternative.

The mixed wetland hardwood forest in Wetland 1 is dominated by live oak (*Quercus virginiana*), laurel oak, American elm (*Ulmus americana*), Carolina willow, cabbage palm, yellow-eyed grass, sword fern (*Nephrolepis* spp.), and cinnamon fern (*Osmunda cinnamomea*). The mixed wetland hardwood forest component of Wetland 1 covers 0.50 acre of the Fort Hamer Alternative.

The pond portion of Wetland 1 appears to be an excavated borrow pit and is mostly open water with an emergent littoral fringe of vegetation. The littoral zone is dominated by East Indian Hygrophila (*Hygrophila polysperma*), torpedo grass, water pennywort, smartweed (*Polygonom* spp.), dayflower, water-lily (*Nymphaea* spp.), and cattail (*Typha* spp.). Wax myrtle, buttonbush, and saltbush are also present landward of the emergent species in the littoral zone. Although not a dominant species, Brazilian pepper (*Schinus terebinthifolius*) is present in the west and south portions of Wetland 1. The open water pond component of Wetland 1 covers 0.59 acre of the Fort Hamer Alternative.

Wetland 1 covers a total of 2.57 acres within the Fort Hamer Alternative.

#### Drainage Ditch 3

# FLUCFCS:510 – Streams and WaterwaysFWS:PEM2Jx (Palustrine, Emergent, Non-Persistent, Intermittently Flooded,<br/>Excavated)

Drainage Ditch 3 is located south of the Manatee River west and south of Winding Stream Way. This stormwater management ditch was excavated from upland soils. The ditch is dominated by emergent herbaceous species, including torpedo grass, water pennywort, alligator weed (*Alternanthera philoxeroides*), duckweed (*Lemna* spp.), nut sedge (*Cyperus rotundus*), arrowhead, pickerelweed, and filamentous algae. This ditch connects to Drainage Ditch 4 (described below) via a metal culvert underneath Winding Stream Way. Drainage Ditch 3 comprises 0.24 acre of the Fort Hamer Alternative.

#### Drainage Ditch 4

#### FLUCFCS: 510 – Streams and Waterways

## *FWS: PEM2Jx* (*Palustrine, Emergent, Non-Persistent, Intermittently Flooded, Excavated*)

Drainage Ditch 4 is located south of the Manatee River west and north of Winding Stream Way. This stormwater management ditch was excavated from upland soils. The southern portion of this ditch is dominated by emergent herbaceous species, including torpedo grass, water pennywort, alligator weed, duckweed, nut sedge, arrowhead, pickerelweed, and filamentous algae. The northern portion of this ditch is overgrown with Brazilian pepper. The south end of the ditch is connected to Drainage Ditch 3 and the north end terminates in a live oak-dominated upland area. Drainage Ditch 4 comprises 0.35 acre of the Fort Hamer Alternative.

#### Wetland 2

FLUCFCS:	510 – Streams and Waterways (Tidal Creek)
	631 – Wetland Scrub
	642 – Saltwater Marshes
FWS:	E1UB2N (Estuarine, Sub-Tidal, Unconsolidated Bottom, Sand, Regularly
	Flooded)
	E2SS3A (Estuarine, Inter-Tidal, Scrub-Shrub, Broad-Leaved Evergreen,
	Temporarily Flooded)
	E2EM1P (Estuarine, Inter-tidal, Emergent, Persistent, Irregularly Flooded)

Wetland 2 is located south of the Manatee River and north of Winding Stream Way. This wetland is a combination of three wetland habitat types, including saltwater marsh, wetland scrub, and a short segment of tidally influenced creek. The saltwater marsh is dominated by herbaceous species including black needle rush, leather fern (*Acrostichum* spp.), and sand cord grass. The saltwater marsh component of Wetland 2 covers 0.67 acre of the Fort Hamer Alternative.

The scrub portion of Wetland 2 is dominated by saltbush, wax myrtle, Brazilian pepper, red mangroves (*Rhizophora mangle*), and black mangroves (*Avicennia germinans*). The understory of this area is heavily shaded and contains mostly leaf litter on the wetland surface. The wetland scrub component of Wetland 2 covers 0.59 acre of the Fort Hamer Alternative.

A tidally influenced creek flows through Wetland 2 and connects other wetlands in the Waterlefe subdivision to the Manatee River. The creek consists mostly of unconsolidated sandy and muck sediments, but is lined with red mangroves and leather fern. A patch of widgeon grass (*Ruppia maritima*) was observed within this creek. This creek covers 0.12 acre of the Fort Hamer Alternative in Wetland 2.

Wetland 2 covers a total of 1.38 acres of the Fort Hamer Alternative.

#### <u>River 1</u>

## FLUCFCS:510 – Streams and Waterways (Open Water Portion of River)FWS:E1UB2L (Estuarine, Sub-Tidal, Unconsolidated Bottom, Sand, Sub-Tidal)

The Fort Hamer Alternative crosses the Manatee River. The southern portion of the crossing is the major flow channel of the river with a maximum depth of approximately 12 feet at mean high tide. This area is mostly open water with a sandy bottom and a thin littoral fringe of emergent vegetation on the south bank. Dominant vegetation observed in the littoral fringe includes black needle rush, red mangroves, and black mangroves. Widgeon grass was also observed along a narrow strip on the north side of the main river channel, immediately waterward of Wetland 3 (described below). The widgeon grass in this area occurred in scattered patches with each patch consisting of generally less than 10 percent coverage by short, thin-bladed stems and leaves. These patches were separated by areas of bare sand substrate.

The north portion of the river crossing is located north of Wetland 3 and consists of a shallow embayment with a fine, silty-sand bottom. This portion of the river is mostly sub-tidal; however, the bottom may be exposed on very low winter tides. The north shoreline of the river is bordered by Wetland 4 (described below).

River 1 comprises 3.22 acres of the Fort Hamer Alternative.

#### Wetland 3

FLUCFCS:612 – Mangrove Swamps<br/>615 – Stream and Lake Swamps (Bottomland)<br/>642 – Saltwater MarshesFWS:E2SS3N (Estuarine, Inter-Tidal, Scrub-Shrub, Broad-Leaved Evergreen,<br/>Regularly Flooded)<br/>PF01P (Palustrine, Forested, Broad-Leaved Deciduous, Irregularly Flooded)<br/>E2EM1N (Estuarine, Inter-Tidal, Emergent, Persistent, Regularly Flooded)

Wetland 3 is low peninsula located immediately north of the main river channel and consists of a combination of three wetland habitat types: mangrove swamp, stream and lake (bottomland) swamp, and saltwater marsh. The mangrove swamp is dominated by red mangrove, black mangrove, and black needle rush. Leather fern and water hyssop (*Bacopa* spp.) are also present as associate species. The area of mangrove swamp within Wetland 3 comprises 0.16 acre of the Fort Hamer Alternative.

Bottomland swamp in Wetland 3 occurs on and between depositional features that are slightly higher in elevation than the adjacent mangrove swamp. This area is dominated by laurel oak, water oak, swamp bay (*Persea palustris*), cabbage palm, Myrsine (*Myrsine guianensis*), buttonbush, saw-grass (*Cladium jamaicense*), leather fern, low panicums (*Panicum spp.*), and chalky bluestem grass (*Andropogon virginicus var. glaucus*). Upland vegetation consisting of live oak, Brazilian pepper, and red cedar (*Juniperus virginiana*) is also present along the thin depositional berm adjacent to the river; however, these areas are generally too small to separate from the surrounding bottomland swamp and, therefore, are included in that classification. The area of bottomland swamp within Wetland 3 comprises 0.65 acre of the Fort Hamer Alternative.

The saltmarsh portion of Wetland 3 is located north of the bottomland swamp portion of the wetland. The saltmarsh is dominated by black needle rush, but also has a narrow open water tidal creek. Leather fern and red mangroves were present as associate species. The area of saltmarsh within Wetland 3 comprises 1.58 acres of the Fort Hamer Alternative.

Wetland 3 covers a total of 2.39 acres of the Fort Hamer Alternative.

#### Wetland 4

## FLUCFCS:642 – Saltwater MarshesFWS:E2EM1N (Estuarine, Inter-Tidal, Emergent, Persistent, Regularly Flooded)

Wetland 4 is located along the north bank of the Manatee River east of the Fort Hamer Road boat ramp and contains a narrow strip of tidally-influenced shoreline with patches of black needle rush, red mangrove, and black mangrove. Wetland 4 comprises 0.14 acre of the Fort Hamer Alternative.

#### **Drainage Ditch 5**

# FLUCFCS:510 – Streams and WaterwaysFWS:PEM2Jx (Palustrine, Emergent, Non-Persistent, Intermittently Flooded,<br/>Excavated)

Drainage Ditch 5 is located at the north end of the Fort Hamer Alternative, north of the entrance to Rive Isle Golf and Nautical Estates subdivision and east of Fort Hamer Road. This drainage ditch was excavated from upland soils and is connected to a forested wetland west of the project area via a metal culvert underneath Fort Hamer Road. The ditch is dominated by herbaceous species, including cinnamon fern, ragweed, muscadine grape (*Vitis rotundifolia*), and dayflower. Brazilian pepper overhangs the ditch until it opens into fallow crop land east of Fort Hamer Road. Drainage Ditch 5 comprises 0.17 acre of the Fort Hamer Alternative.

#### 2.4.2 RYE ROAD ALTERNATIVE

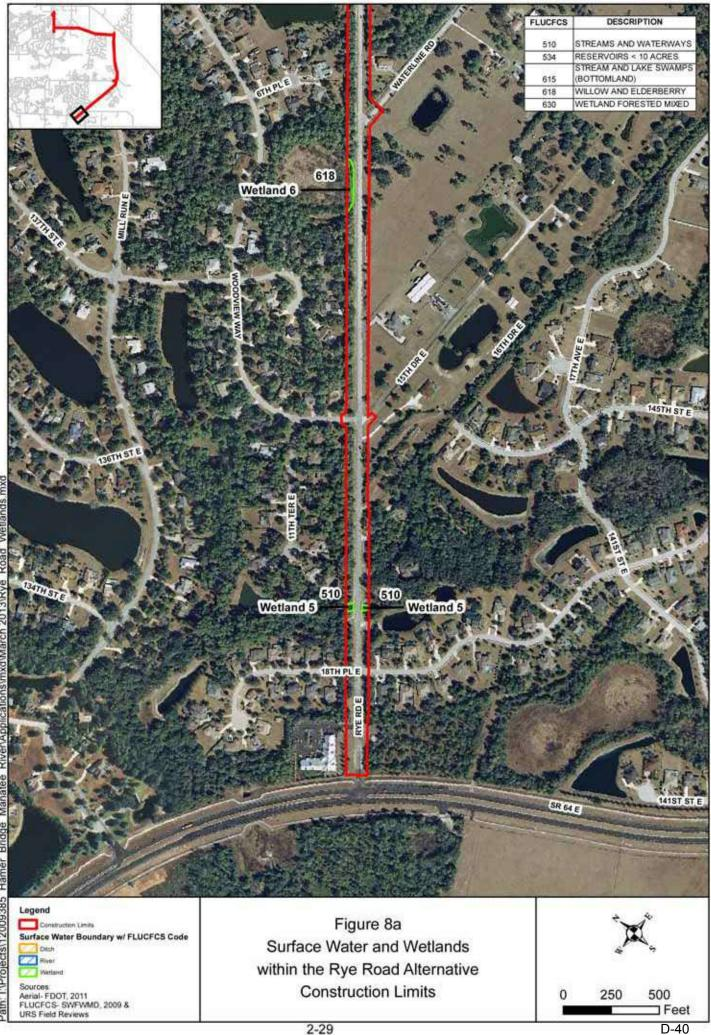
Eleven wetlands, two rivers (including Gamble Creek), one pond, and eight roadside ditches were identified within the construction limits of the Rye Road Alternative. **Figures 8a through 80** show the location of each of these surface water features and **Table 6** summarizes the type and acreage of each surface water habitat identified within the construction limits.

Descriptions of these surface waters are provided in the following paragraphs, beginning at the southern terminus and continuing north to the northern terminus of the Rye Road Alternative.

#### Wetland 5

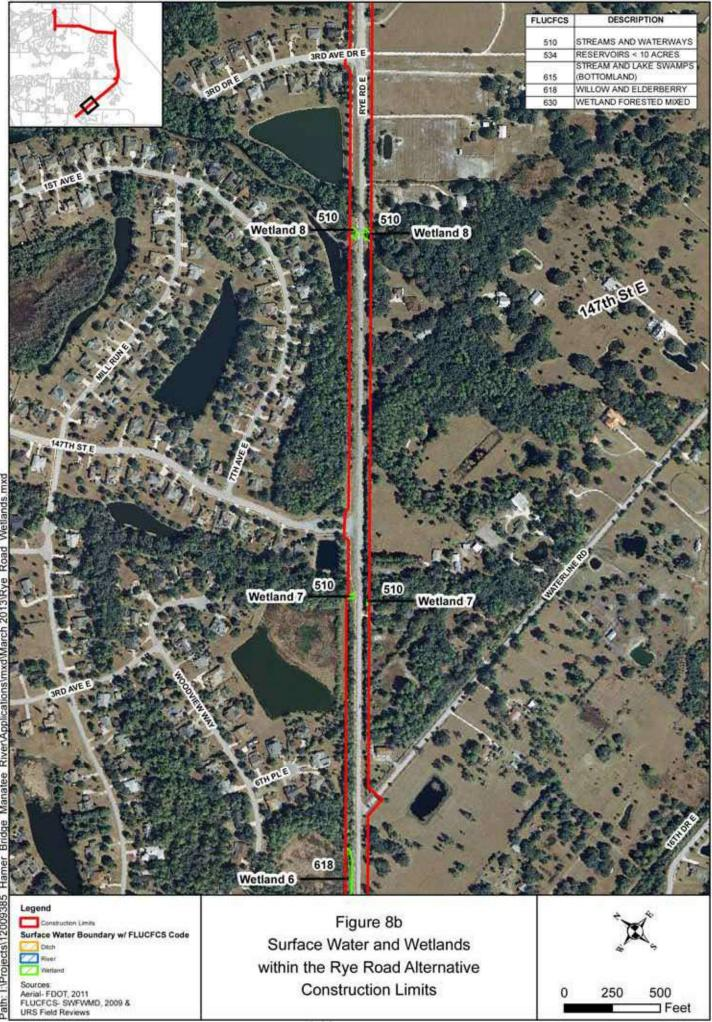
# FLUCFCS:510 – Streams and Waterways (Channelized Stream)FWS:PUB2Jx (Palustrine, Unconsolidated Bottom, Sand, Intermittently Flooded,<br/>Excavated)

This is a wet ditch bisected by Rye Road approximately 350 feet northeast of 18<sup>th</sup> Place East. This ditch appears to be a channelized stream that runs perpendicular to Rye Road and eventually terminates into an unnamed tributary of the Manatee River outside of the Rye Road Alternative. On the northwest side of Rye Road, the ditch contains steep banks with sparse vegetation, including wild taro and chain fern, under a dense canopy of upland, pine/oak forest. On the southeast side of Rye Road, this ditch has steep banks that had been recently shaped and seeded. No vegetation was observed in this portion of the ditch, but mosquito fish (*Gambusia holbrooki*) and sailfin mollies (*Poecilia letipinna*) were present. During the field review, water was present and flowing from the south to the north. This ditch comprises 0.06 acre of the Rye Road Alternative.

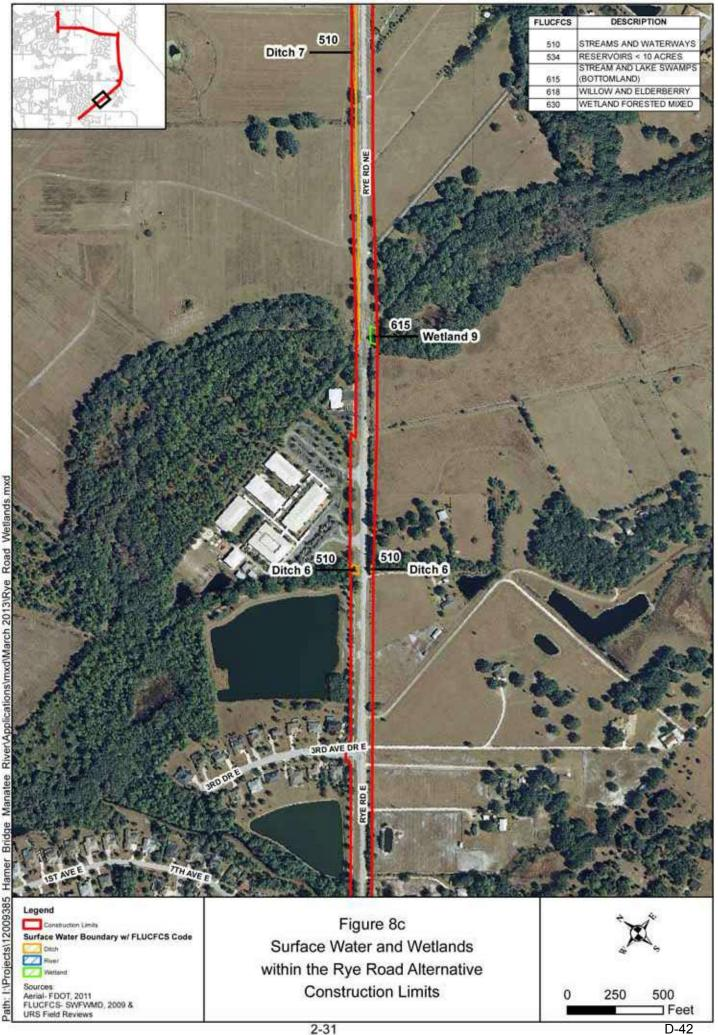


Wetlands.mxd ŝ mxd/March River Path: I:\Projects\12009385 Hamer Bridge Manatee

D-40



Road ions/mxd/March 2013/Rve River Manat Path: I:\Projects\12009385



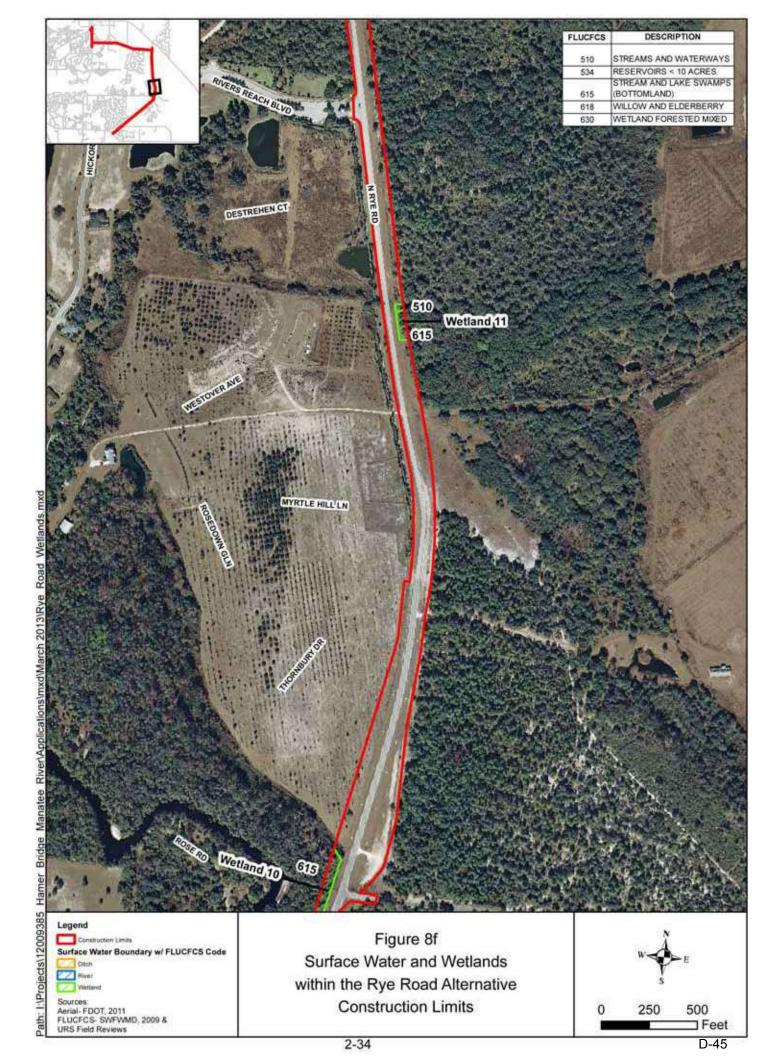
cations/mxd/March 2013/Rve Road Wetlands.mxd Path: I:\Projects\12009385

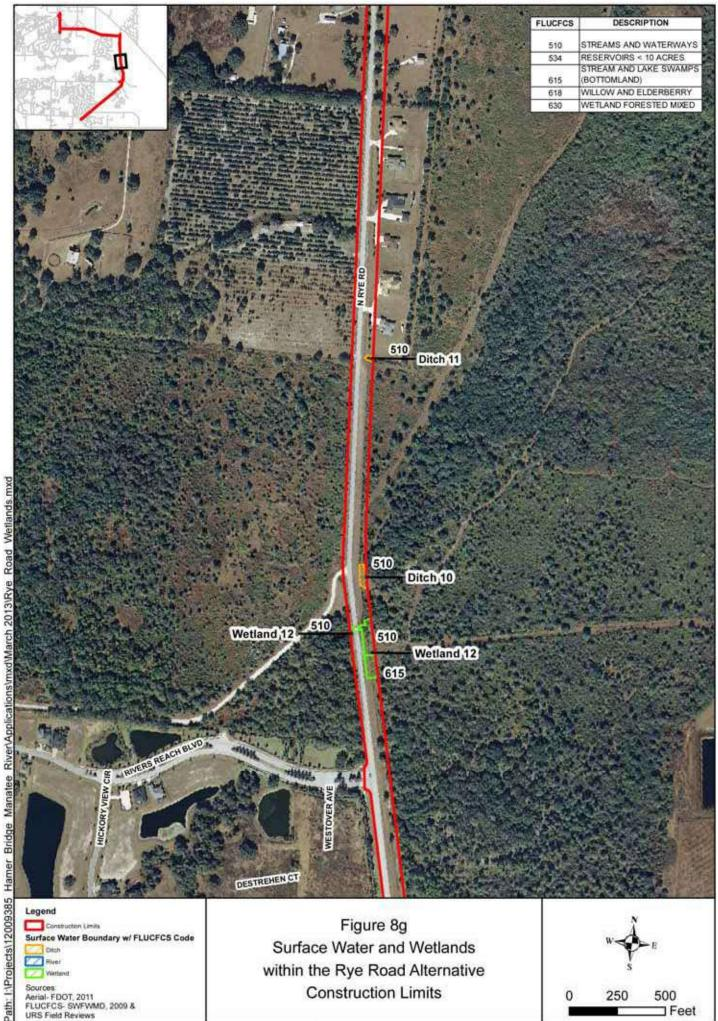


Path: I:\Projects\12009385 Hamer Bridge Manatee River\Applications\mxd\March 2013\Rye Road Wetlands.mxd



Path: I:/Projects/12009385 Hamer Bridge Manatee River/Applications/mxd/March 2013/Rye Road Wetlands.mxd





Sources: Aerial- FDOT, 2011 FLUCFCS- SWFWMD, 2009 & URS Field Reviews

**Construction Limits** 



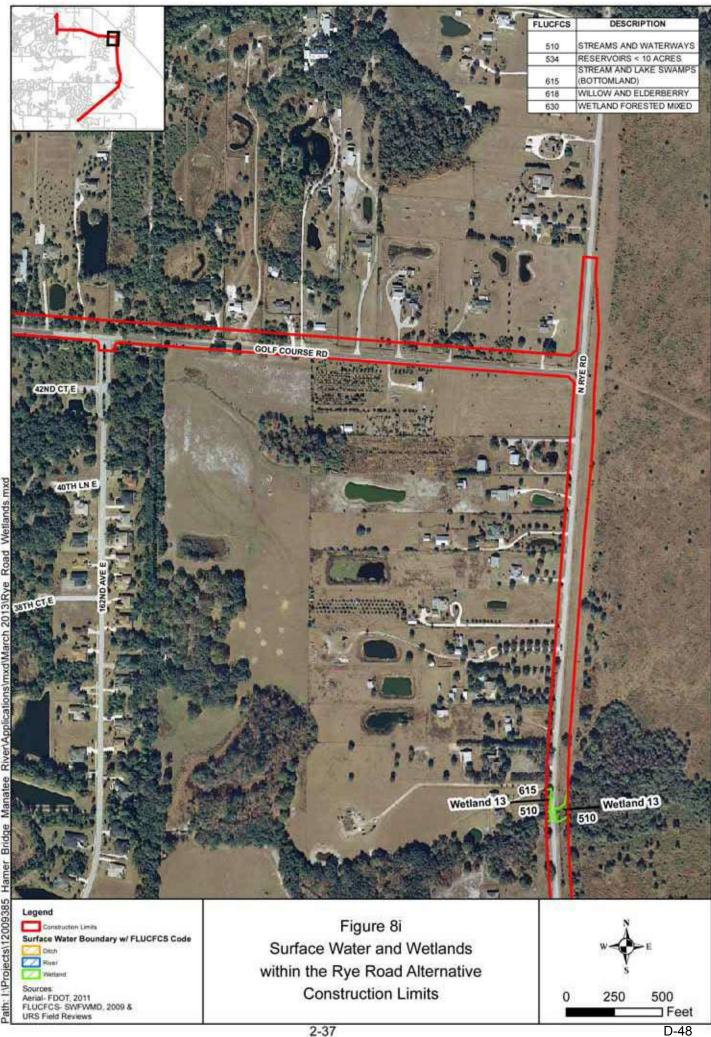
500

250

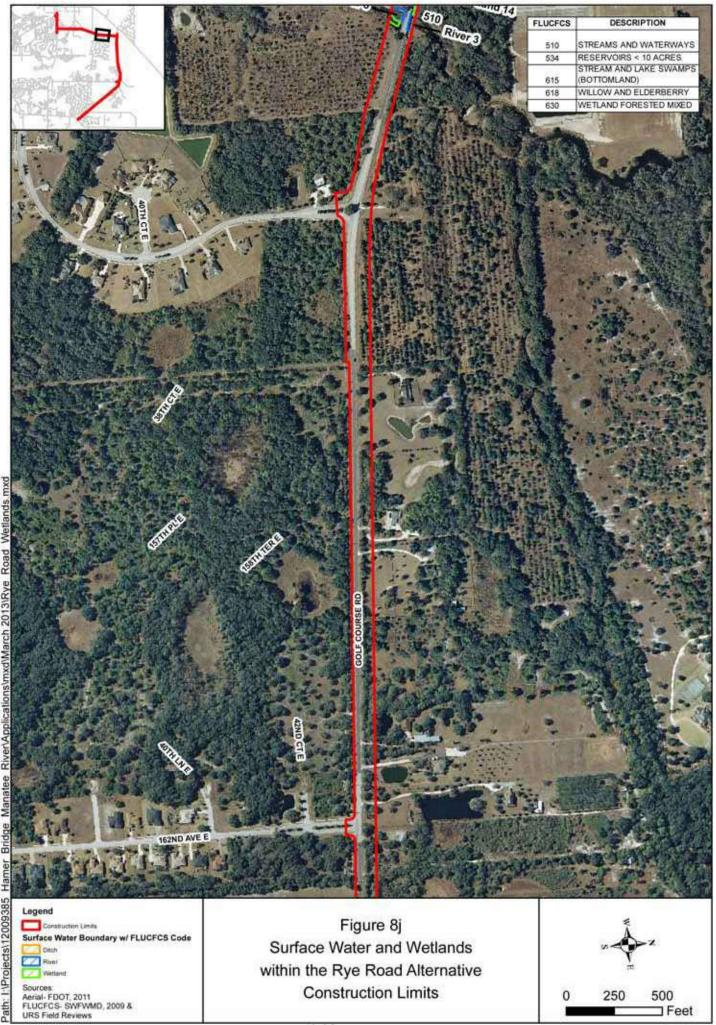
0



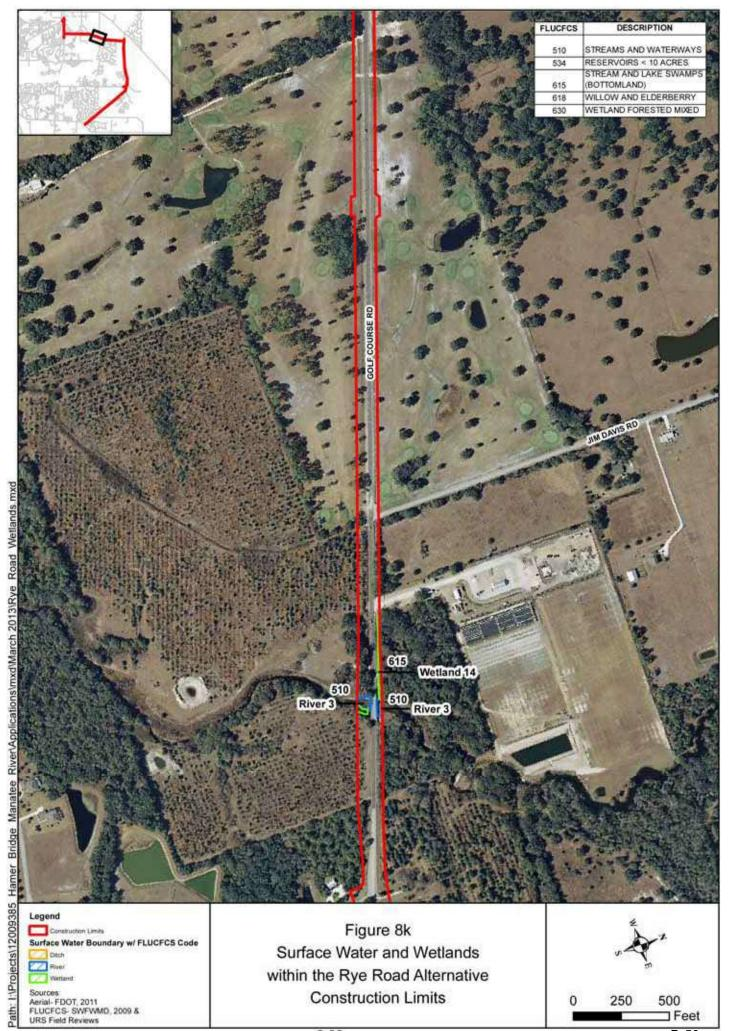
umxd/March 2013/Rye Road Wetlands.mxd RiverAnd Manatee Bridge Path: I:\Projects\12009385 Hamer



D-48

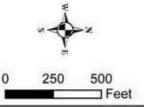


River/Applications/mxd/March 2013/Rye Road Wetlands.mxd Bridge Manatee Path: I:\Projects\12009385 Hamer



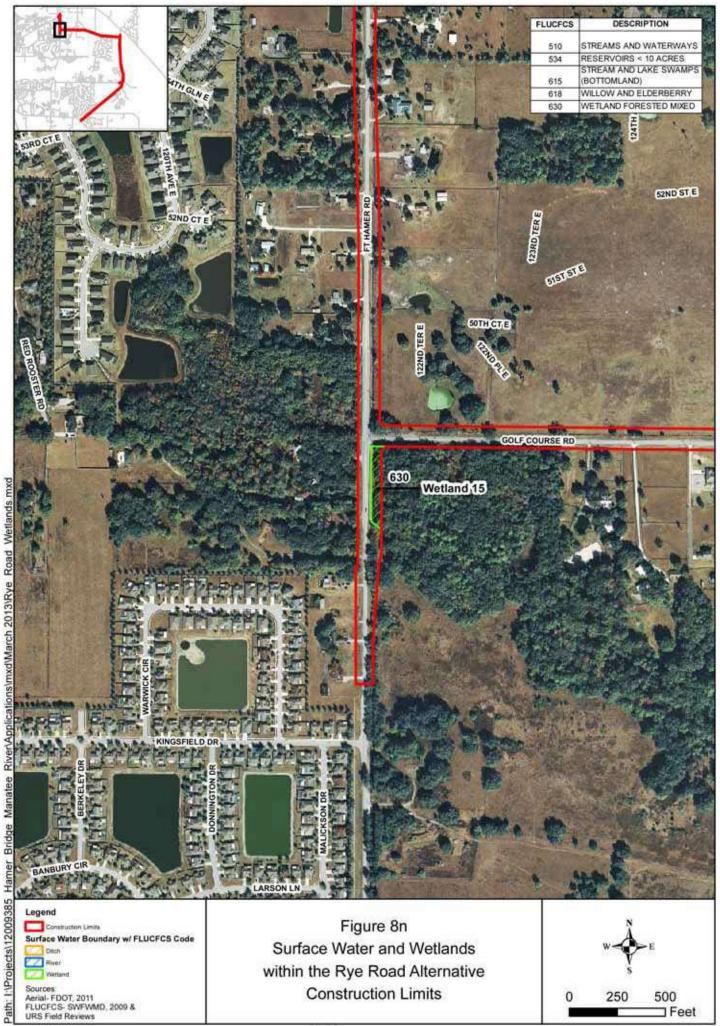


River Virtland Sources: Aerial-FDOT, 2011 FLUCFCS-SWFWMD, 2009 & URS Field Reviews Surface Water and Wetlands within the Rye Road Alternative Construction Limits





Bridge Manatee River/Applications/mxd/March 2013/Rye Road Wetlands.mxd Hamer Path: I:\Projects\12009385



2-42



## TABLE 6WETLANDS AND OTHER SURFACE WATERS WITHINTHE RYE ROAD ALTERNATIVE CONSTRUCTION LIMITS

Feature	FLUCFCS Classification <sup>1</sup>	FWS Classification <sup>2</sup>	Description	Acres
Drainage Ditch 6	510	PUB2Jx	Upland-cut Drainage Ditch	0.05
Drainage Ditch 7	510	PUB2Jx	Upland-cut Drainage Ditch	2.77
Drainage Ditch 8	510	PEM1Jx	Upland-cut Drainage Ditch	0.66
Drainage Ditch 9	510	PUB2Jx	Upland-cut Drainage Ditch	0.43
Drainage Ditch 10	510	PEM1Jx	Upland-cut Drainage Ditch	0.09
Drainage Ditch 11	510	PEM1Jx	Upland-cut Drainage Ditch	0.02
Drainage Ditch 12	510	PUB2Jx	Upland-cut Drainage Ditch	0.78
Drainage Ditch 13	510	PUB2Jx	Upland-cut Drainage Ditch	0.01
			Total Drainage Ditches	4.81
Pond 1	534	PUB2H	Upland-cut Agriculture Pond	0.06
			Total Ponds	0.06
Wetland 5	510	PUB2Jx	Stream (Channelized)	0.06
Wetland 6	618	PSS1C	Willow	0.19
Wetland 7	510	PUB2Jx	Stream (Channelized)	0.03
Wetland 8	510	PUB2Jx	Stream (Channelized)	0.08
Wetland 9	615	PFO1C	Stream Swamp (Bottomland)	0.07
Wetland 10	615	PFO1C	Stream Swamp (Bottomland)	0.61
	510	R2UB2	Stream (Channelized)	0.04
Wetland 11	615	PFO1C	Stream Swamp (Bottomland)	0.16
	Sub-total Wetland 11			0.20
	510	R2UB2	Stream (Channelized)	0.25
Wetland 12	615	PFO1C	Stream Swamp (Bottomland)	0.15
	Sub-total Wetland 12			
	510	R2UB2	Stream	0.15
Wetland 13	615	PFO1J	Stream Swamp (Bottomland)	0.07
			Sub-total Wetland 13	0.22
Wetland 14	615	PFO1J	Stream Swamp (Bottomland)	0.14
Wetland 15	630	PFO1C	Wetland Forested Mixed	0.52
		-	Total Wetlands	2.52
River 2	510	R2UB2	Manatee River (open water portion)	0.17
River 3	510	R2UB2	Gamble Creek (open water portion)	0.15
			Total Rivers	0.32
			Total Surface Waters	7.71

<sup>1</sup> FDOT, 1999.

<sup>2</sup> Cowardin, *et al.*, 1979.

#### Wetland 6

# FLUCFCS:618 – Willow and ElderberryFWS:PSS1C (Palustrine, Scrub-Shrub, Broad-Leaved Deciduous, Seasonally<br/>Flooded)

This is an isolated wetland located approximately 300 feet southwest of Waterline Road on the northwest side of Rye Road. This wetland is a freshwater scrub-shrub wetland dominated by Carolina willow. Brazilian pepper, saltbush, bushy broom grass, and St. Augustine grass (*Stenotaphrum secundatum*) are also present as associate species. This wetland comprises 0.19 acre of the Rye Road Alternative.

#### Wetland 7

# FLUCFCS:510 – Streams and Waterways (Channelized Stream)FWS:PUB2Jx (Palustrine, Unconsolidated Bottom, Sand, Intermittently Flooded,<br/>Excavated)

This is a wet ditch bisected by Rye Road approximately 320 feet southwest of 147<sup>th</sup> Street East. This ditch appears to be a channelized stream that runs perpendicular to Rye Road and eventually terminates into an unnamed tributary of the Manatee River outside of the Rye Road Alternative. On the northwest side of Rye Road, the ditch contains steep banks with sparse vegetation under a dense canopy of upland, pine/oak forest. On the southeast side of Rye Road, this ditch is not as well defined with shallow-sloped banks. Sparse wild coffee (*Psychotria* sp.) and pokeweed (*Amaranthus australis*) are present in the ditch underneath a canopy of live oak, cabbage palm, and Brazilian pepper. No water was present in the ditch during the time of the field review. This ditch comprises 0.03 acre of the Rye Road Alternative.

#### Wetland 8

# FLUCFCS:510 – Streams and Waterways (Channelized Stream)FWS:PUB2Jx (Palustrine, Unconsolidated Bottom, Sand, Intermittently Flooded,<br/>Excavated)

This is a wet ditch bisected by Rye Road approximately 800 feet southwest of 3<sup>rd</sup> Drive East. This ditch appears to be a channelized stream that runs perpendicular to Rye Road and eventually terminates into Wetland 9 outside of the Rye Road Alternative. On the northwest side of Rye Road, the ditch contains both steep and shallow-sloped banks with pennywort, dayflower, thistle (*Cirsium* sp.), and filamentous green algae present near the base of the slopes. A narrow stream of water was flowing from south to north during the field review. On the southeast side of Rye Road, this ditch contains steeply sloped banks with alligator weed and filamentous green algae present. The water on this side of the ditch is considerably deeper than the north side of Rye Road and appeared to be stagnant. Mosquito fish, raccoon (*Procyon lotor*) tracks, and a soft shell turtle (*Apalone ferox*) were observed within this ditch. This ditch comprises 0.08 acre of the Rye Road Alternative.

#### Drainage Ditch 6

# FLUCFCS:510 – Streams and WaterwaysFWS:PUB2Jx (Palustrine, Unconsolidated Bottom, Sand, Intermittently Flooded,<br/>Excavated)

This is a wet ditch bisected by Rye Road approximately 950 feet northeast of 3<sup>rd</sup> Drive East. This ditch appears to have been excavated from upland soils and runs perpendicular to Rye Road before terminating into Wetland 9 outside of the Rye Road Alternative. On the northwest side of Rye Road, the banks of this ditch are steep and maintained free of vegetation. Laurel oak, live oak, slash pine (*Pinus elliottii*), and cabbage palm are the dominant species in the canopy overhanging this portion of the ditch. On the southeast side of Rye Road, this ditch is not well defined and contains needle palm (*Rhapidophyllum hystrix*) and cinnamon fern. The ditch passes underneath a canopy dominated by laurel oak, live oak, cabbage palm, Brazilian pepper, and wax myrtle. This ditch comprises 0.05 acre of the Rye Road Alternative.

#### Wetland 9

## FLUCFCS:615 – Stream and Lake Swamps (Bottomland)FWS:PFO1C (Palustrine, Forested, Broad-Leaved Deciduous, Seasonally Flooded)

This is a forested floodplain associated with a perennial stream located approximately 2,100 feet north of 3<sup>rd</sup> Drive East. The stream runs perpendicular to Rye Road before terminating in a tributary of the Manatee River outside of the Rye Road Alternative. This stream has shallow-sloped banks and contains saltbush, wax myrtle, dog fennel (*Eupatorium* sp.), soft rush, lizard's tail (*Saururus cernuus*), pickerelweed, smartweed, and primrose willow. The forested floodplain is dominated by a canopy of laurel oak, sweetbay, red maple, Carolina willow, and Brazilian pepper. No water was present within the stream system during the field review. This stream and associated floodplain comprise 0.07 acre of the Rye Road Alternative.

#### **Drainage Ditch 7**

## FLUCFCS:510 – Streams and WaterwaysFWS:PEM1Jx (Palustrine, Emergent, Persistent, Intermittently Flooded, Excavated)

This is a series of wet ditches located within improved pasture and a sod farm on the northwest side of Rye Road across from 167<sup>th</sup> Boulevard Northeast. The main ditch runs parallel to Rye Road for a distance of approximately 3,500 feet (0.7 miles). These ditches appear to direct water from the improved pasture near Rye Road to a creek system (Wetland 9) located to the southwest of Ditch 8. The ditches are dominated by soft rush, water hyssops, and Bahia grass (*Paspalum notatum*) and are affected by cattle grazing. This ditch system comprises 2.77 acres of the Rye Road Alternative.

#### Drainage Ditch 8

# FLUCFCS:510 – Streams and WaterwaysFWS:PUB2Jx (Palustrine, Unconsolidated Bottom, Sand, Intermittently Flooded,<br/>Excavated)

This ditch is parallel to the southeast side of Rye Road near the intersection with 169<sup>th</sup> Court Northeast. This ditch has shallow-sloped banks with sparse amounts of vegetation, including water pennywort, ponyfoot (*Dichondra carolinensis*), smartweed, soft rush, and baby tears (*Micrantheum umbrosum*), which is maintained by mowing. No water was present in the ditch during the time of the field review. This ditch comprises 0.66 acre of the Rye Road Alternative.

#### Drainage Ditch 9

# FLUCFCS:510 – Streams and WaterwaysFWS:PUB2Jx (Palustrine, Unconsolidated Bottom, Sand, Intermittently Flooded,<br/>Excavated)

This is a wet ditch located on the northwest side of Rye Road approximately 700 feet northeast of 169<sup>th</sup> Court Northeast. This ditch runs parallel to Rye Road a distance of approximately 1,000 feet before terminating into an undeveloped, grassy area within the Rye Road ROW that may be part of the stormwater management system or floodplain compensation. Vegetation, including dog fennel and torpedo grass, is occasionally maintained. This ditch comprises 0.43 acre of the Rye Road Alternative.

#### <u>River 2</u>

## FLUCFCS:510 – Streams and Waterways (Open water portion of the Manatee River)FWS:R2UB2 (Riverine, Lower Perennial, Unconsolidated Bottom, Sand)

This is the Manatee River bisected by Rye Road between Upper Manatee River Road and Rye Wilderness Road Northeast. Within the Rye Road Alternative, the Manatee River is approximately 75-feet wide and has steeply sloped banks that are mostly unvegetated. The north bank is armored with rip rap. Along the banks of the river, signs are present that indicate high water flow fluctuations may occur with little warning due to operations of the Manatee River Dam up-river from the Rye Road Alternative. The Manatee River is not tidally influenced within this location, but the water levels may fluctuate due to tail-water events during changing tides downstream from the Rye Road Alternative. During the field review, tannin-stained water was observed flowing from east to west. The Manatee River comprises 0.17 acre of the Rye Road Alternative.

#### Wetland 10

## FLUCFCS:615 – Stream and Lake Swamps (Bottomland)FWS:PF01C (Palustrine, Forested, Broad-Leaved Deciduous, Seasonally Flooded)

This is the floodplain of the Manatee River located on the west side of Rye Road between the Manatee River and Rye Wilderness Road Northeast. The canopy of this forested wetland is dominated by red maple, sweetgum (*Liquidambar styraciflua*), sweetbay, water oak, and cabbage palm. Elderberry (*Sambucus canadensis*), saltbush, Brazilian pepper, and chain fern

(*Woodwardia virginica*) are present in the understory as associate species. This floodplain wetland comprises 0.61 acre of the Rye Road Alternative.

#### Wetland 11

# FLUCFCS:510 – Streams and Waterways (Channelized Stream)<br/>615 – Stream and Lake Swamps (Bottomland)FWS:R2UB2 (Riverine, Lower Perennial, Unconsolidated Bottom, Sand)<br/>PF01C (Palustrine, Forested, Broad-Leaved Deciduous, Seasonally Flooded)

This is a channelized creek and forested floodplain bisected by Rye Road approximately 900 feet south of Rivers Reach Boulevard. On the east side of Rye Road, the creek contains wax myrtle, pickerelweed, smartweed, and water pennywort underneath an overhanging canopy dominated by laurel oak, sweetbay, red maple, water oak, and cabbage palm. The vegetation and stabilization of the creek banks on the east side of Rye Road have been affected by cattle grazing. During the field review, water was flowing from east to west. This creek and associated floodplain comprise 0.04 acre and 0.16 acre, respectively, for a total of 0.20 acre of the Rye Road Alternative.

#### Wetland 12

# FLUCFCS:510 – Streams and Waterways (Channelized Stream)<br/>615 – Stream and Lake Swamps (Bottomland)FWS:R2UB2 (Riverine, Lower Perennial, Unconsolidated Bottom, Sand)<br/>PF01C (Palustrine, Forested, Broad-Leaved Deciduous, Seasonally Flooded)

This is a channelized creek and forested floodplain bisected by Rye Road approximately 800 feet north of Rivers Reach Boulevard. This creek system has steeply sloped banks with an overhanging canopy dominated by laurel oak and sweetbay. The creek banks contain Brazilian pepper, Carolina willow, wax myrtle, water pennywort, chain fern, maidencane (*Panicum hemitomon*), and rattlebox (*Sesbania* sp.). The vegetation and stabilization of the creek banks on the east side of Rye Road have been affected by cattle grazing. During the field review, water was flowing from the northeast to the southwest. This creek and associated floodplain comprise 0.25 acre and 0.15 acre, respectively, for a total of 0.40 acre of the Rye Road Alternative.

#### **Drainage Ditch 10**

## FLUCFCS:510 – Streams and WaterwaysFWS:PEM1Jx (Palustrine, Emergent, Persistent, Intermittently Flooded, Excavated)

This ditch has been excavated from uplands approximately 800 feet north of Rivers Reach Boulevard. It is connected to Wetland 12. This ditch has steeply sloped banks and contains pennywort, chain fern, maidencane, Bahia grass, and rattlebox. During the field review, no water was observed within the ditch, which comprises 0.09 acre of the Rye Road Alternative.

#### Drainage Ditch 11

## FLUCFCS:510 – Streams and WaterwaysFWS:PEM1Jx (Palustrine, Emergent, Persistent, Intermittently Flooded, Excavated)

This is a wet ditch that is perpendicular to Rye Road approximately 2,000 feet north of Rivers Reach Boulevard. This ditch continues approximately 200 feet east of the Rye Road Alternative before turning north and parallel to Rye Road behind single-family homes. Vegetation in this ditch consists of Carolina willow, Brazilian pepper, and wax myrtle. This ditch comprises 0.02 acre of the Rye Road Alternative.

#### Wetland 13

# FLUCFCS:510 – Streams and Waterways (Channelized Stream)<br/>615 – Stream and Lake Swamps (Bottomland)FWS:R2UB2 (Riverine, Lower Perennial, Unconsolidated Bottom, Sand)<br/>PF01J (Palustrine, Forested, Broad-Leaved Deciduous, Intermittently<br/>Flooded)

This is a channelized creek and associated floodplain bridged by Rye Road approximately 3,300 feet south of Golf Course Road. This creek system has steeply sloped banks with an overhanging canopy dominated by red maple, sweetbay, and Brazilian pepper. During the field review, stagnant water was present in the creek. The historic floodplain of this creek appears to have been affected by adjacent land uses, including cattle grazing on the east side of Rye Road and single-family residences on the west side of the road. This creek and associated floodplain comprise 0.15 acre and 0.07 acre, respectively, for a total of 0.22 acre of the Rye Road Alternative.

#### River 3

## FLUCFCS:510 – Streams and Waterways (Open water portion of Gamble Creek)FWS:R2UB2 (Riverine, Lower Perennial, Unconsolidated Bottom, Sand)

This is Gamble Creek, which is bridged by Golf Course Road approximately 950 feet east of Jim Davis Road. This creek system is approximately 100 feet wide and 12 to 18 inches deep within this alternative. It has steeply sloped banks dominated by young Carolina willow, soft rush, cattail, and pokeweed. Duckweed and hydrilla (*Hydrilla verticillata*) were also observed in the stagnant water pockets on the north side of Golf Course Road. During the field review, water was flowing from north to south. The open water portion of Gamble Creek comprises 0.15 acre of the Rye Road Alternative.

#### Wetland 14

# FLUCFCS:615 – Stream and Lake Swamps (Bottomland)FWS:PF01J (Palustrine, Forested, Broad-Leaved Deciduous, Intermittently<br/>Flooded)

This is the historic floodplain of Gamble Creek located between Jim Davis Road and Gamble Creek. The floodplain has been affected by adjacent land uses, including citrus crops and cattle grazing on the north and south sides of Golf Course Road. Multiple flow channels and evidence

of hydrology are present beneath a dense canopy of laurel oak, red maple, pop ash, and cabbage palm. The Gamble Creek floodplain comprises 0.14 acre of the Rye Road Alternative.

#### Drainage Ditch 12

# FLUCFCS:510 – Streams and WaterwaysFWS:PUB2Jx (Palustrine, Unconsolidated Bottom, Sand, Intermittently Flooded,<br/>Excavated)

This is a series of wet ditches surrounding the Gamble Creek Estates subdivision approximately 3,300 feet east of Fort Hamer Road on the north side of Golf Course Road. These ditches appear to be part of the stormwater management system of the subdivision. The ditches are dominated by herbaceous wetland vegetation, including water hyssop, soft rush, torpedo grass, cattail, pennywort, and primrose willow. The vegetation in the ditch is maintained by occasional mowing. This series of ditches comprise 0.78 acre of the Rye Road Alternative.

#### Wetland 15

### FLUCFCS:630 – Wetland Forested MixedFWS:PF01C (Palustrine, Forested, Broad-Leaved Deciduous, Seasonally Flooded)

This is a forested wetland located south of Golf Course Road and east of Fort Hamer Road. This forested wetland is the floodplain of a stream outside of the Rye Road Alternative. The canopy is dominated by laurel oak, American elm, cabbage palm, and red maple. Live oak and slash pine are sparsely located throughout this floodplain on hummocks. The understory of this floodplain is dominated by wild coffee, needle palm, chain fern, poison ivy (*Toxicodendron radicans*), green briar (*Smilax* sp.), and trumpet creeper (*Campsis radicans*). This forested wetland comprises 0.52 acre of the Rye Road Alternative.

#### <u>Pond 1</u>

## FLUCFCS:534 – Reservoirs less than 10 acresFWS:PUB2H (Palustrine, Unconsolidated Bottom, Sand, Permanently Flooded)

This is an isolated surface water located in unused pasture approximately 350 feet south of  $60^{\text{th}}$ Street East and 250 feet west of Fort Hamer Road. This agriculture pond is mostly open water with a littoral zone of torpedo grass and young Carolina willow. Pond 1 comprises 0.06 acre of the Rye Road Alternative.

#### Drainage Ditch 13

# FLUCFCS:510 – Streams and WaterwaysFWS:PUB2Jx (Palustrine, Unconsolidated Bottom, Sand, Intermittently Flooded,<br/>Excavated)

This is a stormwater management ditch located approximately 200 feet south of US 301 that is bisected by Fort Hamer Road. This ditch has shallow-sloped banks dominated by cinnamon fern, elderberry, and golden canna (*Canna flaccida*). Sweetbay and laurel oak are the dominant species in the overhanging canopy. This ditch comprises 0.01 acre of the Rye Road Alternative.

## Section 3.0 POTENTIAL WETLAND AND OTHER SURFACE WATER IMPACTS

This section describes the impacts to wetlands that would occur as a result of the construction and operation of each build alternative.

#### 3.1 AVOIDANCE AND MINIMIZATION OF WETLAND IMPACTS

Pursuant to Executive Order 11990 entitled *Protection of Wetlands*, federal actions should avoid, to the extent possible, the long- and short-term adverse impacts associated with the destruction or modification of wetlands and avoid direct or indirect support of new construction in wetlands wherever there is a practicable alternative. Unavoidable wetland impacts resulting from construction of the project would occur within each build alternative. Transportation safety standards for side slopes, turn radius, additional lanes, and widths necessitate these impacts. Impacts to wetlands are unavoidable for both the Fort Hamer Alternative and the Rye Road Alternative due to their location within the existing and proposed right-of-way (ROW) and proximity to the bridge structures for each alternative. However, potential wetland impacts have been minimized to the extent possible by incorporating the following measures:

- Within the Fort Hamer Alternative Study Area, construction of the new bridge would be at one of the narrowest places on the Manatee River. Both the eastern and western halves of the study area include a widened floodplain, shallow embayments, and extensive saltwater marsh habitats. Spanning these wetlands would require longer bridge structures and would result in greater wetland impacts compared to the proposed crossing location.
- For the Fort Hamer Alternative, the bridge supports have been consciously located outside of seagrass areas.
- With the Fort Hamer Alternative, a temporary work trestle would be used to construct the bridge, which would minimize the permanent and temporary construction impacts. Use of a trestle would alleviate the need to construct a temporary causeway through the wetlands, which would result in greater wetland impacts. The use of "top-down" construction is likely feasible; however, this methodology would require shorter span lengths and a greater number of pilings and pier support structures, which would increase permanent wetland impacts.
- For both build alternatives, no bridge abutments would be constructed in wetlands. Abutments on both the north and the south side of the river would be constructed in uplands.

• For both build alternatives, a stormwater management system would be constructed to meet state water quality criteria, thereby minimizing water quality impacts from stormwater discharges from roadway and bridge surfaces.

## 3.2 ANALYSIS OF WETLAND IMPACTS

The potential wetland impacts for each build alternative were assessed by considering the type of facility to be constructed and the extent of the project footprint (i.e., construction limits) within the alternative. For the roadway segments, all wetlands and other surface waters within the proposed ROW were considered impacted since it is likely that the roadway surface, shoulders, sidewalks, and accompanying stormwater drainage and floodplain compensation facilities would occupy the full ROW.

Direct wetland impacts include fill and shading impacts. Fill impacts result from placement of bridge piers. Vegetated wetlands within the drip-line (i.e., edge-to-edge and abutment-to-abutment) of the bridges were considered impacted by shading.

Whenever a portion of a wetland is directly impacted by new construction, the SWFWMD requires an analysis of secondary impacts in the remaining portion of the wetland to account for reduced wildlife functions within the remaining wetland. Specifically, SWFWMD guidance requires that all remaining wetland areas within 25 feet of direct impacts in areas of new ROW are considered to have secondary impacts. Conversely, an analysis of secondary impacts is not required if the entire wetland is directly impacted because there is no remaining wetland area in which secondary impacts could occur. Also, secondary impacts are not considered within existing ROW since these wetlands are already considered indirectly impacted (e.g., wetlands adjacent to an existing highway).

For the Fort Hamer Alternative, secondary impacts were considered for wetlands adjacent to the new bridge and roadway construction since no infrastructure currently exists in these areas. No secondary impacts were considered for the Rye Road Alternative since all direct impacts would occur in existing ROW adjacent to existing roadway and bridge structures.

#### 3.2.1 FORT HAMER ALTERNATIVE

Because a temporary work trestle may be used to construct this alternative, the potential wetland impacts have been separated into permanent and temporary impacts.

#### Permanent Impacts

**Table 7** summarizes the unavoidable permanent wetland impacts that would result from implementation of the Fort Hamer Alternative. A total of 3.06 acres of wetlands would be directly impacted by the construction of this alternative; this includes 2.05 acres of dredge/fill impacts and 1.01 acres of shading impacts (2.05 + 1.01 = 3.06). An additional 1.28 acres of wetlands are considered to have secondary impacts based on SWFWMD criteria. Thus, the Fort

Hamer Alternative would result in 4.34 acres of permanent wetland impacts (3.06 + 1.28 = 4.34). All of these impacts would require compensatory mitigation.

				Direct Impact Acres		Secondary	Total
Wetland	FLUCFCS Classification <sup>1</sup>	FWS Classification <sup>2</sup>	Description	Dredge/ Fill	Shading	Impact Acres	Impact Acres
	617	PFO1C	Mixed Wetland Hardwoods	0.50	0.00	0.14	0.64
Wetland 1	631	PSS1C	Wetland Scrub	1.48	0.00	0.05	1.53
		Sub-total Wetland	1	1.98	0.00	0.19	2.17
	631	E2SS3A	Wetland Scrub	0.01	0.10	0.04	0.15
Wetland 2	642	E2EM1P	Saltmarsh	0.01	0.12	0.22	0.35
		Sub-total Wetland	2	0.02	0.22	0.26	0.50
	612	E2SS3N	Mangroves	0.01	0.05	0.05	0.11
Wetland 3	615	PFO1P	Stream & Lake Swamp (Bottomland)	0.01	0.21	0.22	0.44
	642	E2EM1N	Saltmarsh	0.03	0.50	0.51	1.04
	Sub-total Wetland 3				0.76	0.78	1.59
Wetland 4	642	E2EM1N	Saltmarsh	0.0003	0.03	0.06	0.09
wettallu 4		Sub-total Wetland	0.0003	0.03	0.06	0.09	
			Total	2.05	1.01	1.28	4.34

 TABLE 7

 PERMANENT WETLAND IMPACT SUMMARY – FORT HAMER ALTERNATIVE

<sup>1</sup> FDOT, 1999.

<sup>2</sup> Cowardin, *et al.*, 1979.

Totals may not add due to rounding.

Shading impacts from low bridges (i.e., bridges with a height to width ratio of less than 0.7) have been shown to result in decreased vegetative growth beneath the bridge (Broome *et al.*, 2005). Approximately 48 percent of the proposed Fort Hamer Alternative bridge would have a height-to-width ratio of 0.7, including the structure over the saltmarsh surrounding the peninsula between the north and south shorelines of the river. The remaining 52 percent of the bridge would have a height-to-width ratio between 0.4 and 0.7. The extent of wetland shading for the Fort Hamer Alternative bridge would be further reduced by the north/south orientation of the bridge, which allows more sunlight beneath the bridge in the early morning and late afternoon hours.

Sparse (less than 10 percent cover) patches of widgeon grass occur beneath the proposed Fort Hamer Alternative bridge, along the north bank of the main river channel adjacent to Wetland 3. Reduced productivity of the widgeon grass is possible in this area due to shading; however, the bridge structure would be approximately 32 feet above the water surface at this location. For this reason, and because of the north/south alignment of the structure, the total impact to widgeon grass as a result of shading is expected to be *de minimis*.

#### **Temporary Impacts**

It is anticipated that a temporary work trestle would be constructed across the Manatee River as part of this alternative. Design details of the trestle would be determined by the contractor (yet to be selected); however, the typical section would be designed based on the weight bearing capacity needed to support the construction equipment. A similar structure used on a recent construction project consisted of a 28-foot-wide timber deck structure supported on steel pipe pilings and steel cross-beam supports. The trestle would be constructed adjacent and parallel to the permanent, two-lane bridge and would remain in place until construction of the bridge deck is completed.

A 28-foot-wide trestle would result in 0.62 acre of temporary shading impacts to vegetated wetlands and temporary *de minimis* fill impacts to wetlands and the open water portion of the Manatee River. It is anticipated that a temporary trestle would create the least amount of impacts to the mangroves, saltmarshes, and shallow portions of the Manatee River compared to other construction methodologies. Construction and use of the temporary trestle should result in insignificant, temporary wetland impacts that would restore naturally after the structure is removed.

#### 3.2.2 RYE ROAD ALTERNATIVE

**Table 8** summarizes the permanent wetland impacts resulting from the Rye Road Alternative. A total of 2.52 acres of wetlands would be directly impacted by this alternative; this includes 2.51 acres of fill and 0.01 acre of shading impacts (2.51 + 0.01 = 2.52). As discussed previously, no secondary wetland impacts are considered for the Rye Road Alternative.

### 3.3 UNIFORM MITIGATION ASSESSMENT METHOD

Wetlands potentially impacted by the Fort Hamer and Rye Road Alternatives were assessed using the Uniform Mitigation Assessment Method (UMAM) pursuant to Chapter 62-345, Florida Administrative Code (F.A.C.). UMAM is a method developed by the Florida Department of Environmental Protection (FDEP) and the Water Management Districts to determine the amount of mitigation needed to offset adverse impacts to wetlands. The methodology was designed to assess functions provided by wetlands, the amount that those functions are reduced by a proposed impact, and the amount of mitigation necessary to offset the proposed functional losses. This method is also used to determine the degree of improvement in ecological value that would be created by mitigation activities. In Florida, the USACE has also adopted UMAM for assessment of wetland impacts and mitigation.

	FLUCFCS	FWS		Direct Imp	oact Acres	Total Impact
Wetland	Classification <sup>1</sup>	Classification <sup>2</sup>	Description	Fill	Shading	Acres
Wetland 5	510	PUB2Jx	Stream (Channelized)	0.06	0.00	0.06
Wetland 6	618	PSS1C	Willow	0.19	0.00	0.19
Wetland 7	510	PUB2Jx	Stream (Channelized)	0.03	0.00	0.03
Wetland 8	510	PUB2Jx	Stream (Channelized)	0.08	0.00	0.08
Wetland 9	615	PFO1C	Stream Swamp (Bottomland)	0.07	0.00	0.07
Wetland 10	615	PFO1C	Stream Swamp (Bottomland)	0.60	0.01	0.61
Wetland 11	510/615	R2UB2/PFO1C	Stream and Stream Swamp (Bottomland)	0.20	0.00	0.20
Wetland 12	510/615	R2UB2/PFO1C	Stream and Stream Swamp (Bottomland)	0.40	0.00	0.40
Wetland 13	510/615	R2UB2/PFO1J	Stream and Stream Swamp (Bottomland)	0.22	0.00	0.22
Wetland 14	615	PFO1J	Stream Swamp (Bottomland)	0.14	0.00	0.14
Wetland 15	630	PFO1C	Wetland Forested Mixed	0.52	0.00	0.52
			Total	2.51	0.01	2.52

 TABLE 8

 PERMANENT WETLAND IMPACT SUMMARY – RYE ROAD ALTERNATIVE

<sup>1</sup> FDOT, 1999.

<sup>2</sup> Cowardin, *et al.*, 1979.

The UMAM assessment includes a Qualitative Characterization (Part 1) as well as a Quantitative Assessment and Scoring (Part 2). The Qualitative Assessment is a basin descriptor of the site being evaluated. The variables described include the following:

- Significant nearby features,
- Water classifications,
- Assessment area size,
- Hydrology and relationship to contiguous off-site wetlands,
- Uniqueness of the assessment area,
- Functions of the assessment area, and
- Wildlife utilization.

The Quantitative Assessment provides a score of the assessment area in both the current condition and theoretical "with impact" condition. The assessment scoring evaluates the following parameters:

- Location and landscape support,
- Water environment, and
- Vegetative community.

For this study, UMAM scores were developed for each wetland potentially affected by the alternatives being considered. **Table 9** shows the representative UMAM scores for the fill/shade impacts and **Table 10** shows the UMAM scores for the secondary impacts. The difference between the existing condition (current) scores and the proposed condition (with) scores for each wetland is then multiplied by the impact acreage to derive the estimated value of functions to fish and wildlife lost as a result of construction and operation of the alternative (**Tables 11** and **12**).

Please note that these calculations are only estimates and are based on existing conditions. The UMAM scores and values presented in Tables 9 through 12 are subject to agency review and may change during the state and federal permitting process.

**Table 13** summarizes the wetland impacts and UMAM functional loss for each build alternative. A total of 4.34 acres of unavoidable wetland impacts for the Fort Hamer Alternative would require mitigation. As shown in Table 13, these 4.34 acres of wetland impacts would result in a UMAM functional loss of 1.60.

The Rye Road Alternative would impact a total of 2.52 acres of wetlands and have a functional loss of 1.28.

It is important to note that all UMAM scores would need to be reviewed and approved by the SWFWMD and USACE and are subject to change during the permitting process.

	TABLE 9	
REPRESENTATIVE UMAM SCORES	<sup>1</sup> FOR WETLANDS (FOR PERMANENT FILL/SHADE IMPACT	S)

	FLUCFCS	FWS		Location Landscape S		Wate Environ		Commu Struct	-	Score (su	m/30)	
Wetland	Classification <sup>2</sup>	Classification <sup>3</sup>	Description	Current	With	Current	With	Current	With	Current	With	Delta
Fort Hamer			· •									
Wetland 1 <sup>4</sup>	617 (Fill)	PFO1C	Mixed Wetland Hardwoods	4	0	7	0	8	0	0.63	0	0.63
	631 (Fill)	PSS1C	Wetland Scrub	4	0	6	0	7	0	0.57	0	0.57
W. 1. 1.0	631 (Fill) 631 (Shade)	E2SS3A	Wetland Scrub	6 6	05	4	03	4	0 0	0.47 0.47	0 0.27	0.47 0.20
Wetland 2	642 (Fill) 642 (Shade)	E2EM1P	Saltmarsh	6 6	0 5	8 8	0 7	7 7	0	0.70 0.70	0 0.40	0.70 0.30
	612 (Fill) 612 (Shade)	E2SS3N	Mangroves	7 7	0 6	8	0 6	8	0	0.77	0 0.40	0.77 0.37
Wetland 3	615 (Fill) 615 (Shade)	PFO1P	Stream Swamp (Bottomland)	7 7	06	8 8	06	7 7	0 0	0.73 0.73	0 0.40	0.73 0.33
	642 (Fill) 642 (Shade)	E2EM1N	Saltmarsh	7 7	06	8 8	06	8 8	0 0	0.77 0.77	0 0.40	0.77 0.37
Wetland 4	642 (Fill) 642 (Shade)	E2EM1N	Saltmarsh (Shoreline)	5 5	04	8 8	0 7	6 6	0 0	0.63 0.63	0 0.37	0.63 0.27
Rye Road Al	ternative	•			•			•	•		•	
Wetland 5	510	PUB2Jx	Stream (Channelized)	5	4	7	6	4	0	0.53	0.33	0.20
Wetland 6	618	PSS1C	Willow	3	0	5	0	5	0	0.43	0.00	0.43
Wetland 7	510	PUB2Jx	Stream (Channelized)	5	4	4	3	4	0	0.43	0.23	0.20
Wetland 8	510	PUB2Jx	Stream (Channelized)	5	4	7	6	6	0	0.60	0.33	0.27
Wetland 9	615	PFO1C	Stream Swamp (Bottomland)	5	4	4	3	7	0	0.53	0.23	0.30
Wetland 10	615	PFO1C	Stream Swamp (Bottomland)	7	0	7	0	7	0	0.70	0.00	0.70
Wetland 11	510/615	R2UB2/PFO1C	Stream and Stream Swamp (Bottomland)	3	2	7	6	7	0	0.57	0.27	0.30
Wetland 12	510/615	R2UB2/PFO1C	Stream and Stream Swamp (Bottomland)	3	2	7	6	7	0	0.57	0.27	0.30
			•••							Continu	ied on n	ext page

W:\12009385\_Fort Hamer Bridge\FEIS\508 Files\Word Files\Appendix D.docx/03/25/14

3-7

Proposed New Crossing of the Manatee River Wetlands Evaluation Report

# TABLE 9 (CONTINUED) REPRESENTATIVE UMAM SCORES<sup>1</sup> FOR WETLANDS (FOR PERMANENT FILL/SHADE IMPACTS)

	FLUCFCS	FWS		Location and Landscape Support				Community Structure		Score (sum/30)		
Wetland	Classification <sup>2</sup>	Classification <sup>3</sup>	Description	Current	With	Current	With	Current	With	Current	With	Delta
Wetland 13	510/615	R2UB2/PFO1J	Stream and Stream Swamp (Bottomland)	3	2	6	5	6	0	0.50	0.23	0.27
Wetland 14	615	PFO1J	Stream and Stream Swamp (Bottomland)	7	0	7	0	6	0	0.67	0.00	0.67
Wetland 15	630	PFO1C	Wetland Forested Mixed	7	0	8	0	7	0	0.73	0.00	0.73

UMAM scores have not been approved by permitting agencies and are subject to change during the permitting process. FDOT, 1999. Cowardin, *et al.*, 1979. 1 2

3

4

Assumes no mitigation required for impacts to open water portion of Wetland 1 (FLUCFCS 530 – Pond) because this pond is being incorporated into the proposed surface water management system. No mitigation is required for shading to unvegetated open surface waters.

3-8

Proposed New Crossing of the Manatee River Wetlands Evaluation Report

 TABLE 10

 REPRESENTATIVE UMAM SCORES' FOR WETLANDS (FOR SECONDARY IMPACTS)

		FWS		Landso	Location & Landscape Support		Water Environment		ınity ure	Score (sum/30)		
Wetland	FLUCFCS <sup>2</sup>	Classification <sup>3</sup>	Description	Current	With	Current	With	Current	With	Current	With	Delta
Wetland	617	PFO1C	Mixed Wetland Hardwoods	4	3	7	7	8	8	0.63	0.60	0.03
1	631	PSS1C	Wetland Scrub	4	3	6	6	7	7	0.57	0.54	0.03
Wetland	631	E2SS3A	Wetland Scrub	6	5	4	4	4	4	0.46	0.43	0.04
2	642	E2EM1P	Saltmarsh	6	5	8	8	7	7	0.70	0.67	0.03
	612	E2SS3N	Mangroves	7	6	8	8	8	8	0.77	0.73	0.04
Wetland 3	615	PFO1P	Stream & Lake Swamp (Bottomland)	7	6	8	8	7	7	0.73	0.70	0.03
	642	E2EM1N	Saltmarsh	7	6	8	8	8	8	0.77	0.73	0.04
Wetland 4	642	E2EM1N	Saltmarsh (Shoreline)	5	4	8	8	6	6	0.63	0.60	0.03

UMAM scores have not been approved by permitting agencies and are subject to change during the permitting process.
 FDOT, 1999.
 Cowardin, *et al.*, 1979.

W:\12009385\_Fort Hamer Bridge\FEIS\508 Files\Word Files\Appendix D.docx/03/25/14

3-9

Proposed New Crossing of the Manatee River Wetlands Evaluation Report

D-70

TABLE 11
UMAM SUMMARY FOR PERMANENT DREDGE/FILL/SHADE WETLAND IMPACTS

Wetland	FLUCFCS Classification <sup>1</sup>	FWS Classification <sup>2</sup>	Description	Delta	Impact Acres	Functional Loss
Fort Hamer Alterna	ative					
	617	PFO1C	Mixed Wetland Hardwoods	0.63 fill	0.50	0.32
Wetland 1	631	PSS1C	Wetland Scrub	0.57 fill	1.48	0.84
			Sub-total – Wetland 1	1.98	1.16	
	631	E2SS3A	Wetland Scrub	0.47 fill 0.20 shade	0.009 0.103	0.004 0.021
Wetland 2	642	E2EM1P	Saltmarsh	0.70 fill 0.30 shade	0.009 0.116	0.006 0.035
			Sub-total – Wetland 2	0.50 shade	0.24	0.07
	612	E2SS3N	Mangroves	0.77 fill 0.37 shade	0.005	0.004
Wetland 3	615	PFO1P	Stream & Lake Swamp ( (Bottomland) 0.		0.009 0.214	0.007
Wething 5	642	E2EM1N	Saltmarsh	0.77 fill 0.37 shade	0.034 0.497	0.026 0.184
		1	Sub-total – Wetland 3		0.81	0.31
Wetland 4	642	E2EM1N	Saltmarsh (Shoreline)	0.63 fill 0.27 shade	0.0003 0.027	0.0002 0.007
, enand .			Sub-total – Wetland 4		0.03	0.01
			Total – Fort Hame	r Alternative	3.06	1.56
Rye Road Alternativ	ve					
Wetland 5	510	PUB2Jx	Stream (Channelized)	0.20	0.06	0.01
Wetland 6	618	PSS1C	Willow	0.43	0.19	0.08
Wetland 7	510	PUB2Jx	Stream (Channelized)	0.20	0.03	0.01
Wetland 8	510	PUB2Jx	Stream (Channelized)	0.27	0.08	0.02
Wetland 9	615	PFO1C	Stream Swamp (Bottomland)	0.30	0.07	0.02
Wetland 10	615	PFO1C	Stream Swamp (Bottomland)	0.70	0.61	0.43
Wetland 11	510/615	R2UB2/PFO1C	Stream and Stream Swamp (Bottomland)	0.30	0.20	0.06

Continued on next page

Proposed New Crossing of the Manatee River Wetlands Evaluation Report

W:\12009385\_Fort Hamer Bridge\FEIS\508 Files\Word Files\Appendix D.docx/03/25/14

3-10

# TABLE 11 (CONTINUED) UMAM SUMMARY FOR PERMANENT DREDGE/FILL/SHADE WETLAND IMPACTS

Wetland	FLUCFCS Classification <sup>1</sup>	FWS Classification <sup>2</sup>	Description	Delta	Impact Acres	Functional Loss
Wetland 12	510/615	R2UB2/PFO1C	Stream and Stream Swamp (Bottomland)	0.30	0.40	0.12
Wetland 13	510/615	R2UB2/PFO1J	Stream and Stream Swamp (Bottomland)	0.27	0.22	0.06
Wetland 14	615	PFO1J	Stream and Stream Swamp (Bottomland)	0.67	0.14	0.09
Wetland 15	630	PFO1C	Wetland Forested Mixed	0.73	0.52	0.38
	2.52	1.28				

FDOT, 1999.
 <sup>2</sup> Cowardin, *et al.*, 1979.

W:\12009385\_Fort Hamer Bridge\FEIS\508 Files\Word Files\Appendix D.docx/03/25/14

3-11

Proposed New Crossing of the Manatee River Wetlands Evaluation Report

TABLE 12 UMAM SUMMARY FOR FORT HAMER ALTERNATIVE SECONDARY WETLAND IMPACTS

Wetland	FLUCFCS Classification <sup>1</sup>	FWS Classification <sup>2</sup>	Description	Delta	Impact Acres	Functional Loss			
	617	PFO1C	Mixed Wetland Hardwoods	0.03	0.14	0.004			
Wetland 1	631	PSS1C	Wetland Scrub	0.03	0.046	0.001			
		•	Sub-total – Wetland 1		0.19	0.005			
	631	E2SS3A	Wetland Scrub	0.03	0.036	0.001			
Wetland 2	642	E2EM1P	Saltmarsh	0.03	0.215	0.006			
		•	Sub-total – Wetland 2		0.25	0.007			
	612	E2SS3N	Mangroves	0.04	0.054	0.002			
Wetland 3	615	PFO1P	Stream & Lake Swamp (Bottomland)	0.03	0.219	0.007			
	642	E2EM1N	Saltmarsh	0.04	0.508	0.02			
		•	Sub-total – Wetland 3		0.78	0.03			
Watland 4	642	E2EM1N	Saltmarsh (Shoreline)	0.03	0.063	0.002			
Wetland 4		•	Sub-total – Wetland 4		0.06	0.002			
	Totals (rounded)1.280.04								

FDOT, 1999.
 <sup>2</sup> Cowardin, *et al.*, 1979.

	Fill/	Shade	Secon	dary	Т	otal
		Functional		Functional		Functional
Wetland	Acres	Loss	Acres	Loss	Acres	Loss
Fort Hamer Alternative						
Wetland 1	1.98	1.16	0.19	0.005	2.17	1.16
Wetland 2	0.24	0.07	0.25	0.007	0.49	0.08
Wetland 3	0.81	0.32	0.78	0.03	1.59	0.34
Wetland 4	0.03	0.01	0.06	0.002	0.09	0.01
Totals (rounded)	3.06	1.56	1.28	0.04	4.34	1.60
Rye Road Alternative				•		•
Wetland 5	0.06	0.01			0.06	0.01
Wetland 6	0.19	0.08			0.19	0.08
Wetland 7	0.03	0.01			0.03	0.01
Wetland 8	0.08	0.02			0.08	0.02
Wetland 9	0.07	0.02			0.07	0.02
Wetland 10	0.61	0.43	No Secondary	y Impacts for	0.61	0.43
Wetland 11	0.20	0.06	Rye Road A	Alternative	0.20	0.06
Wetland 12	0.40	0.12			0.40	0.12
Wetland 13	0.22	0.06			0.21	0.06
Wetland 14	0.14	0.09			0.14	0.09
Wetland 15	0.52	0.38			0.52	0.38
Totals (rounded)	2.52	1.28			2.52	1.28

#### TABLE 13 WETLAND IMPACTS AND UMAM FUNCTIONAL LOSS

Note: Numbers may not add due to rounding.

## 4.1 INTRODUCTION

The Magnuson-Stevens Fishery Conservation and Management Act, as amended through October 11, 1996 (MSFCMA), requires the regional Fishery Management Councils and the Secretary of Commerce to describe and identify Essential Fish Habitat (EFH) for species under federal Fishery Management Plans. EFH is defined in the MSFCMA as "those waters and substrate necessary to fish for spawning, breeding, feeding, or growth to maturity." The term "fish" includes finfish, crabs, shrimp, and lobsters in the Gulf of Mexico region. On April 23, 1997 [62 Federal Register (FR) 19723], the National Marine Fishery Service (NMFS) issued proposed regulations containing guidelines for the description and identification of EFH in fishery management plans, adverse impacts on EFH, and actions to conserve and enhance EFH. These rules were revised and finalized on January 22, 2002 (67 FR 2343). The regulations also provide a process for NMFS to coordinate and consult with federal and state agencies on activities that may adversely affect EFH. The purpose of the rule is to assist in describing and identifying EFH, minimize adverse effects on EFH, and identify other actions to conserve and enhance EFH. The purpose of the coordination and consultation provisions is to specify procedures for adequate consultation with NMFS on activities that may adversely affect EFH.

### 4.2 PREVIOUS EFH CONSULTATION

A new crossing of the Manatee River at Fort Hamer Road and Upper Manatee River Road was previously studied by the Federal Highway Administration (FHWA) and the FDOT from 1999 through 2006. In August 1999, as part of the NEPA documentation for the FHWA/FDOT study, the NMFS provided information that specific wetlands in the project area were identified as EFH. In August 2001, in their response to the draft WER for the FDOT project, the NMFS noted that the WER adequately described the fishery resources and habitats in the project area and adequately described the potential adverse impacts associated with the Proposed Action. The NMFS also noted that the WER identified shading impacts to vegetated wetlands but that the FDOT anticipated providing mitigation only for filling of wetlands. In their Preliminary EFH Conservation Recommendation, the NMFS stated that compensatory mitigation should be provided for lost and reduced wetland functions resulting from filling and shading. Copies of correspondence from the NMFS for the FHWA/FDOT Fort Hamer Bridge project are contained in Appendix C.

### 4.3 CURRENT EFH COORDINATION

In July 2010, the USCG provided the NMFS with a Notice of Intent (NOI) to prepare the EIS for the proposed Fort Hamer Bridge and NMFS was invited to be a cooperating agency for the EIS preparation (75 FR 39555). The NMFS responded that they were unable to be a cooperating

agency but would participate in meetings, field investigations, and review of project documents (see correspondence in Appendix C). The Draft EIS (DEIS) for the proposed action was released for public review on July 5, 2013. A copy of the WER was provided as Appendix D of the DEIS. On July 24, 2013, the USCG initiated MSFCMA consultation with the NMFS.

On August 8, 2013 the NMFS responded with comments on the DEIS and WER and requested additional information for NMFS' review. In emails dated August 27 and 29, 2013, the NMFS requested additional information regarding project-related impacts to estuarine resources. In a letter dated September 18, 2013, the USCG provided responses to the NMFS' comments. On October 2, 2013 the NMFS requested additional information regarding project impacts and construction methodology. A response to this request was provided to NMFS on October 9, 2013. On December 16, 2013, the NMFS issued a concurrence letter to the USCG, thus concluding MSFCMA consultation. Copies of correspondence with the NMFS are included in Appendix C.

# 4.4 EXISTING EFH RESOURCES

The Gulf of Mexico Fisheries Management Council (GMFMC) separates EFH into marine and estuarine components. In marine waters of the Gulf of Mexico, EFH is defined as all marine waters and substrates (mud, sand, shell, rock, hardbottom, and associated biological communities) from the shoreline to the seaward limit of the Exclusive Economic Zone. For the estuarine component, EFH is defined as all estuarine waters and substrates (mud, sand, shell, rock, and associated biological communities), including the sub-tidal vegetation (seagrasses and algae) and adjacent inter-tidal vegetation (marshes and mangroves) (GMFMC, 1998). Thus, all tidal waters and substrates within the Manatee River and adjoining wetlands, including inter-tidal zones, are considered estuarine EFH by the GMFMC.

Specific EFH within the Fort Hamer Alternative includes Wetland 2, Wetland 3, Wetland 4, and River 1 (the Manatee River). As previously described, these wetlands and surface waters contain a mixture of scrub-shrub, creeks, mangrove swamps, stream and lake swamps, saltwater marshes, exotic wetland hardwoods, and open water (riverine) habitats. Several fish, mollusk, and other invertebrate species may use this EFH as juveniles or adults and several species may require low-salinity habitats such as needlerush marshes and oligohaline creeks during early life history stages. Submerged aquatic vegetation and shallow sub-tidal areas have also been identified as important nursery and foraging habitat for a number of economically important species including spotted seatrout (*Cynoscion nebulosus*), snook (*Centropomus undecimalis*), and red drum (*Sciaenops ocellatus*).

The Rye Road Alternative is located approximately 4 miles east (upstream) of the Fort Hamer Alternative. The open water portions of the Manatee River (River 2) and adjacent wetlands (Wetland 10) within the Rye Road Alternative are freshwater; however, daily water elevations may be affected by tidally influenced, tailwater events downstream of this location. No EFH is present within this alternative, but it is located upstream from EFH that has been identified by NMFS as important nursery and foraging habitat for a number of economically important fish species.

The GMFMC has identified and described EFH for 55 representative managed species and the coral complex. Species accounts of each of the 55 representative managed species and the coral complex were reviewed to assess the potential occurrence of these species within the Fort Hamer Alternative Study Area during any stage of their life cycle. **Table 14** lists each of these species and its potential to occur in the Fort Hamer Alternative Study Area. Of the 55 representative fish, shrimp, and crab species listed by the GMFMC, three are considered to have a high potential to occur within the study area. These are the pink shrimp (*Penaeus duorarum*), red drum, and gray snapper (*Lutjanus griseus*). The remaining 52 representative species and the coral complex are considered to have a low to no potential to occur within the study area.

Fishery Management Plan	Species	Potential Occurrence Within Study Area <sup>2</sup>	Comments
	Brown shrimp		More common in central and
	(Farfantepenaeus aztecus)	None	western Gulf of Mexico.
Shrimp	White shrimp ( <i>Liptopenaeus</i> setiferus)	None	More common in central and western Gulf of Mexico.
Sininp	Pink shrimp (F. duorarum)	High	Occurs throughout Tampa Bay/Boca Ciega Bay.
	Royal red shrimp ( <i>Pleoticus</i> robustus)	None	An off-shore/deep-water species (180 – 730 meters).
Red Drum	Sciaenops ocellatus	High	Occurs throughout Tampa Bay and the Manatee River.
	King mackerel (Scomberomorus cavalla)	None	An off-shore species.
Coastal Migratory Pelagic Resources	Spanish mackerel (S. maculatus)	Low	An off-shore or near shore species; juveniles may inhabit estuarine areas but are not estuarine- dependent.
	Cobia (Rachycentron canadum)	Low	An off-shore/deep-water species; juveniles may inhabit estuarine areas but are not estuarine- dependent.
Stone Crab	Florida stone crab ( <i>Menippe mercenaria</i> )	Low	Prefers higher salinities.
	Gulf stone crab (M. adina)	Low	Prefers higher salinities.
Spiny Lobster	Spiny lobster ( <i>Panulirus argus</i> )	None	Preferred habitat is off-shore coral reefs and seagrasses.
	nodife)		Preferred habitat is off-shore coral reefs.
Coral and Coral Reef	Multiple groups/species	None	Potential for scattered specimens.

TABLE 14GULF OF MEXICO EFH – MANAGED SPECIES1POTENTIAL OCCURRENCE WITHIN THE FORT HAMER ALTERNATIVE STUDY AREA

#### Continued on next page

# TABLE 14 (CONTINUED)GULF OF MEXICO EFH – MANAGED SPECIES1POTENTIAL OCCURRENCE WITHIN THE FORT HAMER ALTERNATIVE STUDY AREA

Fishery Management Plan	Species	Potential Occurrence Within Study Area <sup>2</sup>	Comments	
Reef Fish	Red grouper ( <i>Epinephelus morio</i> )	None	Generally an off-shore species.	
	Black grouper ( <i>Mycteroperca bonaci</i> )	None	Generally an off-shore species.	
	Gag grouper (M. microlepis)	Low	Prefer high salinities.	
	Scamp (M. phenax)	None	Prefer deeper waters (12 – 189 meters).	
	Red snapper ( <i>Lutjanus</i> campechanus)	None	Prefer deeper waters (17 – 200 meters).	
	Vermillion snapper ( <i>Rhomboplites aurorubens</i> )	None	Prefer deeper waters (20 – 200 meters).	
	Gray snapper (L. griseus)	High	Postlarvae and juvenile found in most estuarine habitats.	
	Yellowtail snapper (Ocyurus chrysurus)	None	Little information available. Juveniles found in <i>Thalassia</i> beds and mangrove roots.	
	Lane snapper (L. synagris)	None	Found in mangrove and grassy estuarine areas.	
Reef Fish (continued)	Greater amberjack ( <i>Seriola dumerili</i> )	None	An off-shore species.	
	Lesser amberjack (S. <i>fasciata</i> )	None	An off-shore species.	
	Tilefish (Lopholatilus chamaeleonticeps)	None	An off-shore/deep-water species.	
	Gray triggerfish (Balistes capriscus)	None	An off-shore species.	

<sup>1</sup> GMFMC, 1998.

Ratings are None, Low, and High and are based on habitat suitability and species' range as follows:

None – Suitable habitat does not occur within the study area. The species is commonly known to not exist in the area.

Low – Marginally suitable habitat exists within the study area, and the study area is within the species' range, or, suitable habitat exists within the study area; however, the study area is at the edge of the species' range.

High – Suitable habitat exists within the study area, and the study area is within the species' range. The species is commonly known to exist in the area.

None of the 55 representative managed species and coral complex has the potential to occur within the Rye Road Alternative Study Area due to its freshwater component (i.e., lack of saltwater and estuarine habitats).

### 4.5 **POTENTIAL EFH IMPACTS**

As described previously, Wetlands 2, 3, 4, and River 1 (Manatee River) within the Fort Hamer Alternative qualify as EFH. As shown in **Table 15**, the Fort Hamer Alternative would impact 0.16 acre of EFH due to fill and 1.01 acres of vegetated EFH due to shading. The Rye Road Alternative would not affect habitats designated as EFH.

Wetland	FLUCFCS <sup>1</sup>	FWS Classification <sup>2</sup>	Description	Impact Type	Wetland Impact (Acres)
Wetland 2	631	E2SS3A	Wetland Scrub	Shading Fill	0.10 0.01
	642	E2EM1P	Saltmarsh	Shading Fill	0.12 0.01
		0.24			
Wetland 3	612	E2SS3N	Mangroves	Shading Fill	0.05 0.01
	615	PF01P	Stream and Lake Swamp (Bottomland)	Shading Fill	0.21 0.01
	642	E2EM1N	Saltmarsh	Shading Fill	0.50 0.03
		0.81			
Wetland 4	642	E2EM1N	Saltmarsh (Shoreline)	Shading Fill	0.03 0.0003
		0.03			
River 1a	510	E1UB2L	Manatee River (Open Water)	Shading Fill	0.06 0.06
River 1b	510	E1UB2L	Manatee (Open Water)	Fill	0.03
		0.15			
	1.23				

TABLE 15EFH IMPACT SUMMARY – FORT HAMER ALTERNATIVE

<sup>1</sup> FDOT, 1999.

<sup>2</sup> Cowardin, *et al.*, 1979.

Note: Numbers may not add due to rounding.

#### 4.5.1 FORT HAMER ALTERNATIVE

The presence of bridge pilings/footings within the wetlands and open water portion of the Manatee River would result in 0.16 acre of fill. These impacts are not expected to adversely affect populations of red drum, gray snapper, pink shrimp, stone crab, and their prey populations.

A total of 1.01 acres of Wetlands 2, 3, and 4 would be subjected to permanent shading impacts from the bridge (all of which qualifies as designated EFH). These impacts would not affect the hydrology of the affected wetlands but may result in a decrease of vegetation and secondary productivity beneath the bridge. As stated previously, approximately 48 percent of the structure would have a height-width ratio of 0.7 or greater, including that portion of the structure over the saltmarsh and mangroves in Wetland 3. The mid-point of the bridge, and consequently the highest part of the bridge, occurs over these marsh/mangrove habitats and allows stormwater to flow in equal volumes from the bridge to the stormwater ponds located at each end of the structure. Thus, 75 percent of the total permanent shading area (0.76 acre of the 1.01 acres) occurs beneath that portion of the bridge with a height-width ratio of 0.7 or greater. The remaining 25 percent of shading area (0.25 acre) occurs beneath portions of the bridge with a height-width ratio of less than 0.7.

Broome et al. (2005) reported that above-ground biomass, stem height, stem count, number of flowers, and basal area were greatly reduced beneath bridges at height-width ratios less than 0.5. At a height-width ratio of 0.68 adverse bridge shading effects on vegetation were still detected although greatly diminished. Likewise, they showed a strong correlation of bridge height-width ratio with secondary productivity with benthic invertebrate density and diversity significantly lower beneath bridges with a height-width ratio less than 0.7. Broome et al. (2005) concluded: "Data indicates that shading by bridges having height-width ratios greater than 0.7 do not adversely impact the productivity or function of the underlying marsh..." Based on this analysis, the 0.25 acre of permanent shading area beneath the proposed bridge would be expected to result in reduced productivity and ecological function beneath the bridge. The remaining 0.76 acre of shading would have minimally reduced productivity and function. Shading impacts beneath the bridge may be further reduced due to the north-south orientation of the bridge; more sunlight will be present under the bridge during the morning and late afternoon hours compared to a bridge with an east-west axis. Based on this information, we conclude that the 1.01 acres of permanent shading beneath the bridge will have minimal adverse effects to red drum, gray snapper, pink shrimp, and stone crab populations and their prey species.

The temporary work trestle described previously would result in 0.62 acre of temporary shading impacts to wetlands. These impacts are expected to be minimal and should restore naturally following removal of the structure.

Water quality degradation could affect designated EFH within the Fort Hamer Alternative Study Area. To minimize potential water quality impacts, the project would be constructed in accordance with all permit conditions for maintaining water quality during construction and during operation of the facility. All stormwater runoff from the roadway and bridge structure would be directed to stormwater treatment ponds; no stormwater runoff would be directly discharged to the Manatee River or adjacent wetlands. For these reasons, no water quality induced adverse impacts to EFH or EFH-dependent species are anticipated for the Fort Hamer Alternative.

#### 4.5.2 RYE ROAD ALTERNATIVE

The Rye Road Alternative would not have direct fill or shading impacts to EFH; however, water quality degradation could affect downstream habitats designated as EFH. Currently, little to no stormwater treatment occurs for the roadways that comprise the Rye Road Alternative. However, currently state permitting criteria require the construction and maintenance of a stormwater conveyance and treatment system for new impervious roadway areas. Locations and other details of the stormwater treatment system would be developed during project design if this alternative were advanced. To minimize potential water quality impacts, this alternative would be constructed in accordance with all permit conditions for maintaining water quality during construction and operation of the facility. All stormwater runoff from the roadway and bridge structures would be directed to stormwater treatment ponds; no stormwater runoff would be directly discharged to the Manatee River or adjacent wetlands. For these reasons, no water quality induced adverse impacts to EFH or EFH-dependent species are anticipated for the Rye Road Alternative.

# Section 5.0 CONCEPTUAL MITIGATION

Both the Fort Hamer Alternative and the Rye Road Alternative would result in unavoidable wetland impacts to freshwater and/or estuarine wetland habitats. Regardless of the build alternative ultimately constructed, wetland impacts resulting from construction of the project are required to be mitigated to satisfy all mitigation requirements of United States Code (U.S.C.) 1344 and Part IV, Chapter 373 Florida Statutes (F.S.). The mitigation would need to be sufficient to offset the UMAM functional loss resulting from the wetland impacts and to offset the loss of value and functions resulting from impacts to EFH.

At present, there are no permitted wetland mitigation banks or in-lieu fee program serving the study area of either build alternative; therefore, mitigation through these options is not available. For this reason, a conceptual mitigation plan was created to offset the unavoidable impacts to wetlands that would result from construction of either build alternative. However, the status of available mitigation banks and mitigation credits would be reassessed as this project moves forward into design and permitting.

Conceptual mitigation for either build alternative consists of the creation of wetland habitats. The primary mitigation area is located within a 229-acre vacant parcel of land known as the Hidden Harbor Tract on the north side of the river and east of Fort Hamer Road. This site is located approximately 3,700 feet east of the Fort Hamer Park (**Figure 9**). The area had been in agricultural cultivation until 2004 when it was purchased by the Manatee County Board of County Commissioners. The site has not been planted with row crops since the purchase, but is maintained by occasional mowing activities.

The area to be converted for wetland mitigation is currently fallow crop land that was previously used for growing tomatoes. Bed rows are still visible and dominated by cogon grass (*Imperata cylindrical*). Associate species observed in this area include saltbush, bushy broomsedge (*Andropogon glomeratus*), rattlebox (*Sesban spp.*), and docks (*Rumex spp.*).

In its current state, the proposed mitigation site provides little habitat for wildlife. Feral hogs were observed in the fallow crop land and several species of avian raptors were observed flying overhead; however, the fields do not provide the diversity of habitats preferred by most species. Once the proposed mitigation is constructed, a mosaic of habitats would be available for wading birds, amphibians, reptiles, and other wetland-dependent species.

Hydrology on the site is maintained by rainfall, except for a small portion on the northeast side of the mitigation site, which borders an unnamed tributary to Gamble Creek. A shallow tidal overflow from this tributary enters the proposed mitigation site at this location and would be incorporated into the mitigation design.



# 5.1 FORT HAMER ALTERNATIVE

The conceptual wetland mitigation for the Fort Hamer Alternative consists of three mitigation areas (Mitigation Areas A, B, and C). Mitigation Area A is located on the south side of the Manatee River immediately adjacent to Wetland 2 and east of the proposed roadway and bridge approach. The area to be converted for wetland mitigation is predominantly disturbed oak hammock dominated by live oak and Brazilian pepper. Mitigation activities to be performed in this area include creation of approximately 0.3 acre of tidal saltmarsh that is hydrologically connected to Wetland 2 and the Manatee River. The area would be excavated below the mean high water elevation and planted with black needle rush and leather fern.

Mitigation Area B is located in the Hidden Harbor site on the north side of the river. In Mitigation Area B, 0.2 acre of mangrove wetland and 1.8 acres of saltmarsh would be created by excavating uplands to approximately 1.5 feet below the mean high water elevation and hydrologically connecting it to the tidal portion of an unnamed tributary of Gamble Creek. Red and black mangroves would be planted in a zone between the tidal creek and saltmarsh. The saltmarsh portion of this wetland would be intertidal and planted with species adapted for oligohaline conditions, including black needlerush and leather fern. The saltmarsh would also contain a sub-tidal pool, which would hold approximately 12 to 14 inches of water at low tide.

Mitigation Area C is also located in the Hidden Harbor site adjacent to Mitigation Area B. Mitigation Area C would consist of 2.2 acres of mixed, forested wetland hardwoods created by excavating uplands to 6 inches below the seasonal high groundwater elevation and hydrologically connecting it to upstream freshwater flow from an unnamed tributary of Gamble Creek. At seasonal high water, the mitigation area would hold approximately 6 inches of water. The mixed wetland hardwoods mitigation site would be planted with laurel oak, American elm, and red maple. A transitional boundary between uplands and wetlands would be planted with buttonbush, wax myrtle, and saltbush.

# 5.2 RYE ROAD ALTERNATIVE

Proposed mitigation activities at the Hidden Harbor site for the Rye Road Alternative include the construction of approximately 3.4 acres of mixed, forested wetland hardwoods at Mitigation Area C. The mixed wetland hardwoods would be created by excavating uplands to approximately 6 inches below the seasonal high groundwater elevation and hydrologically connecting it to upstream freshwater flow from the unnamed tributary of Gamble Creek. At seasonal high water, the mitigation area would hold approximately 6 inches of water. The mixed wetland hardwoods mitigation site would be planted with laurel oak, American elm, and red maple. A transitional boundary between uplands and wetlands would be planted with buttonbush, wax myrtle, and saltbush.