

DEPARTMENT OF THE ARMY JACKSONVILLE DISTRICT CORPS OF ENGINEERS 10117 PRICESS PALM AVENUE, SUITE 120 TAMPA, FLORIDA 33610

August 20, 2020

Regulatory Division West Permits Branch Tampa Permits Section SAJ-2019-03604 (NW-PTR)

Ms. Sia Mollanazar, P.E. Manatee County Public Works 1022 26th Avenue East Bradenton, Florida 34208 Via Email: <u>sia.mollanazar@mymanatee.org</u>

Dear Ms. Mollanazar:

The U.S. Army Corps of Engineers (Corps) assigned your application for a Department of the Army permit, which the Corps received on May 01, 2020, the file number SAJ-2019-03604. A review of the information and drawings provided indicates that the proposed work would result in 0.011 acre of impacts to Waters of the United States with the construction of the sidewalk and pedestrian bridge. The project is located along 26th Ave. East, from 27th Street to Sugar Creek Country Club at Section 32 Township 34 S, Range 18 E, Bradenton, Manatee County, Florida.

Your project, as depicted on the enclosed drawings, is authorized by Nationwide Permit (NWP) Number 14 – *Linear Transportation Projects*. In addition, project specific conditions have been enclosed. This verification is valid until **March 18, 2022**. Furthermore, if you commence or are under contract to commence this activity before the date that the relevant nationwide permit is modified or revoked, you will have 12 months from the date of the modification or revocation of the NWP to complete the activity under the present terms and conditions of this nationwide permit. Please access the U.S. Army Corps of Engineers' (Corps) Jacksonville District's Regulatory Internet page to access Internet links to view the Final Nationwide Permits, Federal Register Vol. 82, dated January 6, 2017, specifically pages 1983 to 2008, and the table of Regional Conditions. The Internet page address is:

http://www.saj.usace.army.mil/Missions/Regulatory.aspx

Please be aware this Internet address is case sensitive and should be entered as it appears above. Once there you will need to click on "Source Book"; and, then click on "Nationwide Permits." These files contain the description of the Nationwide Permit authorization, the Nationwide Permit general conditions, and the regional conditions,

which apply specifically to this verification for NWP 14. Enclosed is a list of the six General Conditions, which apply to all Department of the Army authorizations. You must comply with all of the special and general conditions and any project specific condition of this authorization or you may be subject to enforcement action. In the event you have not completed construction of your project within the specified time limit, a separate application or re-verification may be required.

The following **Special Conditions** are included with this verification:

1. **Reporting Address:** The Permittee shall submit all reports, notifications, documentation and correspondence required by the general and special conditions of this permit to either (not both) of the following addresses:

a. For electronic mail (preferred): <u>SAJ-RD-Enforcement@usace.army.mil</u> (not to exceed 15 MB).

b. For standard mail: U.S. Army Corps of Engineers, Regulatory Division, Enforcement Section, P.O. Box 4970, Jacksonville, FL 32232-0019.

The Permittee shall reference this permit number, SAJ-2020-01139 (GP-PTR), on all submittals.

2. **Commencement Notification:** Within 10 days from the date of initiating the work authorized by this permit the Permittee shall submit a completed "Commencement Notification" Form (Attachment A).

3. **As-Built Certification:** Within 60 days of completion of the work authorized by this permit, the Permittee shall submit as-built drawings of the authorized work and a completed "As-Built Certification By Professional Engineer" form (Attachment B) to the Corps. The as-built drawings shall be signed and sealed by a registered professional engineer and include the following:

- a. A plan view drawing of the location of the authorized work footprint, as shown on the permit drawings, with transparent overlay of the work as constructed in the same scale as the permit drawings on 8½-inch by 11-inch sheets. The plan view drawing should show all "earth disturbance," including wetland impacts and water management structures.
- b. A list of any deviations between the work authorized by this permit and the work as constructed. In the event that the completed work deviates, in any manner, from the authorized work, describe on the attached "As-Built Certification By Professional Engineer" form the deviations between the work authorized by this permit and the work as constructed. Clearly indicate on the as-built drawings any deviations that have been listed. Please note that the depiction and/or description of any deviations on the drawings and/or "As-Built Certification By Professional Engineer" form does not constitute approval of any deviations by the Corps.

c. Include the Department of the Army permit number on all sheets submitted.

4. **Agency Changes/Approvals:** Should any other agency require and/or approve changes to the work authorized or obligated by this permit, the Permittee is advised a modification to this permit instrument is required prior to initiation of those changes. It is the Permittee's responsibility to request a modification of this permit from the Tampa Permits Section. The Corps reserves the right to fully evaluate, amend, and approve or deny the request for modification of this permit.

5. **Temporary Wetland Impacts:** Within 30 days from the date of completing the work authorized by this permit, the Permittee shall restore 0.001 acre of temporary wetland impacts as detailed on sheet no. 13 of 26 to pre-existing contours, elevations, vegetation, habitat type, and hydrology.

6. **Posting of Permit:** The Permittee shall have available and maintain for review a copy of this permit and approved plans at the construction site.

7. Cultural Resources/Historic Properties:

a. No structure or work shall adversely affect impact or disturb properties listed in the *National Register of Historic Places* (NRHP) or those eligible for inclusion in the NRHP.

b. If during the ground disturbing activities and construction work within the permit area, there are archaeological/cultural materials encountered which were not the subject of a previous cultural resources assessment survey (and which shall include, but not be limited to: pottery, modified shell, flora, fauna, human remains, ceramics, stone tools or metal implements, dugout canoes, evidence of structures or any other physical remains that could be associated with Native American cultures or early colonial or American settlement), the Permittee shall immediately stop all work and ground-disturbing activities within a 100-meter diameter of the discovery and notify the Corps within the same business day (8 hours). The Corps shall then notify the Florida State Historic Preservation Officer (SHPO) and the appropriate Tribal Historic Preservation Officer(s) (THPO(s)) to assess the significance of the discovery and devise appropriate actions.

c. Additional cultural resources assessments may be required of the permit area in the case of unanticipated discoveries as referenced in accordance with the above Special Condition ; and if deemed necessary by the SHPO, THPO(s), or Corps, in accordance with 36 CFR 800 or 33 CFR 325, Appendix C (5). Based, on the circumstances of the discovery, equity to all parties, and considerations of the public interest, the Corps may modify, suspend or revoke the permit in accordance with 33 CFR Part 325.7. Such activity shall not resume on non-federal lands without written authorization from the SHPO for finds under his or her jurisdiction, and from the Corps.

d. In the unlikely event that unmarked human remains are identified on non-federal lands, they will be treated in accordance with Section 872.05 Florida Statutes. All work and ground disturbing activities within a 100-meter diameter of the unmarked human remains shall immediately cease and the Permittee shall immediately notify the medical examiner, Corps, and State Archeologist within the same business day (8-hours). The Corps shall then notify the appropriate SHPO and THPO(s). Based, on the circumstances of the discovery, equity to all parties, and considerations of the public interest, the Corps may modify, suspend or revoke the permit in accordance with 33 CFR Part 325.7. Such activity shall not resume without written authorization from the State Archeologist and from the Corps.

8. **Turbidity Barriers:** Prior to the initiation of any of the work authorized by this permit, the Permittee shall install floating turbidity barriers with weighted skirts that extend to within 1 foot of the bottom around all work areas that are in, or adjacent to, surface waters. The turbidity barriers shall remain in place and be maintained until the authorized work has been completed and all suspended and erodible materials have been stabilized. Turbidity barriers shall be removed upon stabilization of the work area.

9. **Erosion Control**: Prior to the initiation of any work authorized by this permit, the Permittee shall install erosion control measures along the perimeter of all work areas to prevent the displacement of fill material outside the work area into waters of the United States. Immediately after completion of the final grading of the land surface, all slopes, land surfaces, and filled areas shall be stabilized using sod, degradable mats, barriers, or a combination of similar stabilizing materials to prevent erosion. The erosion control measures shall remain in place and be maintained until all authorized work is completed and the work areas are stabilized.

10. **Fill Material:** The Permittee shall use only clean fill material for this project. The fill material shall be free from items such as trash, debris, automotive parts, asphalt, construction materials, concrete block with exposed reinforcement bars, and soils contaminated with any toxic substance, in toxic amounts in accordance with Section 307 of the Clean Water Act.

11. Daylight Hours: All activities must be completed during daylight hours.

11. **Manatee Conditions:** The Permittee shall comply with the "Standard Manatee Conditions for In-Water Work – 2011" (Attachment C).

12. **Important Manatee Area (IMA):** Trained observers shall be approved, dedicated and utilized for Manatee observation.

This letter of authorization does not give absolute Federal authority to perform the work as specified on your application. The proposed work may be subject to local building restrictions mandated by the National Flood Insurance Program. You should contact your local office that issues building permits to determine if your site is located in a flood-prone area, and if you must comply with the local building requirements mandated by the National Flood Insurance Program.

If you are unable to access the internet or require a hardcopy of any of the conditions, limitations, or expiration date for the above referenced NWP, please contact me by telephone at 813-769-7072 or at peter.t.romano@usace.army.mil.

Thank you for your cooperation with our permit program. The Corps Jacksonville District Regulatory Division is committed to improving service to our customers. We strive to perform our duty in a friendly and timely manner while working to preserve our environment. We invite you to complete our automated Customer Service Survey at http://corpsmapu.usace.army.mil/cm_apex/f?p=regulatory_survey. Please be aware this Internet address is case sensitive; and, you will need to enter it exactly as it appears above. Your input is appreciated – favorable or otherwise.

Sincerely,

Peter Romano Project Manager

Enclosure:

1. "State of Fla. County of Manatee, Plans of Proposed 26th Ave. East Sidewalk Bradenton, Florida, Proj# 178-0019900," scale as shown, dated 04/29/2020, revised 07/2020, drawn by Manatee Co Public Works Dept. - 26 pages

2. Department of the Army Permit Request - 1 page

3. General Conditions 33 CFR PART 320-330 - 1 page

Attachments:

A. Commencement Notification Form – 1 page

- B. As-Built Certification By Professional Engineer Form 2 pages
- C. Standard Manatee Conditions for In-Water Work 2011 2 pages

Cc: Mr. Grigory Berikhman, Manatee County Public Works Department - grigory.berikhman@mymanatee.org

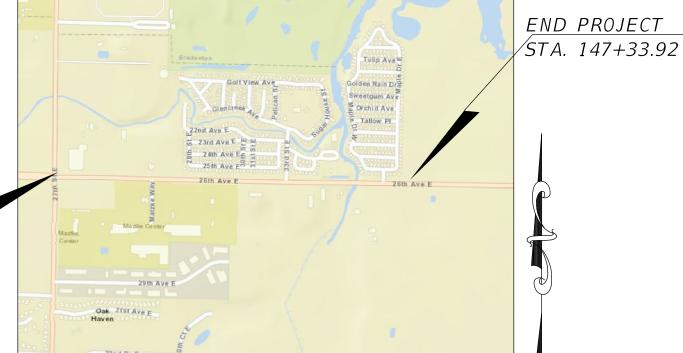
STATE OF FLORIDA

PLANS OF PROPOSED 26TH AVENUE EAST SIDEWALK BRADENTON, FLORIDA PROJECT No. 178-0019900

INDEX OF ROADWAY PLANS

	DESCRIPTION	SHEET NO.
	COVER SHEET	1
	GENERAL NOTES	2-3
	GENERAL NOTES LEGEND/QUANTITIES	4
	TYPICAL SECTIONS	5
	SURVEY CONTROL	6
	PLAN AND PROFILE	7-13
0-0	CROSS SECTIONS	14-20
	CROSS SECTIONS 100 YEAR FLOODPLAIN	21
8	EROSION CONTROL DETAIL	22
	UTILITY ADJUSTMENT	-23-25
	DETAILS	26-27
/	UTILITY DETAIL	-28
	PEDESTRIAN BRIDGE PLAN AND PROFILE	В1
	PEDESTRIAN BRIDGE TYPICAL SECTION	B2

BEGIN PROJECT STA. 107+00.00




N.T.S PROJECT LENGTH IS BASED ON & OF CONSTRUCTION

LENGTH O	F PROJECT				
	LINEAR FEET	MILES			
SIDEWALK	4020.00	0.578			
EXCEPTIONS	0.00	0.00			
GROSS LENGTH OF PROJECT	4020.00	0.578			

	KEY	SHEET	REVISI0
DATE		Ľ	<i>ESCRIPTIO</i>
	_		
	_		
	_		
	_		

THE 2019-20 EDITION OF THE FLORIDA DEPARTMENT OF TRANSPORTATION STANDARD SPECIFICATIONS FOR ROAD AND BRIDGE CONSTRUCTION AND THE 2019-20 EDITION OF THE FLORIDA DEPARTMENT OF TRANSPORTATION TRANSPORTATION DESIGN STANDARDS (ENGLISH UNITS) AND REVISIONS THERETO INCLUDED IN THIS CONTRACT PACKAGE SHALL GOVERN WORK PERFORMED UNDER THIS CONTRACT. http://www.fdot.gov/roadway/DS/18/STDs.shtm





NAVD 88 DATUM

ATTENTION IS DIRECTED TO THE FACT THAT THESE PLANS MAY HAVE BEEN ENLARGED IN SIZE BY REPRODUCTION. THIS MUST BE CONSIDERED WHEN OBTAINING SCALED DATA.



YANRONG FU, P,E, State of Florida Professional Engineer, License No. 69268

This item has been electronically signed and sealed by YANRONOG FU, P.E. on 04/29/2020 using a SHA authentication code.

Printed copies of this document are not considered signed and sealed and the SHA authentication code must be verified on any electronic copies.

SHEET NO.

GENERAL

- ALL CONSTRUCTION ACTIVITIES SHALL BE COORDINATED WITH THE PROJECT MANAGEMENT DIVISION. THE PROJECT MANAGER IS: ANTHONY RUSSO, P.E.
- AND CAN BE REACHED AT (941) 708-7450 EXT. 7349 2. SITE VISITS ARE MANDATORY FOR ALL BIDDERS. THESE SITE VISITS CAN BE ARRANGED THROUGH THE PROJECT MANAGER .
- ALL CONSTRUCTION ON THIS PROJECT SHALL BE IN ACCORDANCE WITH THE LATEST EDITION OF MANATEE COUNTY UTILITY AND TRANSPORTATION STANDARDS AND/OR FDOT "STANDARD SPECIFICATIONS FOR ROAD AND BRIDGE CONSTRUCTION" UNLESS OTHERWISE INDICATED ON THE PLANS.
- 4. VERTICAL CONTROL FOR THIS PROJECT WAS ESTABLISHED BY A MINIMUM OF TWO REFERENCE BENCHMARKS DESCRIBED ON THE "THE NORTH AMERICA VERTICAL DATUM OF 1988", (NAVD '88).
- 5. THE CONTRACTOR SHALL BE RESPONSIBLE FOR MEETING ALL CONDITIONS AND REQUIREMENTS OF ALL PERMITS AND ALL GOVERNING FEDERAL, STATE, AND LOCAL AGENCIES. THE CONTRACTOR SHALL OBTAIN AND PAY FOR ALL REQUIRED PERMITS THAT ARE NOT PROVIDED IN THE BID DOCUMENTS, AT NO ADDITIONAL COST TO THE OWNER.
- THE INFORMATION PROVIDED IN THESE PLANS IS SOLELY TO ASSIST THE CONTRACTOR IN ASSESSING THE NATURE AND EXTENT OF THE CONDITIONS WHICH MAY BE ENCOUNTERED DURING THE COURSE OF WORK, ALL CONTRACTORS ARE DIRECTED, PRIOR TO BIDDING, TH CONDUCT WHATEVER INVESTIGATION THEY MAY DEEM NECESSARY TO ARRIVE AT THEIR OW CONCLUSIONS REGARDING THE ACTUAL CONDITIONS THAT WILL BE ENCOUNTERED, AND DV WHICH THEIR BIDS WILL BE BASED
- THE CONTRACTOR SHALL REVIEW AND VERIFY ALL DIMENSIONS ON THE PLANS AND REVIEW ALL FIELD CONDITIONS THAT MAY AFFECT CONSTRUCTION. SHOULD DISCREPANCIES OCCUR, THE CONTRACTOR SHALL NOTIFY THE ENGINEER TO OBTAIN THE ENGINEER'S CLARIFICATION BEFORE COMMENCING WITH CONSTRUCTION.
- AT LEAST 48 HOURS PRIOR TO ANY EXCAVATION, THE CONTRACTOR SHALL CONTACT SUNSHINE STATE ONE CALL OF FLORIDA AT 1-800-432-4770 OR THE NATIONAL 811 ONE CALL NUMBER WHEN APPLICABLE FOR UTLITY LOCATIONS. THE CONTRACTOR SHALL BE RESPONSIBLE FOR COORDINATING WITH ALL UTLITIES FOR THE POSSIBLE RELOCATION OR THE TEMPORARY MOVEMENT OF ANY EXISTING UTLITIES WITHIN THE RIGHTS-OF-WAY.
- NO WORK, EXCEPT FOR EMERGENCY TYPE, SHALL BE PERFORMED AFTER 7:00 PM AND BEFORE 7:00 AM. FOR ADDITIONAL PROJECT RESTRAINTS, REFER TO SECTION 01310 OF THE SPECIFICATIONS.

SAFETY

- 10. THE CONTRACTOR SHALL BE RESPONSIBLE FOR COMPLIANCE WITH THE FLORIDA TRENCH SAFETY ACT, 90-96, LAWS OF FLORIDA EFFECTIVE OCTOBER 1, 1990 AND THE OCCUPATIONAL SAFETY AND HEALTH ADMINISTRATION EXCAVATION SAFETY TANDARDS, 29 CFR 1926.650, SUBPART P, AS AMENDED. THE CONTRACTOR SHALL INCLUDE IN THE TOTAL BID PRICE ALL COSTS FOR COMPLIANCE WITH THESE REGULATIONS.
- 11. THE CONTRACTOR SHALL USE SHEET PILING, SHEETING, BRACING, ETC., AS REQUIRED IN ALL EXCAVATION AREAS AND CONFORM TO ALL OSHA REQUIREMENTS.
- 12. THE CONTRACTOR SHALL USE ALL NECESSARY SAFETY PRECAUTIONS TO AVOID CONTACT WITH OVERHEAD AND UNDERGROUND UTILITIES, POWER LINES, ETC.
- 13. THESE DRAWINGS DO NOT INCLUDE NECESSARY COMPONENTS FOR CONSTRUCTION SAFETY THIS EXCLUSION DDES NOT ALLEVIATE THE CONTRACTOR FOR PROVIDING A CONTINUOUS SAFE WORKSPACE.

ENVIRONMENTAL

- 14. WHEN A BENTONITE SPILL OR FRACK-OUT OCCURS OR THERE IS A LOSS OF RETURN INDICATING EXCESSIVE SEEPAGE OR LOSS OF DRILLING FLUID, DRILLING MUST BE STOPPED UNTIL THE LOCATION OF THE SPILL IS IDENTIFIED, UNDER NO CIRCUMSTANCES WILL DRILLING CONTINUE WHEN A SPILL IS APPARENT.
- 15. ONCE LOCATED, THE BENTONITE SPILL MUST BE ISOLATED AND SEEPAGE INTO ANY NEARBY WATER BODIES WILL BE BLOCKED DEPENDING ON THE DEGREE OF THE SPILL, THE ISOLATED BENTONITE MUST BE REMOVED MANUALLY OR MECHANICALLY AND DISPOSED OF BY APPROPRIATE MEANS OR REUSED.
- 16. THE CONTRACTOR SHALL PROVIDE AND INSTALL ALL NECESSARY STORM WATER, EROSION, AND SEDIMENTATION CONTROL MEASURES IN ACCORDANCE WITH THE FDEP "FLORIDA STORM AND SECIMENTATION CONTROL MESSORES IN ACCORDANCE MITH THE TUPE FURNES STORE WATER, EROSION AND SECIMENTATION CONTROL INSECTOR'S MANUAL'. IT IS THE RESPONSIBILITY OF THE CONTRACTOR TO CONTROL AND PREVENT EROSION AND TRANSPOR OF SEDIMENT TO SUFFACE DRAINS AND TO DICHES DURING CONSTRUCTION.
- 17. STOCKPILES SHALL BE PROTECTED AT ALL TIMES BY ON-SITE DRAINAGE CONTROLS WHICH PREVENT EROSION OF THE STOCKPILED MATERIAL. CONTROL OF DUST FROM SUCH STOCKPILES IS REQUIRED, DEPENDING UPON THEIR LOCATION AND THE EXPECTED LENGTH OF TIME THE STOCKPILES WILL BE PRESENT. IN NO CASE SHALL ANY STOCKPILED MATERIAL REMAIN AFTER THIRTY (30) CALENDAR DAYS.
- 18. STORM WATER INLETS IN THE VICINITY OF THE PROJECT SHALL BE PROTECTED BY SEDIMENT TRAPS SUCH AS SECURED HAY BALES, SOD, STONE, ETC., WHICH SHALL E MAINTAINED AND MODIFIED AS REQUIRED BY CONSTRUCTION PROGRESS, AND WHICH M BE APPROVED BY THE ENGINEER BEFORE INSTALLATION. THIS WILL BE MAINTAINED TO PREVENT DEGRADATION OF THE WATERS OF THE COUNTY AND STATE.
- 19. SEDIMENT BASINS AND TRAPS, PERIMETER BERMS, SEDIMENT BARRIERS, VEGETATIVE SEDIMENT BASINS AND TRAPS, PERIMETER BERMS, SEDIMENT BARRIERS, VECETATIVE BUFFERS, AND OTHER MESSURES INTENDED TO TRAP SEDIMENT MAD/OR PREVENT THE TRANSPORT OF SEDIMENT ONTO ADJACENT PROPERTIES, OR INTO EXISTING BODIES OF WATER, MUST BE INSTALLED, CONSTRUCTED, OR IN THE CASE OF VECETATIVE BUFFERS, PROTECTED FROM DISTURBANCE, AS A FIRST STEP IN THE LAND ALTERATION PROCESS. SUCH SYSTEMS SHALL BE FULLY OPERATIVE BEFORE ANY OTHER DISTURBANCE OF THE ST BEGINS. EARTHEN STRUCTURES INCLUDING BUT NOT LIMITED TO BERMS, EARTH FILTERS, DAMS OR DIKES SHALL BE STABILIZED AND PROTECTDE FROM DRAINAGE DAMAGE OR EROSION WITHIN ONE (1) WEEK OF INSTALLATION. SITE
- 20. ALL SWALES, DITCHES, AND CHANNELS LEADING FROM THE SITE SHALL BE PROTECTED FROM SILTATION AND EROSION DURING CONSTRUCTION AND BE SODDED WITHIN THREE (3) DAYS OF EXCAVATION.
- 21. SOIL DISPLACED BY CONSTRUCTION WILL BE REMOVED. EROSION CONTROL SHALL B SUPLEMENT AREAS WHICH ARE CONSIDERED ENVIRONMENTALLY SENSITIVE. EROSION CONTROL SYSTEMS SHALL BE REQUIRED FOR ALL WORK WITHIN JURISDICTIONAL AREAS. THESE SYSTEMS MAY INCLUDE STAKED HAY BALES, SILT SCREENS, FILTER FABRIC, AND TURBIDITY SCREENS.
- 22. ALL EROSION AND POLLUTION CONTROL DEVICES SHALL BE CHECKED REGULARLY, ESPECIALLY AFTER EACH RAINFALL AND SHALL BE CLEANED OUT AND/OR REPAIRED AS REQUIRED.
- 23. THE CONTRACTOR SHALL NOT ENTER UPON OR IN ANY WAY ALTER WETLAND AREAS THAT MAY BE ON OR NEAR THE CONSTRUCTION SITE. ALL WORK IN THE WIGHTYO FOR WATER AND/OR WETLANDS IS TO BE PERFORMED IN COMPLIANCE WITH THE ENVIRONMENTAL REGULATION'S AND/OR PERMITS FOR THE SITE. THE CONTRACTOR WILL BE RESPONSIBLE FOR ANY FINES RESULTING FROM HIS VIOLATION OF ANY REGULATIONS OR PERMIT CONDITIONS
- 24. FOR MORE INFORMATION, SEE THE EROSION CONTROL DETAIL SHEET INCLUDED IN THE PLANS.

- 25. ALL CONSTRUCTION ACTIVITIES SHALL BE LIMITED TO WITHIN THE MANATEE COUNTY/FDOT RIGHT-OF-WAY AND/OR EASEMENTS SHOWN ON THE DRAWINGS.
- 26. THE CONTRACTOR SHALL EMPLOY A LAND SURVEYOR REGISTERED IN THE STATE OF FLORIDA TO REFERENCE AND RESTORE PROPERTY CORNER MONUMENTS, PINS, AND LANDMARKS THAT MAY BE DISTURBED BY CONSTRUCTION AT NO ADDITIONAL COST TO THE OWNER.

- 27. THE CONTRACTOR, PRIOR TO CONSTRUCTION AND RESTRICTING ANY TRAFFIC, MUST OBTAIN A RIGHTS-OF-WAY USE PERMIT AND A TRAFFIC CONTROL PLAN. THE CONTRACTOR SHALL OBTAIN ALL REQUIRED PERMITS FROM OTHER GOVERNMENTAL AGENCIES HAVING RELEVANT JURISDICTION. ALL MAINTENANCE AND PROTECTION OF TRAFFIC SHALL BE IN ACCORDANCE WITH THE APPLICABLE REQUIREMENTS OF THE CURRENT FLORIDA DEPARTMENT OF TRANSPORTATION "MANUAL OF TRAFFIC CONTROL AND SAFE PRACTICES". A TRAFFIC CONTROL PLAN SHALL BE SUPPLIED BY THE CONTRACTOR AT THE PRE-CONSTRUCTION
- 28. THE CONTRACTOR SHALL BE RESPONSIBLE FOR REPLACING ALL DAMAGED STORM WATER STRUCTURES, PIPING, ENTRANCE PIPE AND HEADWALLS WHETHER SHOWN ON THE PLANS OR NOT. THE HEADWALLS SHALL BE REPLACED IN ACCORDANCE WITH FDOT STANDARDS.
- 29. IT IS THE RESPONSIBILITY OF THE CONTRACTOR TO ESTABLISH IN THE FIELD THE RIGHT-OF-WAY LINES, BASE LINES, BENCH MARKS (ELEV.), CENTER LINES, AND STATIONING AS REQUIRED TO CONSTRUCT THIS PROJECT.
- 30. THE CONTRACTOR SHALL COORDINATE THE CUTTING OF DRIVEWAYS WITH THE PROPERTY OWNER PRIOR TO CUT. ALL DRIVEWAYS WILL BE IN PASSABLE CONDITION AT THE END OF THE WORK DAY AND FULLY RESTORED PER SECTION 02575.
- 31. A RIGHT OF ENTRY AGREEMENT SHALL BE OBTAINED BY THE PROJECT MANAGER FROM THE PROPERTY OWNER BEFORE ANY DRIVEWAY CONSTRUCTION WORK IS DONE OUTSIDE OF THE RIGHT-OF-WAY OR EASEMENT.

UTILITIES

- 32. LOCATIONS, ELEVATIONS AND DIMENSIONS OF EXISTING UTILITIES, STRUCTURES AND OTHER FEATURES ARE SHOWN TO THE BEST INFORMATION AVAILABLE AT THE TIME OF PREPARATION OF THESE PLANS BUT DO NOT PURPORT TO BE ABSOLUTELY CORRECT. THERE MAY BO OTHER IMPROVEMENTS, UTILITIES, ETC. WHICH ARE WITHIN THE PROJECT AREA AND WHICH HAVE NOT BEEN LOCATED OR IDENTIFIED, MAY NOT BE IN THE EXACT LOCATION SHOWN OR RELICATED SINCE THE PREPARATION OF THESE PLANS. THE CONTRACTOR SHALL VERIFY, PRIOR TO CONSTRUCTION, THE LOCATIONS, ELEVATIONS AND DIMENSIONS OF ALL EXISTING UTILITIES ETUICIDIESE AND OTHER ECALIBEC AUGUSTURE ON THE DIA DIMENSIONS OF ALL EXISTING FINUINC CONSTRUCTIVES AND OTHER FEATURES (WHETHER OR NOT SHOWN ON THE PLANS) THAT MAY EFFECT HIS WORK ALL EXISTING UTLIFTES TO BE EXTENDED, CROSSED OR CONNECTION POINTS SHALL BE EXPOSED PRIOR TO CONSTRUCTION TO VERIFY LOCATION AND ELEVATION. ANY DISCREPANCES OR CONFLICTS FOUND SHALL BE BROUGHT TO THE ENGINEER'S ATTENTION FOR RESOLUTION.
- 33. THE CONTRACTOR SHALL PROTECT ALL EXISTING STRUCTURES, WATER AND SEWER LINES, STORM DRAINS, UTILITIES, DRIVEWAYS, SIDEWALKS, SIGNS, MAIL BOXES, FENCES, TREES, LANDSCAPING, AND ANY OTHER IMPROVEMENT OR FACILITY IN THE CONSTRUCTION AREA. THE CONTRACTOR SHALL REPAR AND/OR REPLACE ANY DAMAGED ITEM DUE TO HIS CONSTRUCTION ACTIVITIES TO EQUAL OR BETTER THAN PRE-CONSTRUCTION CONDITIONS AT NO ADDITIONAL COST TO THE OWNER NO ADDITIONAL COST TO THE OWNER.
- 34. THE CONTRACTOR SHALL USE APPROPRIATE TECHNIQUES, AS APPROVED, RECOMMENDED OR OFFERED BY LORIDA POWER AND LIGHT TO PREVENT UNDERMINING OF POWER POLES DURING CONSTRUCTION. IF HOLDING OF POWER POLES IS RECOMMENDED OR REQUIRED BY THE UTILITY, THE CONTRACTOR SHALL COORDINATE THIS ACTIVITY WITH THE UTILITY AND BEAR ALL RELATED COSTS.
- 35. ANY TEMPORARY SHUTDOWNS FOR MODIFICATIONS OF EXISTING UTILITY SYSTEMS THAT MUST ANT TEMPORARY SHUTDOWNS FOR MODIFICATIONS OF EXISTING UTLITY STSTEMS THAT MOST REMAIN IN SERVICE DURING CONSTRUCTIONS SHALL BE KEPT TO A MINIMUM AND SHALL BE COORDINATED WITH AND APPROVED BY THE MANATEE COUNTY UTLITY OPERATIONS DEPARTMENT IN ACCORDANCE WITH THE CONTRACT DOCUMENTS. IT IS NOTED THAT TEMPORARY SHUTDOWNS MAY BE RESTRICTED TO CERTAIN HOURS AT ANY TIME OF THE DAY OR NIGHT AND WILL BE COMPLETED AT NO ADDITIONAL COST TO THE OWNER.
- 36. FOR WORK BEING DONE ON EXISTING SANITARY SEWER LINES, THE CONTRACTOR SHALL BE RESPONSIBLE FOR MAINTAINING THE FLOW OF ALL SEWAGE DURING CONSTRUCTION, WHICH MAY REQUIRE BY-PASS PUMPING AND/OR PUMPER TRUCKS. THE CONTRACTOR SHALL SUBMIT A DETAILED BY-PASS PUMPING PLAN PER SECTION 02720.
- 37. FOR DEFINITIONS OF EXISTING UTILITY LETTER DESIGNATIONS REFER TO THE FDOT UTILITY ACCOMODATIONS MANUAL LATEST EDITION.

RESTORATION

- 38. ALL RESTORATION WORK PERFORMED THROUGHOUT THE PROJECT SHALL CONFORM TO EXISTING LINES AND GRADES UNLESS SHOWN OTHERWISE.
- 39. ALL DISTURBED GRASSED AREAS SHALL BE SODDED OR SEEDED UNLESS OTHERWISE INDICATED. THE TYPE OF SOD USED TO REPLACE OWNER MAINTAINED AREAS IN RIGHT-OF-WAY SHALL BE COORDINATED WITH THE PROPERTY OWNER.
- 40. ALL CONCRETE THRUST BLOCKS INSTALLED FOR TESTING PURPOSES AND NOT REQUIRED FOR THE OPERATION OF THE PIPELINE SHALL BE REMOVED AND DISPOSED OF BY THE CONTRACTOR, PRIOR TO FINAL ACCEPTANCE, AT NO ADDITIONAL COST TO THE OWNER.
- 41. ASPHALT DRIVES THAT ARE CUT SHALL BE RESTORED PER SECTION 02513.
- 42. CONCRETE DRIVEWAYS OR SIDEWALKS THAT ARE CUT SHALL BE RESTORED TO MATCH EXISTING ACCORDING TO THE CURRENT EDITIONS OF THE FDOT SPECIFICATIONS FOR ROAD AND BRIDGE DESIGN, SECTION 522, AND SECTION 310 OF THE FDOT DESIGN STANDARDS.
- 43. WHENEVER A PERMANENT ROADWAY SURFACE IS NOT PLACED IMMEDIATELY AFTER BACKFILLING AND COMPACTION OF THE NEWLY INSTALLED PIPE LINE IN AREAS WHERE TRAFFIC MUST PASS, THE CONTRACTOR SHALL INSTALL A TEMPORARY SURFACE CONSISTING OF NINE INCHES OF COMPACTED LIME ROCK BASE AND A COAT OF ASPHALT EMULSION. PERMANENT ROADWAY REPAIR SHALL BE PERFORMED A MAXIMUM OF TWENTY-ONE CALENDAR DAYS AFTER THE INITIAL OPEN CUTTING.
- 44. RESTORATION OF CURBS, DRIVEWAYS, SIDEWALKS, AND PLACEMENT OF SOD SHALL BE COMPLETED WITHIN FORTY-FIVE CALENDAR DAYS OF INITIAL DISTURBANCE. OR TWENTY-ONE CALENDAR DAYS OF SUBSTANTIAL COMPLETION, WHICHEVER OCCURS FIRST

CONSTRUCTION

- 45. THE EXHAUST SYSTEM OF ALL GASOLINE AND DIESEL ENGINES SHALL BE EQUIPPED WITH MUFFLERS THAT MEET THE EQUIPMENT MANUFACTURER'S REQUIREMENTS FOR NOISE SUPPRESSION. THE CONTRACTOR SHALL INSTALL NOISE ABATEMENT BAFFLES POSITIONED TO BREAK LINE-OF-SITE FROM THE NOISE SOURCE TO AFFECTED RESIDENCES, AS APPROVED BY THE ENGINEER.
- 46. NO MATERIAL SHALL BE STOCKPILED IN ROADWAYS. ALL DIRT AND DEBRIS SHALL BE REMOVED FROM THE JOB SITE DAILY. ROADS SHALL BE SWEPT DAILY AS PART OF DAILY CLEAN UP.
- 47. THE CONTRACTOR IS TO CONTROL ALL FUGITIVE DUST ORIGINATING ON THIS PROJECT BY WATERING OR OTHER METHODS AS REQUIRED.
- 48. INGRESS AND EGRESS TO ALL THE PROPERTIES IN THE CONSTRUCTION AREA SHALL BE MAINTAINED AT ALL TIMES.
- 49. PRIOR APPROVAL WILL BE REQUIRED FOR REMOVAL OF ANY TREE WITHIN THE CONSTRUCTION AREA.
- 50. THE CONTRACTOR SHALL PROVIDE ALL DEWATERING EQUIPMENT NECESSARY TO KEEP ALL EXCAVATIONS DRY. DEWATERING IS REQUIRED TO 18" BELOW TRENCH BOTTOM.
- 51. ALL PIPING AND FITTINGS USED ON THIS PROJECT SHALL BE AS NOTED ON THE PLANS AND IN THE CONTRACT DOCUMENT AND SHALL BE INSTALLED TO THE LINES AND GRADES SHOWN ON THE PLANS AND PROFILES.

- 52. ALL PIPE SHALL BE COLOR CODED TO CONFORM TO MANATEE COUNTY STANDARDS.
- 53. ALL PIPE AND FITTINGS SHALL BE INSTALLED AS RECOMMENDED BY THE MANUFACTURER AND ALL PIPE JOINTS SHALL BE RESTRAINED WHERE REQUIRED.
- 54. ALL FITTINGS FOR PRESSURE CLASS-RATED PIPE SHALL BE RESTRAINED DUCTILE IRON. RESTRAINED LENGTHS OF PIPE SHALL ADHERE TO THE REQUIREMENTS AS SHOWN ON THE DETAIL SHEETS.
- 55. WHERE IT IS NECESSARY TO DEFLECT PIPE EITHER HORIZONTALLY OR VERTICALLY, PIPE DEFLECTION SHALL NOT EXCEED 75% OF THE MANUFACTURER'S MAXIMUM ALLOWABLE RECOMMENDED DEFLECTION.
- 56. ALL PIPE LENGTHS ARE PLUS OR MINUS AND MAY BE ADJUSTED IN THE FIELD AS REQUIRED. PIPE MEASUREMENTS ARE TO CENTER OF STRUCTURES OR FITTINGS.
- 57. ALL ROCKS OR STONES LARGER THAN SIX INCH DIAMETER SHALL BE REMOVED FROM THE BACKFILL MATERIAL. BACKFILL MATERIAL PLACED WITHIN ONE FOOT OF PIPING AND APPURTENANCES SHALL NOT CONTAIN ANY STONES LARGER THAN TWO INCH DIAMETER.
- 58. ONLY MANATEE COUNTY UTILITY OPERATIONS STAFF ARE AUTHORIZED TO OPERATE VALVES ON COUNTY OWNED AND MAINTAINED UTILITY SYSTEMS.
- 59. ALL PENETRATION OF EXISTING STRUCTURES SHALL BE BY THE MECHANICAL ROTARY CORE BORING METHOD.
- 60. ALL CONCRETE PENETRATED OR DISTURBED SHALL BE COATED WITH TWO COATS OF EPOX
- 61. THE CONTRACTOR, PRIOR TO ANY TEMPORARY WATER SHUT-OFFS DURING WATER MAIN THE-IN, ETC., SHALL NOTIFY THE AFFECTED RESIDENTS BY POSTING INFORMATIONAL SIGNS IN THE NEIGHBORHOOD AT LEAST TWO DAYS (48 HRS) PRIOR TO THE WATER SHUT-OFF. REFERENCE SECTION 01580, PARAGRAPH 1.03 OF THE SPECIFICATIONS. WHEN FEASIBLE, "DOOR HANGERS" SHALL BE DELIVERED TO AFFECTED RESIDENCES AT LEAST TWO DAYS (48 HRS) PRIOR TO WATER SHUT-OFF. FOR LARCE PROJECTS WITH HUNDREDS OF HOMES AFFECTED, THE CONTRACTOR SHALL ALSO MAKE EXELSIVE USE OF THE MEDIA AND SHALL HAVE FRIOR CONTRACTOR SHALL ALSO MAKE EXELSIVE USE OF THE MEDIA AND SHALL HAVE FRIOR CONTRACTOR SHALL ALSO MAKE EXELSIVE USE OF THE MEDIA AND SHALL HAVE FRIOR CONTRACTOR SHALL ALSO MAKE EXELSIVE USE OF THE MEDIA AND SHALL HAVE FRIOR CONTRACTOR SHALL ALSO MAKE EXELSIVE USE OF THE MEDIA AND SHALL HAVE FRIOR CONTRACTOR SHALL ALSO MAKE EXELSIVE DATE NOTIFICATIONS SHALL ALSO FE FAXED TO THE TAMPA TRIBLINE. EROPENTION HERALD, SARABCAT HERALD TRIBLINE, WERD RADO, EMERCENCY COMMUNITY CENTERS. INSPECTIONS, WATER TREATMENT PAINT, WERD RADONE DE LOINE (CONTRACTOR SHALL PAINT) FOR THE AND THE AND THE TAMPATION FOR THE TAMPATION OF THE TAMPA THE PAINT. VATER MANAGER, HELPLINE, CUSTOMER SERVICE, AND THE MANATEE COUNTY UTILITY OPERATIONS DEPARTMENT
- 62. ALL NEW PIPE LINES SHALL BE PIG CLEANED (4" AND LARGER), FLUSHED, PRESSURE TESTED, DISINFECTED AND CERTIFIED PRIOR TO TIE-INS TO EXISTING FACILITIES. THE CONTRACTOR WILL BE ALLOWED TO USE TEMPORARY PLUGS FOR PIG CLEANING AND PRESSURE TESTING.
- 63. ALL TEST POINT PIPING SHALL BE CUT LOOSE FROM THE CORPORATION STOP AND COMPLETELY REMOVED AND DISPOSED OF BY THE CONTRACTOR PRIOR TO FINAL ACCEPTANCE. A CORPORATION STOP PLUG SHALL BE INSTALLED AND THE CORPORATION STOP SHALL REMAIN IN PLACE
- ALL EXISTING MAINS THAT ARE BEING REPLACED SHALL BE ABANDONED IN PLACE UPON ACCEPTANCE AND ACTIVATION OF THE NEW MAINS. ABANDONED MAINS SHALL BE CUT, FILLED WITH GROUT, AND CAPPED. REFER TO SECTION 02064 OF THE SPECIFICATIONS FOR GROUTING OF ABANDONED PIPE.
- 65. WATER MAINS CROSSING OVER OR UNDER SANITARY SEWERS, FORCE MAINS, AND RECLAIMED WATER LINES SHALL BE LAID PER CURRENT EDITION OF "10 STATE STANDARDS" AND MANATER COUNTY UTILITY STANDARDS UNLESS NOTED OTHERWISE ON THE PLANS.
- 66. FIELD CONDITIONS MAY NECESSITATE MINOR ALIGNMENT AND GRADE DEVIATION OF THE PROPOSED UTILITIES TO AVOID OBSTACLES, AS ORDERED BY THE ENGINEER.
- 67. CONTRACTOR SHALL PROVIDE RECORD DRAWINGS IN ACCORDANCE WITH SECTION 14 IN THE CURRENT MANATEE COUNTY UTILITY STANDARDS AT NO COST TO THE OWNER. RECORD DRAWINGS SHALL BE SIGNED & SEALED BY A SURVEYOR CURRENTLY LICENSED BY THE STATE OF FLORIDA. ALL RECORD DRAWING INFORMATION REQUIREMENTS IN SECTION 14 Shall be <u>strictly</u> enforced. A copy of section 14 will be provided upon

DATE	DESCRIPTION	DATE	PROJECT #	178-0019900	SURVEYED	ZNS	07/2019
				170 0015500	SOMETED	2113	0772015
			SURVEY #	N/A	DESIGNED	JEA/SF	07/2019
			SEC./TWN./RGE	32/34S/18E	DRAWN	JEA	07/2019
			SCALE		CHECKED	SF	07/2019



YANRONG FU, P,E, State of Florida Professional Engineer, License No. 69268

This item has been electronically signed and sealed by YANRONOG FU, P.E. on 04/29/2020 using a SHA authentication code.

Printed copies of this document are not considered signed and sealed and the SHA authentication code must be verified on any electronic copies.

26TH AVENUE EAST SIDEWALK	
GENERAL NOTES AND LEGEND	sheet no. <i>02</i>

GENERAL

- SITE VISITS ARE MANDATORY FOR ALL BIDDERS. THESE SITE VISITS CAN BE ARRANGED THROUGH THE PROJECT MANAGER. AN NGUYEN P.E. (941) 708-7450 EXT. 7219
- ALL CONSTRUCTION ON THIS PROJECT SHALL BE IN ACCORDANCE WITH THE LATEST EDITION OF MANATEE COUNTY UTILITY AND TRANSPORTATION STANDARDS AND/OR FDOT "STANDARD SPECIFICATIONS FOR ROAD AND BRIDGE CONSTRUCTION" UNLESS OTHERWISE INDICATED ON THE PLANS.
- 3. VERTICAL CONTROL FOR THIS PROJECT WAS ESTABLISHED BY A MINIMUM OF TWO REFERENCE BENCHMARKS DESCRIBED ON THE "THE NORTH AMERICAN VERTICAL DATUM OF 1988", (NAVD '88).
- THE CONTRACTOR SHALL BE RESPONSIBLE FOR MEETING ALL CONDITIONS AND REQUIREMENTS OF ALL PERMITS AND ALL GOVERI FEDERAL, STATE, AND LOCAL AGENCIES. THE CONTRACTOR SHALL OBTAIN AND PAY FOR ALL REQUIRED PERMITS THAT ARE NOT PROVIDED IN THE BID DOCUMENTS, AT NO ADDITIONAL COST TO THE OWNER.
- 5. THE INFORMATION PROVIDED IN THESE PLANS IS SOLELY TO ASSIST THE CONTRACTOR IN ASSESSING THE NATURE AND EXTENT OF THE CONDITIONS WHICH MAY BE ENCOUNTERED DURING THE COURSE OF WORK. ALL CONTRACTORS ARE DIRECTED, PRIOR TO BIDDING, TO CONDUCT WHATEVER INVESTIGATION THEY MAY DEEM NECESSARY TO ARRIVE AT THEIR OWN CONCLUSIONS REGARDING THE ACTUAL CONDITIONS THAT WILL BE ENCOUNTERED, AND UPON WHICH THEIR BIDS WILL BE BASED.
- 6. THE CONTRACTOR SHALL REVIEW AND VERIFY ALL DIMENSIONS ON THE PLANS AND REVIEW ALL FIELD CONDITIONS THAT MAY AFFECT CONSTRUCTION. SHOULD DISCREPANCIES OCCUR, THE CONTRACTOR SHALL NOTIFY THE ENGINEER TO OBTAIN THE ENGINEER'S CLARIFICATION BEFORE COMMENCING WITH CONSTRUCTION.
- 7. AT LEAST 48 HOURS PRIOR TO ANY EXCAVATION, THE CONTRACTOR SHALL CONTACT SUNSHINE STATE ONE CALL OF FLORIDA AT 1-800-432-4770 OR THE NATIONAL 811 ONE CALL NUMBER WHEN APPLICABLE FOR UTILITY LOCATIONS. THE CONTRACTOR SHALL BE RESPONSIBLE FOR COORDINATING WITH ALL UTILITIES FOR THE POSSIBLE RELOCATION OR THE TEMPORARY MOVEMENT OF ANY EXISTING UTILITIES WITHIN THE RIGHTS-OF-WAY.
- 8. ALL STATIONS AND OFFSETS REFER TO BASELINE OF CONSTRUCTION, UNLESS OTHERWISE NOTED.
- 9. THE CONSTRUCTION LENGTHS IN THESE PLANS ARE APPROXIMATE. ACTUAL LIMITS MAY BE SET IN THE FIELD AS DIRECTED BY THE ENGINEER.
- 10. SEPARATE PAYMENT SHALL BE MADE ONLY FOR THE ITEMS OF WORK LISTED AND IDENTIFIED BY APPROPRIATE PAY ITEM ON THE BID FORM. THE COST OF ANY RELATED WORK NOT SPECIFICALLY IDENTIFIED, BUT WHICH IS REQUIRED FOR SATISFACTORY COMPLETION OF THE WORK, SHALL BE CONSIDERED TO BE INCLUDED IN THE CONTRACT PRICE FOR THE APPROPRIATE BID ITEM.
- 11. THE CONTRACTOR SHALL HAVE A FOREMAN, OR RESPONSIBLE PARTY, ON SITE AT ALL TIMES WHEN WORK IS BEING PERFORMED. ALL WORKERS ON THE JOB SITE WILL BE COURTEOUS TO THE PUBLIC AT ALL TIMES, AND SHALL REFER ANY QUESTIONS OR CONCERNS TO THE CONTRACTOR'S FOREMAN OR THE COUNTY INSPECTOR. THE FOREMAN SHALL SPEAK AND UNDERSTAND ENGLISH AND SHALL BE AVAILABLE AT ALL TIMES FOR TIMELY RESOLUTION OF PROJECT-RELATED ISSUES.
- 12. THE CONTRACTOR SHALL BE RESPONSIBLE FOR THE COMPLETE COORDINATION OF CONSTRUCTION SCHEDULING BETWEEN CONTRACTOR AND ALL UTILITY AGENCIES. NOTE
- NOTE: THIS INCLUDED MEETING WITH UTILITY AGENCIES PRIOR TO THE PRE-CONSTRUCTION CONFERENCE TO ADJUST THEIR SCHEDULES TO COINCIDE WITH THE CONTRACTORS CONSTRUCTION SCHEDULE. (REFERENCE CONTRACT DOCUMENTS)
- 13. ANY DAMAGE TO STATE, COUNTY, OR LOCAL ROADS CAUSED BY THE CONTRACTOR'S HAULING OR EXCAVATION EQUIPMENT SHALL BE REPAIRED BY THE CONTRACTOR TO THE SATISFACTORY OF THE COUNTY PROJECT MANAGER. PAYMENT SHALL NOT BE MADE FOR THIS WORK.
- 14. ALL CONSTRUCTION WITHIN FDOT RIGHT-OF-WAY IS TO BE IN ACCORDANCE WITH CURRENT FDOT STANDARD SPECIFICATIONS FOR ROADWAY CONSTRUCTION AND THE DESIGN STANDARDS.
- 15. ALL SIGNING, STRIPING AND RPM PLACEMENT WITHIN THE FDOT RIGHT-OF-WAY IS TO BE IN ACCORDANCE WITH FDOT STANDARD INDEX 17346.

SAFETY

- 16. THE CONTRACTOR SHALL BE RESPONSIBLE FOR COMPLIANCE WITH THE FLORIDA TRENCH SAFETY ACT, 90-96, LAWS OF FLORIDA EFFECTIVE OCTOBER 1, 1990 AND THE OCCUPATIONAL SAFETY AND HEALTH ADMINISTRATION EXCAVATION SAFETY STANDARDS, 29 CFR 1926.650, SUBPART P, AS AMENDED. THE CONTRACTOR SHALL INCLUDE IN THE TOTAL BID PRICE ALL COSTS FOR COMPLIANCE WITH THESE REGULATIONS.
- 17. THE CONTRACTOR SHALL USE SHEET PILING, SHEETING, BRACING, ETC., AS REQUIRED IN ALL EXCAVATION AREAS AND CONFORM TO ALL OSHA REQUIREMENTS.
- 18. THE CONTRACTOR SHALL USE ALL NECESSARY SAFETY PRECAUTIONS TO AVOID CONTACT WITH OVERHEAD AND UNDERGROUND UTILITIES, POWER LINES, ETC.
- 19. THESE DRAWINGS DO NOT INCLUDE NECESSARY COMPONENTS FOR CONSTRUCTION SAFETY. THIS EXCLUSION DOES NOT ALLEVIATE THE CONTRACTOR FOR PROVIDING A CONTINUOUS SAFE WORKSPACE.
- 20. SIDEWALK TO BE ADJUSTED TO MINIMIZE THE TAKING OF TREES.
- 21. COUNTY INSPECTOR AND HOA REPRESENTATIVE TO BE ON SITE DURING FENCE PLACEMENT IN AREAS INVOLVING TREES.

ENVIRONMENT

DATE

- 22. CONTRACTOR IS RESPONSIBLE FOR INSTALLATION ALL SEDIMENT AND EROSION CONTROL (SEC) DEVICES (E.G., BARRIERS, SEDIMEN' CUNTRACIONE IS RESPONSIBLE FOR INSTALLATION ALL SECONDUCATI AND ENOSITIV CONTROL (SEC) DEVISES (E.G., DARMERS, SEDIMENTI TRAPS/BASINS, VEGETATIVE BUFFERS, ETC.) AS SPECIFIED IN THE FINAL APPROVED PLANS FOR THE PROJECT. CONTRACTOR SHALL BE RESPONSIBLE FOR MAINTAINING ALL SEC DEVICES UTILIZED DURING THE PROJECT, AS WELL AS INSTALLATION & MAINTENANCE OF ANY ADDITIONAL MEASURES DEMED NECESSARY DURING PROJECT IMPLEMENTATION, TO PREVENT EROSION AND DFF-SITE SEDIMENTI MIGRATION. CONTRACTOR SHALL ALSO BE RESPONSIBLE FOR REMOVAL AND PROPER DISPOSAL OF ALL SEC DEVICES UPON CONCLUSION OF THE PROJECT, AND UPON ADEQUATE STABILIZATION FOI DISTURBED SOLS.
- 23. WHEN A BENTONITE SPILL OR FRACK-OUT OCCURS OR THERE IS A LOSS OF RETURN INDICATING EXCESSIVE SEEPAGE OR LOSS OF DRILLING FULUD, DRILLING MUST BE STOPPED UNTIL THE LOCATION OF THE SPILL IS IDENTIFIED. UNDER NO CIRCUMSTANCES WILL DRILLING CONTINUE WHEN A SPILL IS APPARENT.
- 24. ONCE LOCATED, THE BENTONITE SPILL MUST BE ISOLATED AND SEEPAGE INTO ANY NEARBY WATER BODIES WILL BE BLOCKED DEPENDING ON THE DEGREE OF THE SPILL, THE ISOLATED BENTONITE MUST BE REMOVED MANUALLY OR MECHANICALLY AND DISPOSED OF BY APPROPRIATE MEANS OR REUSED.
- 25. THE CONTRACTOR SHALL PROVIDE AND INSTALL ALL NECESSARY STORM WATER, EROSION, AND SEDIMENTATION CONTROL MEASURES IN ACCORDANCE WITH THE FDEP "FLORIDA STORM WATER, EROSION AND SEDIMENTATION CONTROL INSPECTOR'S MANUAL". IT IS THE RESPONSIBILITY OF THE CONTRACTOR TO CONTROL AND PREVENT EROSION AND TRANSPORT OF SEDIMENT TO SURFACE DRAINS AND TO DITCHES DURING CONSTRUCTION.
- 26. STOCKPILES SHALL BE PROTECTED AT ALL TIMES BY ON-SITE DRAINAGE CONTROLS WHICH PREVENT EROSION OF THE STOCKPILED MATERIAL. CONTROL OF DUST FROM SUCH STOCKPILES IS REQUIRED, DEPENDING UPON THEIR LOCATION AND THE EXPECTED LENGTH OF
- TIME THE STOCKPILES WILL BE PRESENT. IN O CASE SHALL ANY STOCKPILED MATERIAL REMAIN AFTER THIRTY (30) CALEDADAR DAYS. 27. STORM WATER INLETS IN THE VICINITY OF THE PROJECT SHALL ANY STOCKPILED MATERIAL REMAIN AFTER THIRTY (30) CALEDADAR DAYS. SOD, STORE, ETC., WHICH SHALL BE MAINTAINED AND MODIFIED AS REQUIRED BY SEDIMENT TRAPS SUCH AS SECURED HAY BALES, APPROVED BY THE ENGINEER BEFORE INSTALLATION. THIS WILL BE MAINTAINED TO PREVENT DEGRADATION OF THE WATERS OF THE COUNTY AND STATE.
- 28. SEDIMENT BASINS AND TRAPS, PERIMETER BERMS, SEDIMENT BARRIERS, VEGETATIVE BUFFERS, AND OTHER MEASURES INTENDED TO TRAP SEDIMENT AND/OR PREVENT THE TRANSPORT OF SEDIMENT ONTO ADJACENT PROPERTIES, OR INTO EXISTING BODIES OF WATER, MUST BE INSTALLED, CONSTRUCTED, OR IN THE CASE OF VEGETATIVE BUFFERS, PROTECTED FROM DISTURBANCE, AS A FIRST STEP IN THE LAND ALTERATION PROCESS. SUCH SYSTEMS SHALL BE FULLY OPERATIVE BEFORE ANY OTHER DISTURBANCE OF THE SITE BEGINS. EARTHEN STRUCTURES INCLUDING BUT NOT LIMITED TO BERMS, EARTH FILTERS, DAMS OR DIKES SHALL BE STABILIZED AND PROTECTED FROM DRIMMEE DAMACE OF EPOSION WITHIN ONE (1) WEEK OF INSTALLIDIN. DRAINAGE DAMAGE OR EROSION WITHIN ONE (1) WEEK OF INSTALLATION.
- 29. ALL SWALES, DITCHES, AND CHANNELS LEADING FROM THE SITE SHALL BE PROTECTED FROM SILTATION AND EROSION DURING CONSTRUCTION AND BE SODDED WITHIN THREE (3) DAYS OF EXCAVATION.
- 30. SOIL DISPLACED BY CONSTRUCTION WILL BE REMOVED. EROSION CONTROL SHALL BE IMPLEMENTED IN AREAS WHICH ARE CONSIDERED ENVIRONMENTALLY SENSITIVE. EROSION CONTROL SYSTEMS SHALL BE REQUIRED FOR ALL WORK WITHIN JURISDICTIONAL AREAS. THESE SYSTEMS MAY INCLUDE STAKED HAY BALES, SILT SCREENS, FILTER FABRIC, AND TURBIDITY SCREENS.

- 31. ALL EROSION AND POLLUTION CONTROL DEVICES SHALL BE CHECKED REGULARLY, ESPECIALLY AFTER EACH RAINFALL AND SHALL BE CLEANED OUT AND/OR REPAIRED AS REQUIRED.
- 32. THE CONTRACTOR SHALL NOT ENTER UPON OR IN ANY WAY ALTER WETLAND AREAS THAT MAY BE ON OR NEAR THE CONSTRUCTION SITE. ALL WORK IN THE VICINITY OF OPEN WATER AND/OR WETLANDS IS TO BE PERFORMED IN COMPLIANCE WITH THE ENVIRONMENTAL REGULATIONS AND/OR PERMITS FOR THE SITE. THE CONTRACTOR WILL BE RESPONSIBLE FOR ANY FINES RESULTING FROM HIS VIOLATION OF ANY REGULATIONS OR PERMIT CONDITIONS.
- 33. FOR MORE INFORMATION, SEE THE EROSION CONTROL DETAIL SHEET INCLUDED IN THE PLANS.
- 34. FOR FERN RELOCATION GUIDANCE CONTACT ALISSA POWERS, PARKS AND REC. DEPARTMENT (941) 742 5980 EXT. 1892
- 35. PILING WILL BE CONCRETE OR PRESSURE TREATED WOOD WRAPPED WITH HIGH DENSITY POLYETHYLENE TO MINIMIZE LEACHING OF CHEMICALS INTO THE SOIL AND SURFACE WATER.
- 36. THE STRUCTURE AND FOUNDATION OF THE BOARDWALK AND PEDESTRIAN BRIDGE ARE DESIGNED AS NOT TO IMPEDE, INTERUPT, OR IMPOUND SURFACE WATER FLOWS AND WILDLIFE MOVEMENTS.

RIGHT-OF-WAY

- 37. ALL CONSTRUCTION ACTIVITIES SHALL BE LIMITED TO WITHIN THE MANATEE COUNTY/FDOT RIGHT-OF-WAY AND/OR EASEMENTS SHOWN ON THE DRAWINGS.
 38. THE CONTRACTOR SHALL EMPLOY A LAND SURVEYOR REGISTERED IN THE STATE OF FLORIDA TO REFERENCE AND RESTORE PROPERTY CORNER MONUMENTS, PINS, AND LANDMARKS THAT MAY BE DISTURBED BY CONSTRUCTION AT NO ADDITIONAL COST TO THE OWNER.
- 39. THE CONTRACTOR, PRIOR TO CONSTRUCTION AND RESTRICTING ANY TRAFFIC, MUST OBTAIN A RIGHTS-OF-WAY USE PERMIT AND A TRAFFIC CONTROL PLAN. THE CONTRACTOR SHALL OBTAIN ALL REQUIRED PERMITS FROM OTHER GOVERNMENTAL AGENCIES HAVING RELEVANT JURISDICTION. ALL MAINTENANCE AND PROTECTION OF TRAFFIC SHALL BE IN ACCORDANCE WITH THE APPLICABLE REQUIREMENTS OF THE CURRENT FLORIDA DEPARTMENT OF TRANSPORTATION "MANUAL ON UNIFORM TRAFFIC CONTROL DEVICES" (MUTCD). A TRAFFIC CONTROL PLAN SHALL BE SUPPLIED BY THE CONTRACTOR AT THE PRE-CONSTRUCTION MEETING.
- 40. THE CONTRACTOR SHALL BE RESPONSIBLE FOR REPLACING ALL DAMAGED STORM WATER STRUCTURES, PIPING, ENTRANCE PIPE AND HEADWALLS, THAT ARE TO REMAIN, WHETHER SHOWN ON THE PLANS OR NOT.
- 41. IT IS THE RESPONSIBILITY OF THE CONTRACTOR TO ESTABLISH IN THE FIELD THE RIGHT-OF-WAY LINES, BASE LINES, BENCH MARKS (ELEV.), CENTER LINES, AND STATIONING AS REQUIRED TO CONSTRUCT THIS PROJECT.
- 42. THE CONTRACTOR SHALL COORDINATE THE CUTTING OF DRIVEWAYS WITH THE PROPERTY OWNER PRIOR TO CUT. ALL DRIVEWAYS WILL BE IN PASSABLE CONDITION AT THE END OF THE WORK DAY AND FULLY RESTORED PER PLAN. THE CONTRACTOR SHALL COORDINATE WITH THE AFFECTED UTLIN'S COMPANY FOR THE ADJUSTMENT OF ANY EXISTING UTLITIES AND STRUCTURES IN ORDER TO MATCH THE PROPOSED ELEVATIONS AND ALIGNMENTS.
- 43. A RIGHT OF ENTRY AGREEMENT SHALL BE OBTAINED BY THE PROJECT MANAGER FROM THE PROPERTY OWNER BEFORE ANY DRIVEWAY CONSTRUCTION WORK IS DONE OUTSIDE OF THE RIGHT-OF-WAY OR EASEMENT.

UTILITIES

- 44. LOCATIONS, ELEVATIONS AND DIMENSIONS OF EXISTING UTILITIES, STRUCTURES AND OTHER FEATURES ARE SHOWN TO THE BEST INFORMATION AVAILABLE AT THE TIME OF PREPARATION OF THESE PLANS BUT DO NOT PURPORT TO BE ABSOLUTELY CORRECT. THERE MAY BE OTHER IMPROVEMENTS, UTILITIES, ETC. WHICH ARE WITHIN THE PROJECT AREA AND WHICH HAVE NOT BEEN LOCATED OR IDENTIFIED, MAY NOT BE IN THE EXACT LOCATION SHOWN OR RELOCATED SINCE THE PREPARATION OF THESE PLANS. THE CONTRACTOR SHALL VERIFY, PRIOR TO CONSTRUCTION, THE LOCATIONS, ELEVATIONS AND DWHICH HAVE NOT BEEN LOCATED ARD OTHER FEATURES (WHETHER OR NOT SHOWN ON THE PLANS) THAT MAY AFFECT HIS WORK. ALL EXISTING UTILITIES TO BE EXTENDED, CROSSED OR CONNECTION POINTS SHALL BE EXPOSED PRIOR TO CONSTRUCTION TO VERIFY LOCATION AND ELEVATION. ANY DISCREPANCIES OR CONFLICTS FOUND SHALL BE BROUGHT TO THE GRIVER'S ATTENTION FOR RESOLUTION. UTILITIES DESIGNATED VV, VH, AND VH ARE BASED ON LIMITED INVESTIGATION TECHNIQUES AND SHOULD BE CONSIDERED APPROXIMATE ONLY. THE VERIFIED LOCATIONS (E FUATIONS APPLY ONLY AT THE POINTS SHOWN) LOCATIONS/ELEVATIONS APPLY ONLY AT THE POINTS SHOWN.
- 45. THE CONTRACTOR SHALL PROTECT ALL EXISTING STRUCTURES, WATER AND SEWER LINES, STORM DRAINS, UTILITIES, DRIVEWAYS, SIDEWALKS, SIGNS, MAIL BOXES, FENCES, TREES, LANDSCAPING, AND ANY OTHER IMPROVEMENT OR FACILITY IN THE CONSTRUCTION AREA. THE CONTRACTOR SHALL REPAR AND/OR REPLACE ANY DAMAGED ITEM DUE TO HIS CONSTRUCTION ACTIVITIES TO EQUAL OR BETTER THAN PRE-CONSTRUCTION CONDITIONS AT NO ADDITIONAL COST TO THE OWNER.
- 46. THE CONTRACTOR SHALL USE APPROPRIATE TECHNIQUES, AS APPROVED, RECOMMENDED OR OFFERED BY FLORIDA POWER AND LIGHT TO PREVENT UNDERMINING OF POWER POLES DURING CONSTRUCTION. IF HOLDING OF POWER POLES IS RECOMMENDED OR REQUIRED BY THE UTILITY, THE CONTRACTOR SHALL CORDINATE THIS ACTIVITY WITH THE UTILITY AND BEAR ALL RELATED COSTS. EXCEPT WHERE THE PLANS AND SPECIFICATIONS PROVIDE THAT SUCH WORK SHALL BE PERFORMED UNDER THE CONTRACT FOR THIS PROJECT. ALL UTILITES INTERFERING WITH CONSTRUCTIONS SHALL BE REMOVED, RELOCATED OR ADJUSTED BY THEIR OWNERS, AT THEIR EXPENSE. THE ARRANGE HIS SCHEDULE TO ALLOW UTLINY OWNERS TIME FOR THE NECESSARY RELOCATION AND ADJUSTMENT OF UTLITIES AND RELATED STRUCTURES
- 47. A FLORIDA POWER AND LIGHT SPECIAL PROVISION IS THAT THE TYPE OF EQUIPMENT USED IN THE INSTALLATION OF MAST ARMS/FOUNDATIONS, OVERHEAD/CANTILEVER SIGNS/ROUNDATIONS, AND THE MOVEMENT/INSTALLATION OF STRAIN POLES SHALL MEET THE FOLLOWING REQUIREMENTS: 1) OVERHEAD LINES SHALL STAY IN PLACE BOTH VERTICALLY AND HORIZONTALLY 2) CONTRACTOR SHALL MEET ALL APPLICABLE OSHAR REQUIREMENTS (SEPARATION SHALL FOLLOW FPL GUIDELINES). ANY COST ASSOCIATED WITH THIS TYPE OF EQUIPMENT REQUIRED FOR THIS INSTALLATION IS INCLUDED IN THE RELATED PAY ITEMS. PLEASE REFER TO THE SPECIAL CONDITIONS IN THE UTILITY WORK SCHEDULE AND UTILITY COORDINATION.
- 48. CONTRACTOR SHALL BE RESPONSIBLE FOR COORDINATING WITH ALL UTILITY COMPANIES FOR THE RELOCATION AND ADJUSTMENT OF ALL UTILITIES, INCLUDING, ANY EXISTING POWER POLES AND/OR UTILITY CONDUITS WITHIN RIGHT-OF-WAY
- 49. PRIOR TO CONSTRUCTION, THE CONTRACTOR SHALL BE RESPONSIBLE TO COORDINATE WITH THE APPROPRIATE PARTIES TO DETERMINE THE COUNTY'S FIBER COMMUNICATION NETWORK, KNOWN AS ATMS (COUNTY ISD, SCHOOL BOARD, AND TRAFFIC MANAGEMENT CENTER) IN THE AREA TO ACCOMMODATE ANY POTENTIAL CONFLICTS. AS-BUILT INFORMATION FOR EXISTING COMMUNICATION CONDUIT AND FIBER IS AVAILABLE FROM OLGA ROSIER, WITH UTILITY RECORDS (941-792-8811 EXT. 5059). CONSTRUCTION PLAN INFORMATION FOR PROJECTS UNDER CONSTRUCTION WITH THE COUNTY'S TRAFFIC MANAGEMENT CENTER ARE AVAILABLE AT WWW.MANATEEATMS.COM AND WWW.MANATEEATMS2.COM.

DRAINAGE AND GRADING

- 50. ALL CONSTRUCTION IS TO BE STAKED IN THE FIELD BY OR UNDER THE SUPERVISION OF A FLORIDA REGISTERED LAND SURVEYOR.
- 51. THE CONTRACTOR IS TO PROVIDE THE ENGINEER OF RECORD WITH REPRODUCIBLE RECORD DRAWINGS SHOWING ALL IMPROVEMEN LOCATIONS AND ELEVATIONS IN ACCORDANCE WITH LATEST MANATEE COUNTY TRANSPORTATION DEPARTMENT STANDARDS AND SOUTHWEST LOCATIONS AND ELEVATIONS IN ACCORDANCE WITH LATEST MANATEE COUNTY TRANSPORTATION DEPARTMENT STANDARDS AND SOUTHWEST FLORIDA WATER MANAGEMENT DISTRICT (SWFWMD) STANDARDS. THE CONTRACTOR SHALL ALSO PROVIDE FIVE SETS OF PRINTS, SIGNED AND SEALED BY A PROFESSIONAL LAND SURVEYOR, OF THE RECORD DRAWINGS TO THE ENGINEER OF RECORD DRAWINGS SHALL SPECIFICALLY INCLUDE STORWATER FACILITY LOCATIONS, INCLUDING TOP OF DANK, UNDERDRAIN AND CONTROL STRUCTURES, SHALL BE PERFORMED BY A REGISTERED LAND SURVEYOR AND REVIEWED BY THE ENGINEER OF RECORD PRIOR TO ACCEPTANCE AND PAYMENT. BENCH MARKS WITH THE LEVATION CLARLY AND PERMANENTLY MARKED ARE TO BE FLACED ON THE TOP OF ALL PROPOSED OUTFALL CONTROL STRUCTURES. RECORD DRAWINGS OF ALL MITIGATION AREAS INCLUDING ELEVATIONS, ZONES AND LIMITS SHALL BE PERFORMED BY A REGISTERED LAND SURVEYOR AND REVIEWED BY THE ENGINEER OF RECORD PRIOR TO ACCEPTANCE AND PAYMENT. BENCH MARKS AREGISTERED LAND SURVEYOR AND REVIEWED BY THE ENGINEER OF RECORD PRIOR TO ACCEPTANCE AND PAYMENT. THE REGISTERED LAND SURVEYOR AND REVIEWED BY THE ENGINEER OF RECORD PRIOR TO ACCEPTANCE AND PAYMENT. THE RECORD DRAWINGS SHALL SPECIFICALLY INCLUDE THE SURFACE AREA OF STORMWATER FACILITY AREAS AT NORMAL WATER), TOP OF BANK AND ELEVATION (NWL20), AT HIGH WATER ELEVATION (HWL ALL MITIGATION AND/OR LITTORAL SHELF AREAS.
- ELEVATION (WWL28), AT HIGH WATER ELEVATION (HWL ALL MITIGATION AND/ORL STIELF AREAS. 52. TO PREVENT SEDIMENTARY RUNOFF DURING CONSTRUCTION, STAKED HAY BALES, STAKED SILT SCREENS OR INLET DEBRIS CONTROL SCREENS ARE TO BE PLACED AT STORM INLETS, OUTFALL LOCATIONS AND ADJACENT PROPERTY UNES AS REQUIRED PRIOR TO ANY CONSTRUCTION ACTIVITES, SEDIMENT AND EROSION CONTROL DEVICES SHALL BE INSTALLED AND THEN VERIFIED/INSPECTED BY MANATEE COUNTY INFRASTRUCTURE INSPECTIONS RESOURCES DIVISION (708–7450) PRIOR TO COMMENCEMENT OF . CONSTRUCTION THE CONTRACTOR IS RESPONSIBLE FOR MAINTAINING THE SEDIMENTATION BARRIERS IN A WORKING MANNER FOR THE DURATION OF CONSTRUCTION AND SHOULD BE CHECKED DAILY. SILTATION ACCUMULATIONS CREATER THAN THE LESSER OF 12 INCHES OR ONE-HALF OF THE DEPTH OF THE SEDIMENTATION BARRIER SHALL BE IMMEDIATELY REMOVED AND REPLACED IN UPLAND AREAS. IN ADDITION TO SPECIFIED EROSION CONTROL LOCATIONS, THE CONTRACTOR IS RESPONSIBLE FOR INSTALLING APPROPRIATE EROSION CONTROL MIMEDIATELY. AN INSPECTION LOG SHALL BE MAINTAINED AND AVAILABLE ONSITE AT ALL TIMES. STORMWATER TREATMENT FACILITIES INCLUDING OUTFALL PER DETAIL ARE TO BE CONSTRUCTED EARLY IN SITE DEVELOPMENT, WITH NO OFF- SITE UNTREATE BOLLONG CONTROL MINEDIATELY. AN INSPECTION. LOG SHALL BE MAINTAINED AND AVAILABLE ONSITE AT ALL TIMES. STORMWATER TREATMENT FACILITIES INCLUDING OUTFALL PER DETAIL ARE TO BE CONSTRUCTED EARLY IN SITE DEVELOPMENT, WITH NO OFF- SITE UNTREATED AND AVAILABLE ONSI FOR REMOVING TEMPORARY EROSION CONTROL DRUCTION GUTFALL PER DETAIL ARE TO ABE CONSTRUCTED FARLY IN SITE DEVELOPMENT, WITH NO OFF- SITE UNTREATED RUN-OFF OCCURRING DURING CONSTRUCTION. THE CONTRACTOR IS REPONSIBLE FOR REMOVING TEMPORARY EROSION CONTROL DEVICES FOLLOWING COMPLETION OF ALL CONSTRUCTION AND FINAL STABILIZATION.

- CONSTRUCTION MATERIAL SPECIFICATIONS.
- 60. ALL FILL AREAS ARE TO BE CONSTRUCTED IN 12" MAXIMUM LIFTS.

- - AND TO ENSURE THAT DIRECT DISCHARGE DOES NOT OCCUR.

 - A. SOIL-BENTONITE SLURRY MIX DESIGN AND TRIAL MIX REPORTS, INCLUDING MIX PROPORTIONS, DENSITY, MOISTURE CONTENT, GRADATIONS, AND HYDRAULIC CONDUCTIVITY SHALL BE PERFORMED.

D. CERTIFICATION OF BENTONITE QUALITY, SHOWING COMPLIANCE WITH API STANDARD 13A. E. CERTIFICATION OF QUALITY OF ANY ADMIXTURE.

Manatee County

PIPE LENGTHS SHOWN ON PLAN VIEW ARE TO THE END OF THE MITERED END SECTION. REFER TO MITERED END SECTION DETAIL LENGTH OF PIPE TO BE INCLUDED IN PRICE FOR MITERED END SECTION.

54. TOPOGRAPHIC AND PROPERTY SURVEYS GIVING LOT SIZE, GROUND ELEVATIONS, OBSTRUCTIONS ON SITE, LOCATIONS AND DEPTHS OF SEWERS, CONDUITS, PIPES, EXISTING STRUCTURES, CURBS, PAVEMENTS, TRACTS, AND SOIL BORING DATA GIVING THE NATURE OF GROUND AND SUBSURFACE CONDITIONS HAVE BEEN OBTAINED FROM RELIABLE SOURCES. THE ACCURACY OF THIS DATA IS NOT GUARANTEED, AND IS FURNISHED SOLELY AS AN ACCOMMODATION TO THE CONTRACTOR. USE OF THIS DATA SHALL BE MADE AT THE CONTRACTOR'S DISCRETION. NO ADDITIONAL COMPENSATION WILL BE GRAVIED DUE TO THE CONTRACTOR'S LACK OF KNOWLEDGE OF SITE CONDITIONS. PRIOR TO BID SUBMISSION, THE CONTRACTOR SHALL CONDUCT ANY ADDITIONAL SURVEYS AND SOILS TESTS HE MAY DEEM NECESSARY TO VERIFY THE ACCURACY OF THE INFORMATION PROVIDED.

55. THE CONTRACTOR SHALL VERIFY TOPOGRAPHY AND SATISFY HIMSELF AS TO THE EXTENT OF FILL NECESSARY TO ACHIEVE FINISHED GRADE PRIOR TO AWARD OF CONTRACT. THERE SHALL BE NO CLAIM FOR EXTRAS NOTWITHSTANDING SITE PLAN REVISIONS PROMULGATED SUBSEQUENT TO AWARD OF CONTRACT.

56. ROADSIDE UNDERDRAIN SHOWN ON PLAN IS MINIMUM AND EXTENSION SHALL BE REQUIRED AS DETERMINED NECESSARY BY THE ENGINEER OF RECORD AND/OR MCPWD INSPECTION DEPARTMENT DURING THE COURSE OF CONSTRUCTION.

57. SUITABLE FILL MATERIAL FROM EXCAVATION SHALL BE UTILIZED FOR PROJECT FILL PER GRADING SPECIFICATIONS. UNSUITABLE MATERIAL SHALL BE PLACED IN OPEN AREAS ONLY AS DIRECTED BY THE PROJECT ENGINEER AND SOLLS ENGINEER IN ACCORDANCE WITH FDOT INDEX 505.

58. THE CONTRACTOR SHALL SUBMIT SHOP DRAWINGS FOR ALL STRUCTURES PRIOR TO INSTALLATIONS.

59. REFER TO CONSTRUCTION TECHNICAL SPECIFICATIONS FOR COMPACTION REQUIREMENTS, GRASSING/SODDING REQUIREMENTS, AND PAVING

61. THE CONTRACTOR SHALL REVIEW SOILS TESTS AS PERFORMED BY THE SOIL CONSULTANT AND IS ENCOURAGED TO CONDUCT ON-SITE TESTING TO SATISFY HIMSELF AS TO ACTUAL LIMITS OF REMOVAL AND REPLACEMENT OF UNSUITABLE MATERIALS PRIOR TO BIDDING.

62. ON SLOPES GREATER THAN 3:1 PEGGING OR PINNING OF SOD MAY BE REQUIRED.

63. STATION LOCATIONS AND OFFSETS FOR STORM DRAIN INLETS AND MANHOLES REFERENCE THE CENTER OF THE SPECIFIED STRUCTURE BOTTOM. STATION LOCATION IS CENTER OF STRUCTURE BOTTOM FOR JUNCTION BOXES, CENTER OF RISER FOR CURB INLETS. FOR PIPES WITH MITERED END SECTIONS, THE PROPOSED LENGTHS SHOWN ON THE PLANS INCLUDE THE LENGTH OF THE MITERED END SECTION. PAYMENT FOR PIPE SHALL NOT INCLUDE THE LENGTH OF THE MITERED END SECTION. AS SPECIFIED BY DIMENSION "F" AS SHOWN IN FDOT INDEX 272 AND 273. PAYMENT SHALL BE FROM INSIDE STRUCTURE WALL TO INSIDE STRUCTURE WALL. ANY EXTRA DIPEN FUNCTION OF THE UNIT OF CONVENCENCE. PIPE LENGTH LISTED SHALL BE CONSIDERED CONTINGENT.

64. ALL CURB INLET AND JUNCTION BOX STORMWATER STRUCTURES SHALL HAVE HEAVY DUTY RING AND COVER MANHOLE ACCESS. ALL DRAINAGE BOX DETAIL SHALL FOLLOW MANATEE COUNTY CURRENT STANDARD 202 UNLESS IT IS DESIGNATED IN THE PLAN. ALL DRAINAGE BOXES SHALL HAVE A WALL THICKNESS OF 6" MINIMUM.

65. DURING DEWATERING OPERATIONS, THE CONTRACTOR SHALL NOT DISCHARGE DIRECTLY TO RECEIVING WATERS, EXISTING CONVEYANCES TO RECEIVING WATERS, OR WEILAND SYSTEMS, TEMPORARY SEDIMENT BASINS, TRANS, OR XILTATION REDUCTION DEVICES SHALL BE UTILIZED TO COLLECT THE DISCHARGE FROM DEWATERING ACTIVITIES TO ELIMINATE THE POTENTIAL FOR OFFSTE SEDIMENT TRANSPORT

66. <u>SLURRY WALL</u> – CONSTRUCTION OF THE SLURRY WALL SHOULD BE UNDERTAKEN IN ACCORDANCE WITH THE SPECIAL PROVISIONS OF THE CONTRACTOR BY A GEOTECHNICAL SPECIALTY CONTRACTOR EXPERIENCED IN CONSTRUCTION OF CLAY SLURRY WALLS. CONTRACTOR SHOULD REVIEW GEOTECHNICAL REPORT, PLANS, AND RETAIN EXPERIENCED PERSONNEL TO CARRY OUT THE OPERATIONS, SAFETY, TESTING AND QUALITY CONTROL AS SPECIFIED. PRIOR TO CONSTRUCTION, CONTRACTOR SHALL SUBMIT TECHNICAL SPECIFICATIONS, FOR ENGINEER'S APPROVED THAT COVER MATERIALS, EQUIPMENT, EXCAVATION OF THE WORK (I.E. SLURRY TRENCHING, KEY, CLEANING TRENCH BOTTOM, BACKFILL MIXING & BACKFILL PLACEMENT), CLEAN-UP, SPILL CONTINGENCY PLAN, QUALITY CONTROL, AND TESTING. IN ADDITION, THE FOLLOWING SHALL BE SUPPLIED PRIOR TO START OF CONSTRUCTION:

B. SPECIFICATIONS OF THE BATCH PLANT AND LAYOUTS SHOWING LOCATIONS OF EQUIPMENT, PONDS, TANKS, PUMPS, VALVES, HOSES AND SUPPLY LINES.

C. SOURCE OF ALL IMPORTED MATERIAL, INCLUDING BENTONITE. SHIPMENT OF MATERIALS TO THE SITE SHALL BE ACCOMPANIED BY THE SHIPPER'S WRITTEN VERIFICATION OF THE QUALITY OR SPECIFICATION OF THE MATERIAL, A COPY OF WHICH SHALL BE RETAINED BY THE CONTRACTOR.

> YANRONG FU. P.F. State of Florida Professional Engineer, License No. 69268

This item has been electronically signed and sealed by YANRONOG FU, P.E. on 04/29/2020 using a SHA authentication code.

Printed copies of this document are not considered signed and sealed and the SHA authentication code must be verified on any electronic copies.

26TH AVE.	NUE EA	AST SI	IDE WA.	LK
GENERAL	NOTES	AND	LEGE	ND

SHEET NO 03

- 1. CONTRACTOR SHALL BE RESPONSIBLE FOR MAINTENANCE OF ENHANCED/ CREATED WETLANDS UNTIL PROJECT DRAINAGE AND GRADING IS COMPLETED AND ACCEPTED BY THE OWNER.
- MAINTENANCE SHALL BE IN ACCORDANCE WITH PERMIT CONDITIONS. WETLAND BOUNDARY AND BUFFER AREAS SHALL BE CLEARLY DELINEATED ON SITE PRIOR TO INITIAL CLEARING AND GRUBBING ACTIVITES. THE DELINEATION SHALL ENDURE THROUGHOUT THE CONSTRUCTON PERIOD, AND BE READILY DISCERNIBLE TO CONSTRUCTION PERSONNEL. THE WETLAND (JURISDICTIONAL) AND BUFFER AREAS ARE TO BE IDENTIFIED IN THE FIELD WITH STAKES AND FLAGED STRING UNES (STRING LINE 5' ABOVE GRADE WITH FLAGGING AT 10' INTERVALS) PRIOR TO COMMENCEMENT OF CLEARING AND GRUBBING. THE STRING UNE SHALL BE MAINTAINED THROUGHOUT CONSTRUCTION. THE CONTRACTOR SHALL STAY OUT OF THE EXISTING WETLAND AND BUFFER AREAS, EXCEPT WHERE PLANS CALL OUT SPECIFIC WORK TO BE PERFORMED.


RESTORATION

- ALL RESTORATION WORK PERFORMED THROUGHOUT THE PROJECT SHALL CONFORM TO EXISTING LINES AND GRADES UNLESS SHOWN OTHERWISE.
- 4. ALL DISTURBED GRASSED AREAS SHALL BE SODDED. THE TYPE OF SOD USED TO REPLACE OWNER MAINTAINED AREAS IN RIGHT-OF-WAY SHALL BE COORDINATED WITH THE PROPERTY OWNER. ALL EXISTING SHRUBS, TREES, PLANTINGS AND OTHER VECETATION, OUTSIDE OF RRIGHT-OF-WAY DISTURBED DURING CONSTRUCTION SHALL BE REPLACED WITH EQUIVALENT MATERIAL BY THE CONTRACTOR AT NO ADDITIONAL COST TO THE OUTSIDE OF REPLACED WITH EQUIVALENT MATERIAL BY THE CONTRACTOR AT NO ADDITIONAL COST TO THE
- CONCRETE DRIVEWAYS OR SIDEWALKS THAT ARE CUT SHALL BE RESTORED TO MATCH EXISTING ACCORDING TO THE CURRENT EDITIONS OF THE F.D.C.T. SPECIFICATIONS FOR ROAD AND BRIDGE DESIGN, SECTION 522, AND SECTION 310 OF THE F.D.C.T. DESIGN STANDARDS LATEST REVISION.
- 8. WHENEVER A PERMANENT ROADWAY SURFACE IS NOT PLACED IMMEDIATELY AFTER BACKFILLING AND COMPACTION OF THE NEWLY INSTALLED PIPE LINE IN AREAS WHERE TRAFFIC MUST PASS, THE CONTRACTOR SHALL INSTALL A TEMPORARY SURFACE CONSISTING OF NURE INCHES OF COMPACTED LIME ROCK BASE AND A COAT OF ASPHALT EMULSION. PERMANENT ROADWAY REPAR SHALL BE PERFORMED A MAXIMUM OF TWENTY-ONE CALENDAR DAYS AFTER THE INITIAL OPEN CUTTING.
- RESTORATION OF CURBS, DRIVEWAYS, SIDEWALKS, AND PLACEMENT OF SOD SHALL BE COMPLETED WITHIN FORTY-FIVE CALENDAR DAYS OF INITIAL DISTURBANCE, OR TWENTY-ONE CALENDAR DAYS OF SUBSTANTIAL COMPLETION, WHICHEVER OCCURPS FIRST.

CONSTRUCTION

- 8. THE EXHAUST SYSTEM OF ALL GASOLINE AND DIESEL ENGINES SHALL BE EQUIPPED WITH MUFFLERS THAT MEET THE EQUIPMENT MANUFACTURER'S REQUIREMENTS FOR NOISE SUPPRESSION. THE CONTRACTOR SHALL INSTALL NOISE_ABAITEMENT BAFFLES_POSITIONED TO_BREAK LINE-OF-SITE FROM THE NOISE SOURCE TO AFFECTED RESIDENCES, AS APPROVED BY THE ENGINEER
- 9. NO MATERIAL SHALL BE STOCKPILED IN ROADWAYS. ALL DIRT AND DEBRIS SHALL BE REMOVED FROM THE JOB SITE DAILY. ROADS SHALL BE SWEPT DAILY AS PART OF DAILY CLEAN UP.
- 10. THE CONTRACTOR IS TO CONTROL ALL FUGITIVE DUST ORIGINATING ON THIS PROJECT BY WATERING OR OTHER METHODS AS REQUIRED.
- 11. INGRESS AND EGRESS TO ALL THE PROPERTIES IN THE CONSTRUCTION AREA SHALL BE MAINTAINED AT ALL TIMES.
- 12. PRIOR APPROVAL WILL BE REQUIRED FOR REMOVAL OF ANY TREE WITHIN THE CONSTRUCTION AREA, UNLESS OTHERWISE NOTED ON THE PLANS.
- 13. THE CONTRACTOR SHALL PROVIDE ALL DEWATERING EQUIPMENT NECESSARY TO KEEP ALL EXCAVATIONS DRY. DEWATERING IS REQUIRED TO 18" BELOW TRENCH BOTTOM. THE CONTRACTOR SHALL SUBMIT DEWATERING PLAN TO DISTICT FOR APPROVAL PRIOR TO CONSTRUCTION.
- 14. ALL PIPING AND FITTINGS USED ON THIS PROJECT SHALL BE AS NOTED ON THE PLANS AND IN THE CONTRACT DOCUMENT AND SHALL BE INSTALLED TO THE LINES AND GRADES SHOWN ON THE PLANS AND PROFILES.
- 15. ALL PIPE LENGTHS ARE PLUS OR MINUS AND MAY BE ADJUSTED IN THE FIELD AS REQUIRED. PIPE MEASUREMENTS AND STATION OFFSETS ARE TO CENTER OF STRUCTURES OR FITTINGS. REFER TO DETAIL SHEET FOR ALL REFERENCE POINTS.
- 16. ALL ROCKS OR STONES LARGER THAN SIX INCH DIAMETER SHALL BE REMOVED FROM THE BACKFILL MATERIAL. BACKFILL MATERIAL PLACED WITHIN ONE FOOT OF PIPING AND APPURTENANCES SHALL NOT CONTAIN ANY STONES LARGER THAN TWO INCH DIAMETER.
- 17. ALL PENETRATION OF EXISTING STRUCTURES SHALL BE BY THE MECHANICAL ROTARY CORE BORING METHOD.
- 18. ALL CONCRETE AND REBAR PENETRATED OR DISTURBED SHALL BE COATED WITH TWO COATS OF EPOXY.
- 19. CONTRACTOR IS RESPONSIBLE FOR ALL UNSUITABLE MATERIAL REMOVAL WITHIN PROJECT LIMITS. EXCAVATION EMBANKMENT, INCLUDING UNITIZATION, AND UNSUITABLE MATERIAL REMOVAL SHALL BE IN ACCORDANCE WITH FOOT DESIGN STANDARDS, LATEST VERSION.
- 20. WHERE EXCAVATION IS REQUIRED FOR CONSTRUCTION OF SIDEWALK, ALL STUMPS, ROOTS, ETC. SHALL BE REMOVED COMPLETELY FROM THE SIDEWALK AREA. ALL STUMPS WITHIN THE PROJUCT LIMITS SHALL BE REMOVED COMPLETELY AND REPLACED WITH COMPACTED BACKFILL BEFORE THE AREA IS FILLED. TREE ROOTS IN AREA OF PROPOSED SIDEWALK, RAMP, OR DRIVEWAY REPLACEMENT SHALL BE GROUND OUT TO A DEPTH OF 5" BELOW BOTTOM OF NEW SIDEWALK OR DRIVEWAY. ALL PRUNED ROOT DEBRIS SHALL BE REMOVED FROM THE SUB-BASE MATERIAL PRIOR TO POURING CONCRETE, ASPHALT, OR APPLICATION OF OTHER SPECIFIED MATERIALS. THIS WORK SHALL BE INCLUDED IN AND PAID FOR UNDER THE PAY ITEM FOR CLEARING AND GRUBBING
- 21. ALL STUMPS, ROOTS, AND OTHER DEBRIS PROJECTING THROUGH OR APPEARING ON THE SURFACE OF THE GROUND SHALL BE REMOVED TO A DEPTH OF 1-FOOT BELOW THE COMPLETED SURFACE. THIS WORK SHALL BE INCLUDED IN AND PAID FOR UNDER THE PAY ITEM FOR CLEARING AND GRUBBING.
- 2. ALL MATERIALS NOT CLAIMED BY THE COUNTY SHALL BECOME PROPERTY OF THE CONTRACTOR, AND SHALL BE DISPOSED OF BY THE CONTRACTOR IN AREAS PROVIDED BY THE CONTRACTOR. THIS WORK SHALL BE INCLUDED IN AND PAID UNDER THE PAY ITEM CLEARING AND GRUBBING.
- 23. THE CONTRACTOR SHALL PROVIDE ALL SHEETING, SHORING, AND BRACING REQUIRED TO PROTECT ADJACENT STRUCTURES OR TO MINIMIZE TRENCH WIDTH. WHERE A SEPARATE PAY ITEM IS NOT PROVIDED, THE COST OF ALL SHEETING, SHORING, AND BRACING REQUIRED SHALL BE INCLUDED IN THE CONTRACT PRICE FOR THE ITEM OF WORK FOR WHICH SHEETING, SHORING, AND BRACING IS REQUIRED.
- 24. THE CONTRACTOR SHALL DISTURB NO MORE GROUND THAN WHAT IS NECESSARY FOR CONSTRUCTION. NO OPEN EXCAVATED TRENCH, OR OTHER UNSAFE CONDITION WILL BE LEFT OVERNIGHT. ALL WORK SITES WILL BE COMPLETELY RESTORED WITHIN SEVEN (7) CALENDAR DAYS OF THE CONCRETE POUR FOR SIDEWALK.THE INTENT OF THIS PROVISION IS TO "SAFE-UP" THE PROJECT SITE AS WORK PROCRESSES, AND SHALL INCLUDE REMOVING FORMS, FILLING HOLES, GRADING, AND REMOVAL OF DEBRIS.
- 25. ALL EXISTING SIGNS WITHIN THE PROJECT LIMITS SHALL REMAIN UNLESS OTHERWISE NOTED IN THE PLANS, OR AS DIRECTED BY THE ENGINEER.
- 26. ANY EXISTING SIGN TO REMAIN THAT IS DISTURBED OR RELOCATED DURING CONSTRUCTION SHALL BE RESET TO CURRENT STANDARDS FOR HEIGHT, OFFSET, AND METHOD OF INSTALLATION AT NO ADDITIONAL COST TO THE COUNTY
- 27. ALL EXISTING SWALES NOT DESIGNATED FOR RECONSTRUCTION SHALL BE REGRADED TO PROMOTE POSITIVE DRAINAGE AND MATCH PROPOSED CENTERLINE SWALE ELEVATION AND ALIGNMENT.
- 28. ALL STORM DRAINS AND STRUCTURES TO REMAIN SHALL BE CLEANED OF DEBRIS, DIRT, VEGETATION AND OTHER MATERIAL. STORM SEWER INLETS SHALL BE MODIFIED (RAISED/LOWERED) TO MATCH PROPOSED FINISHED GRADE.

- 29. ALL EXISTING FENCES DISTURBED DURING CONSTRUCTION SHALL BE REPAIRED OR REPLACED AND REINSTALLED BY THE CONTRACTOR AT NO ADDITIONAL COST. (EXISTING FENCES WITHIN R/W TAKING LIMITS SHALL BE RECONSTRUCTED TO THE NEW R/W LINE AND ARE TO BE REIMBURSED UNDER THE MISCELLANEOUS BID ITEM).
- 30. ALL EXISTING TREES LOCATED WITHIN R/W LIMITS SHALL REMAIN UNLESS OTHERWISE NOTED.
- 31. ALL EXISTING STORM DRAINAGE STRUCTURES SHALL REMAIN UNLESS OTHERWISE NOTED.
- 32. ALL EXISTING BUILDINGS SHALL REMAIN UNLESS OTHERWISE NOTED
- 33. REMOVE AND REPLACE BASE AND SUB-BASE ACCORDING TO FDOT STANDARDS



COUNTY WORKS DEPT.	
TH AVENUE EAST	

102-1Maintenance of TrafficLS104-10-3Erosion ControlLS110-2-AClearing & GrubbingLS120-6EmbankmentCY400-2-2Conc Class NS, End WallsCY515-1-2Pipe Handrail-Guiderail, aluminumLF522-1Sidewalk 4"/5"/6"SY522-1Sidewalk 4"/5"/6"SY575-1SodSF430-175-115Pipe Culvert/Optional Material, Round, 15" S/CDLF430-982-123Mitered End Sect, Optional Round, 15" CDEA430-982-125Mitered End Sect, Optional Round, 18" CDEA536-1-0GuardRail-Roadway, Gen/LS TL-2 w/ end treatmentLF711-14-123Thermoplastic , std, white, solid, 12"LF711-11-125Thermoplastic , std, white, solid, 24"LF1080-14Utility Fixture adjust, modify or relocateEAMC1Pedestrian Bridge w/ SubstructureLSMC2Remove Existing FenceLF3,500MC3Shell, 6" ThickCY60MC4BoardwalkLF360MC5Rip RapSY11MC6Pvc Fence (Sugar Creek Estates)LS				
104-10-3Erosion ControlLS110-2-AClearing & GrubbingLS120-6EmbankmentCY120-7Conc Class NS, End WallsCY400-2-2Conc Class NS, End WallsCY515-1-2Pipe Handrail-Guiderail, aluminumLF522-1Sidewalk 4"/5"/6"SY522-1Sidewalk 4"/5"/6"SY575-1SodSF430-175-115Pipe Culvert/Optional Material, Round, 15" S/CDLF430-175-118Pipe Culvert/Optional Material, Round, 18" S/CDLF430-982-123Mitered End Sect, Optional Round, 15" CDEA536-1-0GuardRail-Roadway, Gen/LS TL-2 w/ end treatmentLF711-14-123Thermoplastic , std, white, solid, 12"LF711-11-125Thermoplastic , std, white, solid, 24"LF1080-14Utility Fixture adjust, modify or relocateEAMC1Pedestrian Bridge w/ SubstructureLSMC2Remove Existing FenceLF3,500MC3Shell, 6" ThickCY60MC4BoardwalkLF360MC5Rip RapSY11MC6Pvc Fence (Sugar Creek Estates)LS	101-1	Mobilization	LS	1
110-2-AClearing & GrubbingLS120-6EmbankmentCY155400-2-2Conc Class NS, End WallsCY22515-1-2Pipe Handrail-Guiderail, aluminumLF77522-1Sidewalk 4"/5"/6"SY1,88527-2Detectable WarningsSF88575-1SodSY1,000430-175-115Pipe Culvert/Optional Material, Round, 15" S/CDLF18430-175-118Pipe Culvert/Optional Material, Round, 18" S/CDLF23430-982-123Mitered End Sect, Optional Round, 18" CDEA36536-1-0GuardRail-Roadway, Gen/LS TL-2 w/ end treatmentLF188711-14-123Thermoplastic , std, white, solid, 12"LF211080-14Utility Fixture adjust, modify or relocateEA36MC1Pedestrian Bridge w/ SubstructureLSMC2Remove Existing FenceLF3,500MC3Shell, 6" ThickCY60MC4BoardwalkLF36MC5Rip RapSY11151536MC6Pvc Fence (Sugar Creek Estates)LS5715	102-1	Maintenance of Traffic	LS	1
120-6EmbankmentCY150120-6EmbankmentCY151120-7Conc Class NS, End WallsCY22515-1-2Pipe Handrail-Guiderail, aluminumLF77522-1Sidewalk 4"/5"/6"SY1,88527-2Detectable WarningsSF8575-1SodSY1,00430-175-115Pipe Culvert/Optional Material, Round, 15" S/CDLF18430-175-118Pipe Culvert/Optional Material, Round, 18" S/CDLF23430-982-123Mitered End Sect, Optional Round, 15" CDEA36536-1-0GuardRail-Roadway, Gen/LS TL-2 w/ end treatmentLF18711-14-123Thermoplastic , std, white, solid, 12"LF21711-11-125Thermoplastic , std, white, solid, 24"LF211080-14Utility Fixture adjust, modify or relocateEA36MC1Pedestrian Bridge w/ SubstructureLSMC2Remove Existing FenceLF3,500MC3Shell, 6" ThickCY60MC4BoardwalkLF36MC5Rip RapSY113535353535MC6Pvc Fence (Sugar Creek Estates)LS55353535	104-10-3	Erosion Control	LS	1
400-2-2Conc Class NS, End WallsCY22515-1-2Pipe Handrail-Guiderail, aluminumLF77522-1Sidewalk 4"/5"/6"SY1,88527-2Detectable WarningsSF8575-1SodSY1,00430-175-115Pipe Culvert/Optional Material, Round, 15" S/CDLF18430-175-118Pipe Culvert/Optional Material, Round, 18" S/CDLF23430-982-123Mitered End Sect, Optional Round, 18" S/CDEA3430-982-125Mitered End Sect, Optional Round, 18" CDEA3536-1-0GuardRail-Roadway, Gen/LS TL-2 w/ end treatmentLF188711-14-123Thermoplastic , std, white, solid, 12"LF21711-11-125Thermoplastic , std, white, solid, 24"LF241080-14Utility Fixture adjust, modify or relocateEA3MC1Pedestrian Bridge w/ SubstructureLSMC2Kemove Existing FenceLF3,500MC3Shell, 6" ThickCY60MC4BoardwalkLF360MC5Rip RapSY1133333MC6Pvc Fence (Sugar Creek Estates)LS533	110-2-A	Clearing & Grubbing	LS	1
515-1-2Pipe Handrail-Guiderail, aluminumLF7522-1Sidewalk 4"/5"/6"SY1,88527-2Detectable WarningsSF88575-1SodSY1,00430-175-115Pipe Culvert/Optional Material, Round, 15" S/CDLF18430-175-118Pipe Culvert/Optional Material, Round, 15" S/CDLF23430-982-123Mitered End Sect, Optional Round, 15" CDEA3430-982-125Mitered End Sect, Optional Round, 15" CDEA3536-1-0GuardRail-Roadway, Gen/LS TL-2 w/ end treatmentLF188711-14-123Thermoplastic , std, white, solid, 12"LF211080-14Utility Fixture adjust, modify or relocateEA3MC2Remove Existing FenceLF3,500MC3Shell, 6" ThickCY66MC4BoardwalkLF36MC5Rip RapSY11MC6Pvc Fence (Sugar Creek Estates)LS5	120-6	Embankment	CY	150
522-1Sidewalk 4"/5"/6"SY1,88527-2Detectable WarningsSF88575-1SodSY1,00430-175-115Pipe Culvert/Optional Material, Round, 15" S/CDLF188430-175-118Pipe Culvert/Optional Material, Round, 18" S/CDLF233430-982-123Mitered End Sect, Optional Round, 15" CDEA33430-982-125Mitered End Sect, Optional Round, 18" CDEA33536-1-0GuardRail-Roadway, Gen/LS TL-2 w/ end treatmentLF188711-14-123Thermoplastic , std, white, solid, 12"LF21711-11-125Thermoplastic , std, white, solid, 24"LF211080-14Utility Fixture adjust, modify or relocateEA34MC1Pedestrian Bridge w/ SubstructureLSMC2MC3Shell, 6" ThickCY66MC4BoardwalkLF36MC5Rip RapSY11MC6Pvc Fence (Sugar Creek Estates)LS	400-2-2	Conc Class NS, End Walls	CY	25
527-2Detectable WarningsSF80527-2Detectable WarningsSF80575-1SodSY1,00430-175-115Pipe Culvert/Optional Material, Round, 15" S/CDLF180430-175-118Pipe Culvert/Optional Material, Round, 18" S/CDLF233430-982-123Mitered End Sect, Optional Round, 15" CDEA33430-982-125Mitered End Sect, Optional Round, 18" CDEA33536-1-0GuardRail-Roadway, Gen/LS TL-2 w/ end treatmentLF188711-14-123Thermoplastic , std, white, solid, 12"LF21711-11-125Thermoplastic , std, white, solid, 24"LF211080-14Utility Fixture adjust, modify or relocateEA34MC1Pedestrian Bridge w/ SubstructureLSMC2MC2Remove Existing FenceLF3,500MC3Shell, 6" ThickCY66MC4BoardwalkLF364MC5Rip RapSY11MC6Pvc Fence (Sugar Creek Estates)LS54	515-1-2	Pipe Handrail-Guiderail, aluminum	LF	70
575-1SodSY1,00430-175-115Pipe Culvert/Optional Material, Round, 15" S/CDLF18430-175-118Pipe Culvert/Optional Material, Round, 18" S/CDLF23430-982-123Mitered End Sect, Optional Round, 18" CDEA3430-982-125Mitered End Sect, Optional Round, 18" CDEA3536-1-0GuardRail-Roadway, Gen/LS TL-2 w/ end treatmentLF18711-14-123Thermoplastic , std, white, solid, 12"LF21711-11-125Thermoplastic , std, white, solid, 24"LF211080-14Utility Fixture adjust, modify or relocateEA5MC2Remove Existing FenceLF3,500MC3Shell, 6" ThickCY6MC4BoardwalkLF36MC5Rip RapSY11MC6Pvc Fence (Sugar Creek Estates)LS5	522-1	Sidewalk 4"/5"/6"	SY	1,886
430-175-115Pipe Culvert/Optional Material, Round, 15" S/CDLF18430-175-118Pipe Culvert/Optional Material, Round, 18" S/CDLF23430-982-123Mitered End Sect, Optional Round, 18" CDEA3430-982-125Mitered End Sect, Optional Round, 18" CDEA3536-1-0GuardRail-Roadway, Gen/LS TL-2 w/ end treatmentLF18711-14-123Thermoplastic , std, white, solid, 12"LF21711-11-125Thermoplastic , std, white, solid, 24"LF211080-14Utility Fixture adjust, modify or relocateEA5MC2Remove Existing FenceLF3,500MC3Shell, 6" ThickCY66MC4BoardwalkLF36MC5Rip RapSY11MC6Pvc Fence (Sugar Creek Estates)LS5	527-2	Detectable Warnings	SF	80
430-175-118Pipe Culvert/Optional Material, Round, 18" S/CDLF233430-982-123Mitered End Sect, Optional Round, 15" CDEA233430-982-125Mitered End Sect, Optional Round, 18" CDEA233536-1-0GuardRail-Roadway, Gen/LS TL-2 w/ end treatmentLF188711-14-123Thermoplastic , std, white, solid, 12"LF214711-11-125Thermoplastic , std, white, solid, 24"LF2141080-14Utility Fixture adjust, modify or relocateEA234MC1Pedestrian Bridge w/ SubstructureLS245MC2Remove Existing FenceLF3,500MC3Shell, 6" ThickCY66MC4BoardwalkLF366MC6Pvc Fence (Sugar Creek Estates)LS245	575-1	Sod	SY	1,000
430-982-123Mitered End Sect, Optional Round, 15" CDEA430-982-125Mitered End Sect, Optional Round, 18" CDEA536-1-0GuardRail-Roadway, Gen/LS TL-2 w/ end treatmentLF711-14-123Thermoplastic , std, white, solid, 12"LF711-11-125Thermoplastic , std, white, solid, 24"LF7080-14Utility Fixture adjust, modify or relocateEAMC1Pedestrian Bridge w/ SubstructureLSMC2Remove Existing FenceLFMC3Shell, 6" ThickCYMC4BoardwalkLFMC5Rip RapSYMC6Pvc Fence (Sugar Creek Estates)LS	430-175-115	Pipe Culvert/Optional Material, Round, 15" S/CD	LF	180
430-982-125Mitered End Sect, Optional Round, 18" CDEA536-1-0GuardRail-Roadway, Gen/LS TL-2 w/ end treatmentLF1811-14-123Thermoplastic , std, white, solid, 12"LF711-11-125Thermoplastic , std, white, solid, 24"LF1080-14Utility Fixture adjust, modify or relocateEAMC1Pedestrian Bridge w/ SubstructureLSMC2Remove Existing FenceLF3,500MC3Shell, 6" ThickMC4BoardwalkLFMC5Rip RapSYMC6Pvc Fence (Sugar Creek Estates)LS	430-175-118	Pipe Culvert/Optional Material, Round, 18" S/CD	LF	232
536-1-0GuardRail-Roadway, Gen/LS TL-2 w/ end treatmentLF536-1-0GuardRail-Roadway, Gen/LS TL-2 w/ end treatmentLF711-14-123Thermoplastic , std, white, solid, 12"LF711-11-125Thermoplastic , std, white, solid, 24"LF1080-14Utility Fixture adjust, modify or relocateEAMC1Pedestrian Bridge w/ SubstructureLSMC2Remove Existing FenceLF3,500MC3Shell, 6" ThickMC4BoardwalkLFMC5Rip RapSYMC6Pvc Fence (Sugar Creek Estates)LS	430-982-123	Mitered End Sect, Optional Round, 15" CD	EA	2
711-14-123Thermoplastic , std, white, solid, 12"LF21711-11-125Thermoplastic , std, white, solid, 24"LF211080-14Utility Fixture adjust, modify or relocateEAEAMC1Pedestrian Bridge w/ SubstructureLSMC2Remove Existing FenceLF3,500MC3Shell, 6" ThickCY66MC4BoardwalkLF366MC5Rip RapSY11MC6Pvc Fence (Sugar Creek Estates)LS	430-982-125	Mitered End Sect, Optional Round, 18" CD	EA	3
711-11-125Thermoplastic , std, white, solid, 24"LF241080-14Utility Fixture adjust, modify or relocateEAMC1Pedestrian Bridge w/ SubstructureLSMC2Remove Existing FenceLF3,500MC3Shell, 6" ThickCYMC4BoardwalkLFMC5Rip RapSYMC6Pvc Fence (Sugar Creek Estates)LS	536-1-0	GuardRail-Roadway, Gen/LS TL-2 w/ end treatment	LF	185
1080-14Utility Fixture adjust, modify or relocateEAMC1Pedestrian Bridge w/ SubstructureLSMC2Remove Existing FenceLF3,500MC3Shell, 6" ThickCYMC4BoardwalkLFMC5Rip RapSYMC6Pvc Fence (Sugar Creek Estates)LS	711-14-123	Thermoplastic, std, white, solid, 12"	LF	214
MC1Pedestrian Bridge w/ SubstructureLSMC2Remove Existing FenceLF3,500MC3Shell, 6" ThickCY66MC4BoardwalkLF366MC5Rip RapSY11MC6Pvc Fence (Sugar Creek Estates)LS	711-11-125	Thermoplastic, std, white, solid, 24"	LF	20
MC2Remove Existing FenceLF3,500MC3Shell, 6" ThickCY60MC4BoardwalkLF360MC5Rip RapSY11MC6Pvc Fence (Sugar Creek Estates)LS	1080-14	Utility Fixture adjust, modify or relocate	EA	1
MC3Shell, 6" ThickCY60MC4BoardwalkLF360MC5Rip RapSY19MC6Pvc Fence (Sugar Creek Estates)LS	MC1	Pedestrian Bridge w/ Substructure	LS	1
MC4BoardwalkLF360MC5Rip RapSY11MC6Pvc Fence (Sugar Creek Estates)LS	MC2	Remove Existing Fence	LF	3,500
MC5 Rip Rap SY 1 MC6 Pvc Fence (Sugar Creek Estates) LS	MC3	Shell, 6" Thick	CY	60
MC6 Pvc Fence (Sugar Creek Estates) LS	MC4	Boardwalk	LF	360
	MC5	Rip Rap	SY	15
MC7 Pvc Fence (Sugar Creek Country Club) LS	MC6	Pvc Fence (Sugar Creek Estates)	LS	1
	MC7	Pvc Fence (Sugar Creek Country Club)	LS	1

MANATEE PUBLIC W 1022 26T BRADENTON, FL. 34208 SCOTT MAY, P.E. (941) 708-7450 EXT. FAX: (941) 708-7415

TECO/PEOPLES GAS CO. 8261 VICO COURT SARASOTA, FL. 34240 (941) 342–4030 DAN SHANAHAN FAX: (941) 342–4011 EMERGENCY: 1-877-832-6911

FRONTIER COMMUNICATIONS 1701 RINGLING BLVD. SARASOTA, FL. 34236 JOHN PLOTT (941) 906–6707 FAX: (941) 906–6706 John.Plott@ftr.com

FLORIDA POWER & LIGHT 1253 12TH AVENUE EAST PALMETTO, FL 34221 GREG COKER (941) 723–4430 FAX: (941) 723–4444 EMERGENCY: 1–800–4–0UTAGE Greg_Coker@fpl.com

MANATEE COUNTY HEALTH DEPT. 410 6th AVENUE EAST BRADENTON, FL. 34208 (941) 748-0747 EXT. 1355

FAX: (941) 750-9364

SOUTHWEST FLORIDA WATER MANAGEMENT DISTRICT SARASOTA SERVICE OFFICE STEVE LOPES 6750 FRUITVILLE ROAD SARASOTA, FL. 34240 (941) 377-3722 FAX: (941) 373-7660

nee									FLORIDA P.E. # 69268		
Eno	DATE	DESCRIPTION	DATE	PROJECT #	178-0019900	SURVEYED	ZNS	07/2019	YANRONG FU, P.E.	where a	
2				SURVEY #	01.7.0	DESIGNED	IFAICE	07/2010		Manatee	PUBLIC WORKS DEPARTMENT
wa				SURVET #	N/A	DESIGNED	JEA/SF	07/2019			ENGINEERING SERVICES
ligh				SEC./TWN./RGE	32/34S/18E	DRAWN	JEA	07/2019		County	1022 26th Avenue East, Bradenton, FL 34208
Η				SCALE		CHECKED	SF	07/2019	Signature & Date		

1

2

3

4

5

6

7

8

9

10

11

12

13

14

15

16

17

18

19

20

21

22

23

24

25



LEGEND

EXISTING

 \triangle BUSH X TREE OAK TREE PALM TREE PALM TREE PINE TREE EDGE OF VEGETATION - CHAIN LINK FENCE ----- WOOD FENCE ----- BARBED WIRE FENCE -----FM ------ FORCE MAIN ------- PW ------- POTABLE WATER ------ RW ------- RECLAIMED WATER GAS GAS LINE -------OVERHEAD_CHARTER_TV ------ CHR ------- BURIED_CABLE_TV ------ OE ------- OVERHEAD ELECTRIC ------ OVERHEAD FRONTIER ----- FTR ------ BURIED FRONTIER ------ FO ------- BURIED FIBER OPTIC BU BU BURIED_UTILITY - OVERHEAD UTILITY (S) SANITARY SEWER MANHOLE +++++++ RAIL ROAD TRACKS - EDGE OF CONCRETE EDGE OF ROAD TEL TED TELEPHONE SERVICE BOX ----- EX TOS ----- TOE OF SLOPE --- EX TOB --- TOP OF BANK - PROPERTY LINE MITERED END SECTION _____ RIGHT OF WAY

ABBREVIATIONS

R/W CONC ASPH DRWY SWK FP BOC

RIGHT OF WAY CONCRETE ASPHALT DRIVEWAY SIDEWALK EDGE OF PAVEMENT BACK OF CURB

PROPOSED

- SERVICE LINE - PROPOSED EASEMENT FIRE HYDRANT VALVE SANITARY SEWER MANHOLE ▶. BLOW OFF ASSEMBLY REDUCER ΤH TEE HORIZONTAL BEND VERTICAL BEND \rightarrow PLUG 0 0 MASTER METER ASSEMBLY SERVICE LINE & METER DOUBLE SERVICE

EMERGENCY CONTACTS

FLORIDA GAS TRANSMISSION 7804 ANDERSON RD TAMPA FL 33634 CHAD HARRELL PHONE: (813) 466-3327 chad.harrell@sug.cor

DEPARTMENT OF ENVIRONMENTAL PROTECTION 13051 N. TELECOM PKWY TEMPLE TERRACE, FL 33637 ED WATSON PHONE: (813) 470-5875 FAX: (813) 470-5993

CHARTER COMMUNICATIONS 5413 E. STATE ROAD 64 BRADENTON, FL. 34208-5535 TOM WRIGHT (941) 748-3816 EXT. 21348 Tom.Wright@charter.com SUNSHINE_STATE_ONE CALL OF FLORIDA 1-(800) 432-4770

MANATEE COUNTY PUBLIC WORKS DEPT./TRAFFIC WORKS DEPI./IRAFIC ENGINEERING/ ATMS 2101 47TH TERRACE EAST BRADENTON, FL 34203 VISHAL KAKAAD, P.E. (941) 749–3500 EXT. 7812 FAX: (941) 749-3571 vishal.kakkad@mymanatee.org

FLORIDA DEPARTMENT OF TRANSPORTATION 1840 61ST ST. SARASOTA FLORIDA ED GIDDENS (941) 359-7313 (941) 359-5646

CITY OF BRADENTON PUBLIC WORKS 1411 9TH ST WEST BRADENTON, FL. 34205 JIM McLELLAN JIM.MCLELLAN@CITYOFBRADENTON.COM PHONE (941) 708-6300 FAX (941) 708-6309

FLORIDA POWER AND LIGHT TRANSMISSIONS 15430 ENDEAVOR DRIVE JUPITER, FL. 33478 GARY PETERSON PHONE: (561) 904-3665 gary.n.peterson@fpl.com

> YANRONG FU, P,E, State of Florida Professional Engineer, License No. 69268

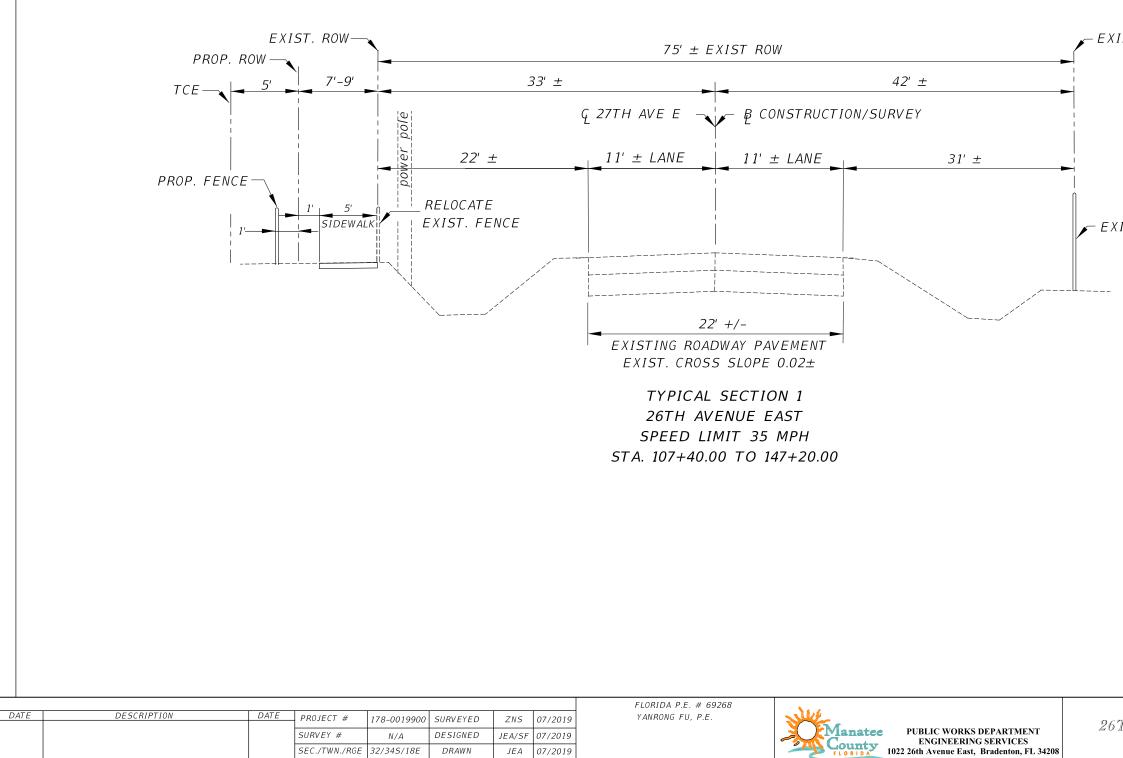
This item has been electronically signed and sealed by YANRONOG FU, P.E. on 04/29/2020 using a SHA authentication code.

Printed copies of this document are not considered signed and sealed and the SHA authentication code must be verified on any electronic copies.

26TH AVENUE EAST SIDEWALK

GENERAL NOTES AND LEGEND QUANTITIES

SHEET NO. 04



SCALE

CHECKED

SF 07/2019

Signature & Date

EXIST. MAINTAINED ROW

EXIST. CHAIN LINK FENCE

YANRONG FU, P,E, State of Florida Professional Engineer, License No. 69268

This item has been electronically signed and sealed by YANRONOG FU, P.E. on 04/29/2020 using a SHA authentication code.

Printed copies of this document are not considered signed and sealed and the SHA authentication code must be verified on any electronic copies.

26TH AVENUE EAST SIDEWALK TYPICAL SECTION

sheet no. *05*

SURVEYOR'S REPORT

ANATEE COUNTY PROJECT NO. 001990 ZNS File No. 00-44702

I hereby certify that:

- I am a Professional Surveyor and Mapper, registered in the State of Florida, holding Certificate No. PSM 7219 and that I am acting on behalf of ZNS Engineering, L.C., a corporation authorized to offer services of registered Surveyors and Mappers in the State of Florida, holding L.B. No. 6982.
- 2. This certificate is made to Topographic Survey of 26th Avenue East from 27th Street East to the east line of Sugar Creek Estates. The survey was prepared for design of roadway improvements and was completed July 2019.
- 3. I hereby certify that the survey prepared under my direct supervision is to the best of my knowledge, information and belief, a true and correct representation of the existing improvements shown and meets the requirements of Chapter 5J-17, Florida Administrative Code, as it pertains to Topographic Surveys.
- 4. The bearings shown are based on the Florida State Plane Coordinate System, (West Zone) NAD 83/2011 and were derived using Real Time Kinematic Method and the Florida Department of Transportation Permanent Reference Network. The published values of "COB 1019" (PID# DO6903) and "A 700" (PID# DL1772), were used to validate the project coordinates.
- 5. Elevations shown are based on the National American Vertical Datum of 1988. The Benchmarks these elevations are derived from are:
- Manatee County Benchmark #129-88-11, Elevation = 6.45'.
- Manatee County Benchmark #129-88-09, Elevation = 9.47'.
- The conversion to 1929 National Geodetic Vertical Datum is: +0.98' using the CORPSCON program.
- 6. Improvements such as, but not limited to, landscape features and subsurface improvements have not been located except as shown. The location of all subsurface improvements (utilities) should be verified in the field prior to any excavation.
- 7. No ownerships of record reflecting easements, rights of way, and/or ownership are known by, or were furnished to this surveyor, except as shown hereon.
- 8. Monuments at property corners depicted were not recovered or set, unless noted.

9. Parcel information shown hereon was gathered from the Manatee County Geographic Information System Property Information web site.

10. This survey does not warranty title, zoning easements or ownership.

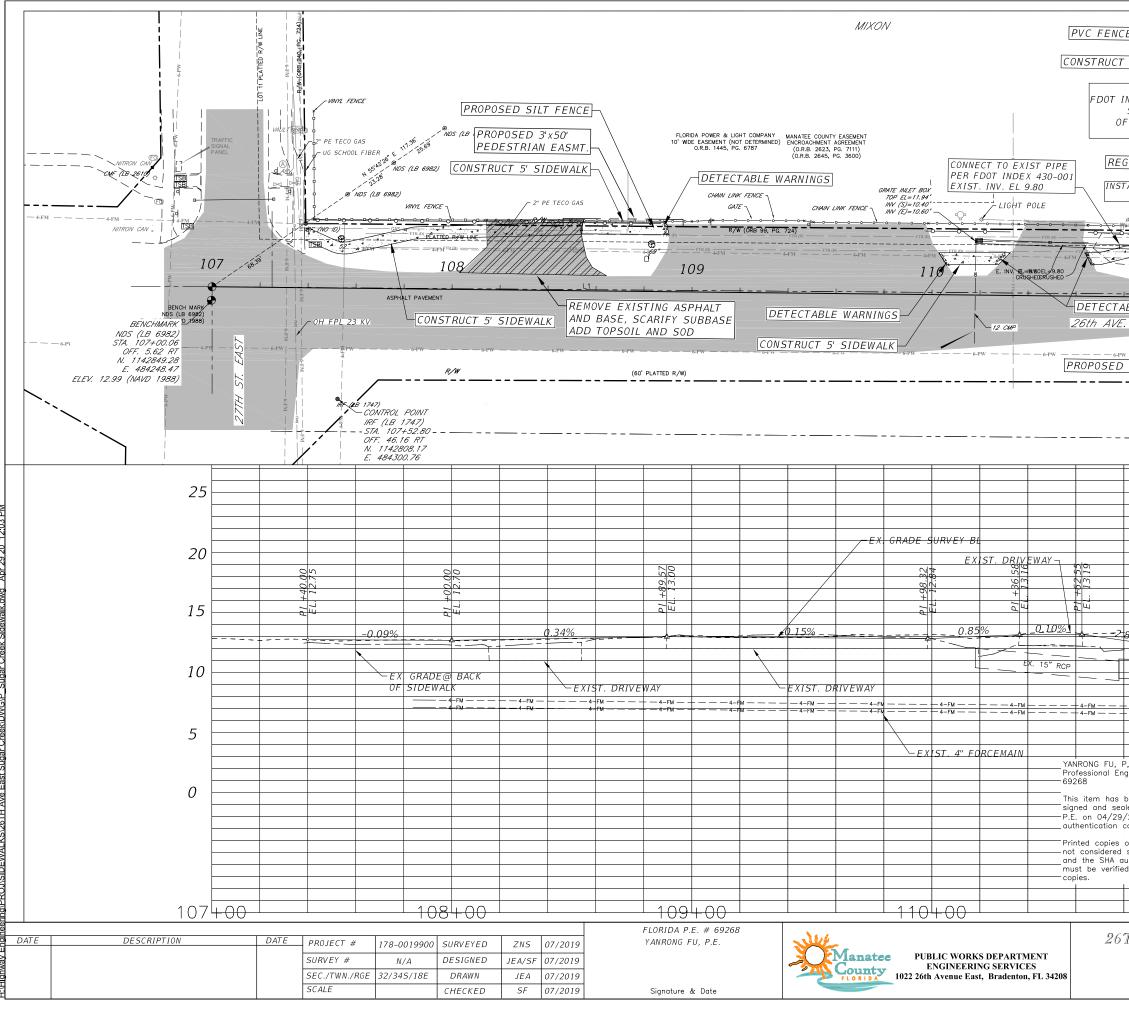
26TH Ave. East										
Number	Length	Radius	Line/Chord Direction	A Value	START STATION	END STATION	START NORTHING	END NORTHING	START EASTING	END EAS
L1	2698.997		S89° 22' 34.14"E		107+00.00	133+99.00	1142854.9	1142825.5	484248.5	486947.3
С 1	2.246	200.000	589° 41' 52.30"E		133+99.00	134+01.24	1142825.5	1142825.5	486947.3	486949.6
L2	1398.757		N89° 58' 49.54"E		134+01.24	148+00.00	1142825.5	1142826.0	486949.6	488348.3

nee							-	
Engi	DATE	DESCRIPTION	DATE	PROJECT #	178-0019900	SURVEYED	ZNS	07/2019
way				SURVEY #	N/A	DESIGNED	JEA/SF	07/2019
liah				SEC./TWN./RGE	32/34S/18E	DRAWN	JEA	07/2019
ż				SCALE		CHECKED	SF	07/2019

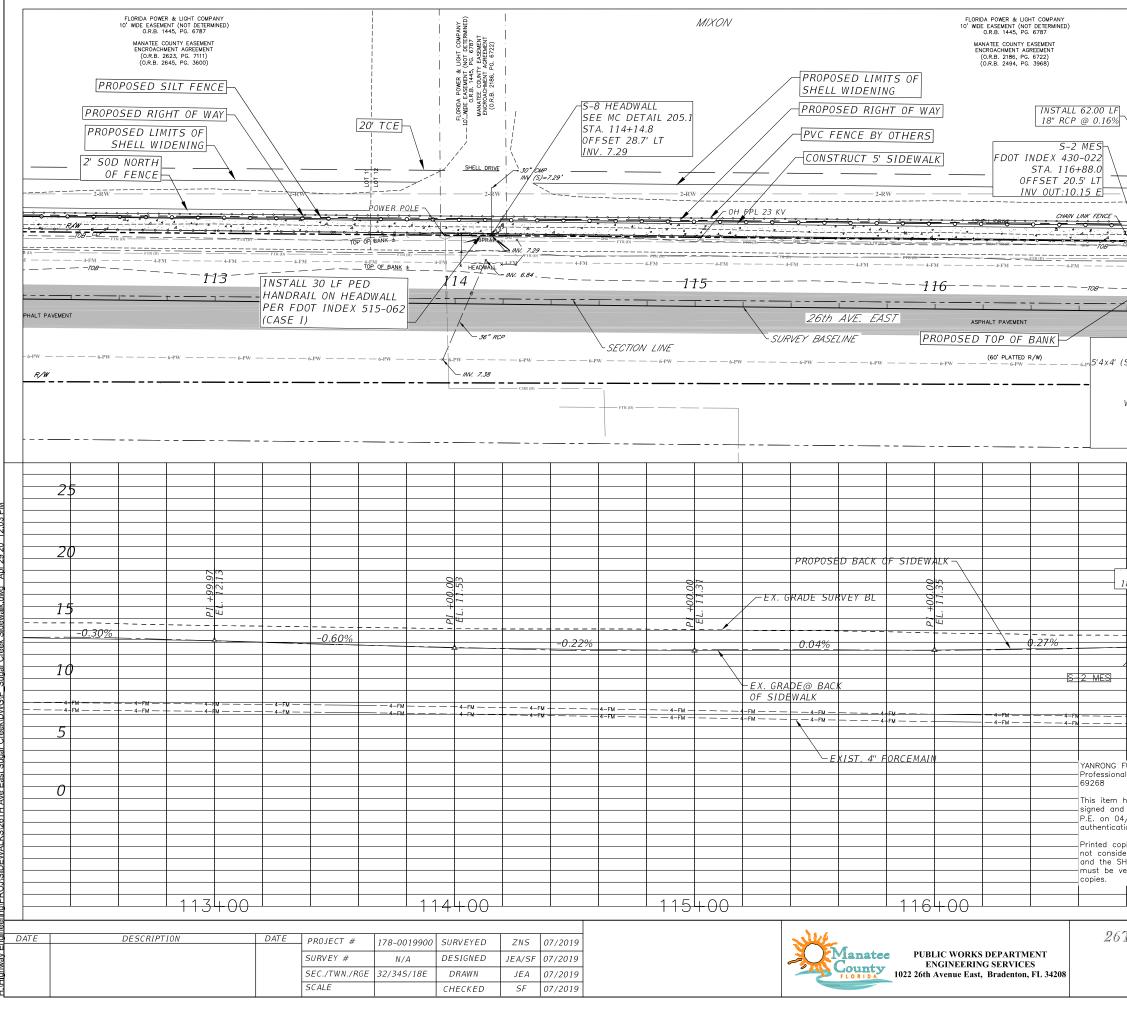


20

ASTING			
3			
3			
	YANRONG FU, P,E, State of Florida Professional Engineer, License No. 69268		
	This item has been electronically signed and sealed by YANRONOG FU, P.E. on 04/29/2020 using a SHA authentication code.		
	Printed copies of this document are not considered signed and sealed and the SHA authentication code must be verified on any electronic copies.		
6TH AVENUE	EAST SIDEWALK		
SURVEY	CONTROL	sheet n <i>06</i>	10.

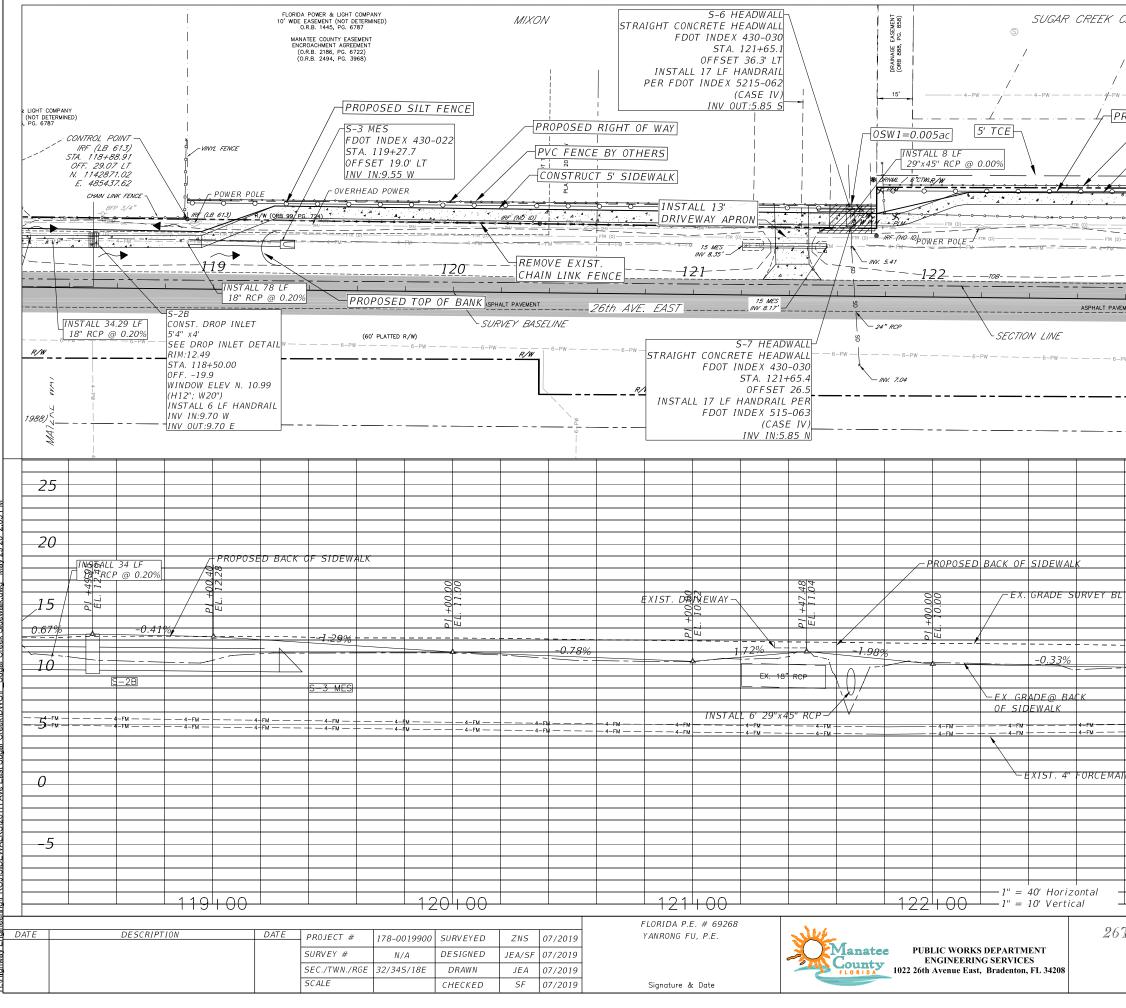


E BY OTHERS				1	
5' SIDEWALK	\backslash		-2-FM		
5-1 MES	$\langle \rangle$				
NDEX 430-022 STA. 111+58.8 FFSET 19.1'LT INV IN:9.40W				20'	40'
GRADE SWALE	- +	<u> </u>		·	
ALL 80.88 LF 15" RCP @ 0.37%	\bigwedge		2-RW	20' TCE	
					<u> </u>
File Contraction of the second		-4-FM		NK-±	FTR (D)
	P_OF BANK_±		 _	<u>-</u> 11	2
BLE WARNINGS	<u> </u>		<u> </u>	<u> </u>	<u> </u>
EAST			\	RVEY BASEL	
TOP OF BANK			∽ <i>SEC</i> — 6-₽₩ — —		
					25
					20
92		- PROPOSI	ED BACK	DF SIDEW	7
+99.6				667	<u>15</u>
/					<u> </u>
		0.32%		&	
· · · ·					-10-
- <u>- 4-FM</u>	4-FM — — —	<u> </u>		-FM — — —	
		INSTALL 8	1 / F		<u> 4 - FM</u>
P,E, State of Florida		15" RCP (
gineer, License No.					
been electronically Iled by YANRONOG FU, /2020 using a SHA code.					-0
of this document are signed and sealed uthentication code d on any electronic					
111+00		= 40' Hor = 10' Vert		-112	+00
TH AVENUI	e eas	T SID	EWAL	.K	
PLAN A					SHEET NO
STA.107-	•00 T(0 112	*20		sheet no. <i>07</i>




v Epgineering\PROJ\SIDEWALKS\26TH Ave East Sugar Creek\DWG\P_Sugar Creek Sidewalk.dwg_Apr 2

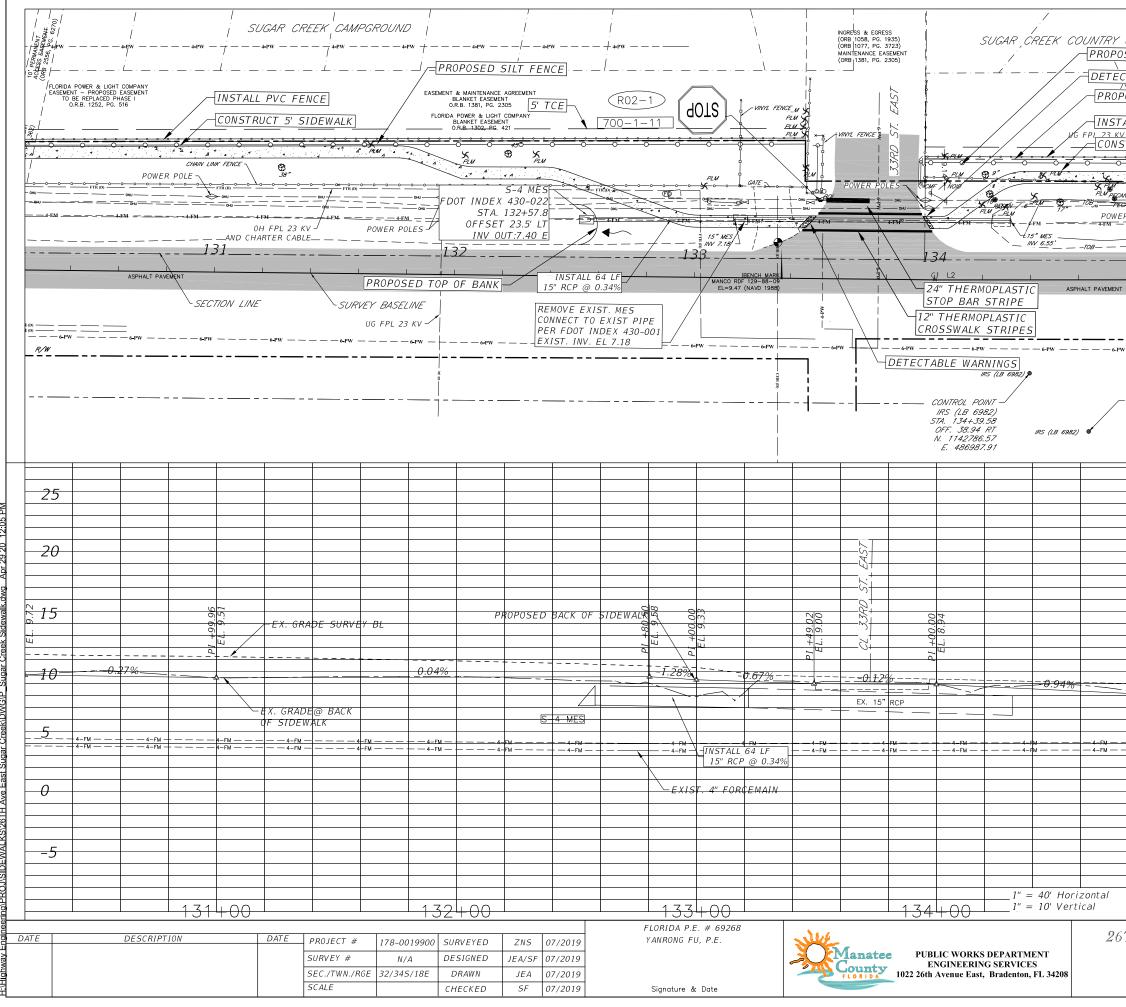
REMOVE EXIST. MES CONNECT TO EXIST PIPE PER FDOT INDEX 430-001 EXIST. INV. EL 9.77 REMOVE EXIST. MES CONNECT TO EXIST PIPE PER FDOT INDEX 430-001 EXIST. INV. EL 9.99 concert prive	DATE OF THE STATEMENT (OUT DETERMINED)
OH FPL-23 KV	0-0-0
	18" MES 18 INV 9.77
S-2 AP 18" R0 CONSTRUCT DROP INLET SEE DROP INLET DETAIL)	L 41 LF <u>CP</u> @ 0.30%
	25
INSTALL 62 LF 016% 8" RGR@ 0.16% 4 90 1 1 1	
U, P,E, State of Florida	
has been electronically sealed by YANRONOG FU, /29/2020 using a SHA ion code.	0
bies of this document are	
117400 1" = 40' Horizontal 1" = 10' Vertical 11 E	3400
TH AVENUE EAST SIDEWALK	
PLAN AND PROFILE STA. 112+20 TO 118+20	SHEET NO. 08



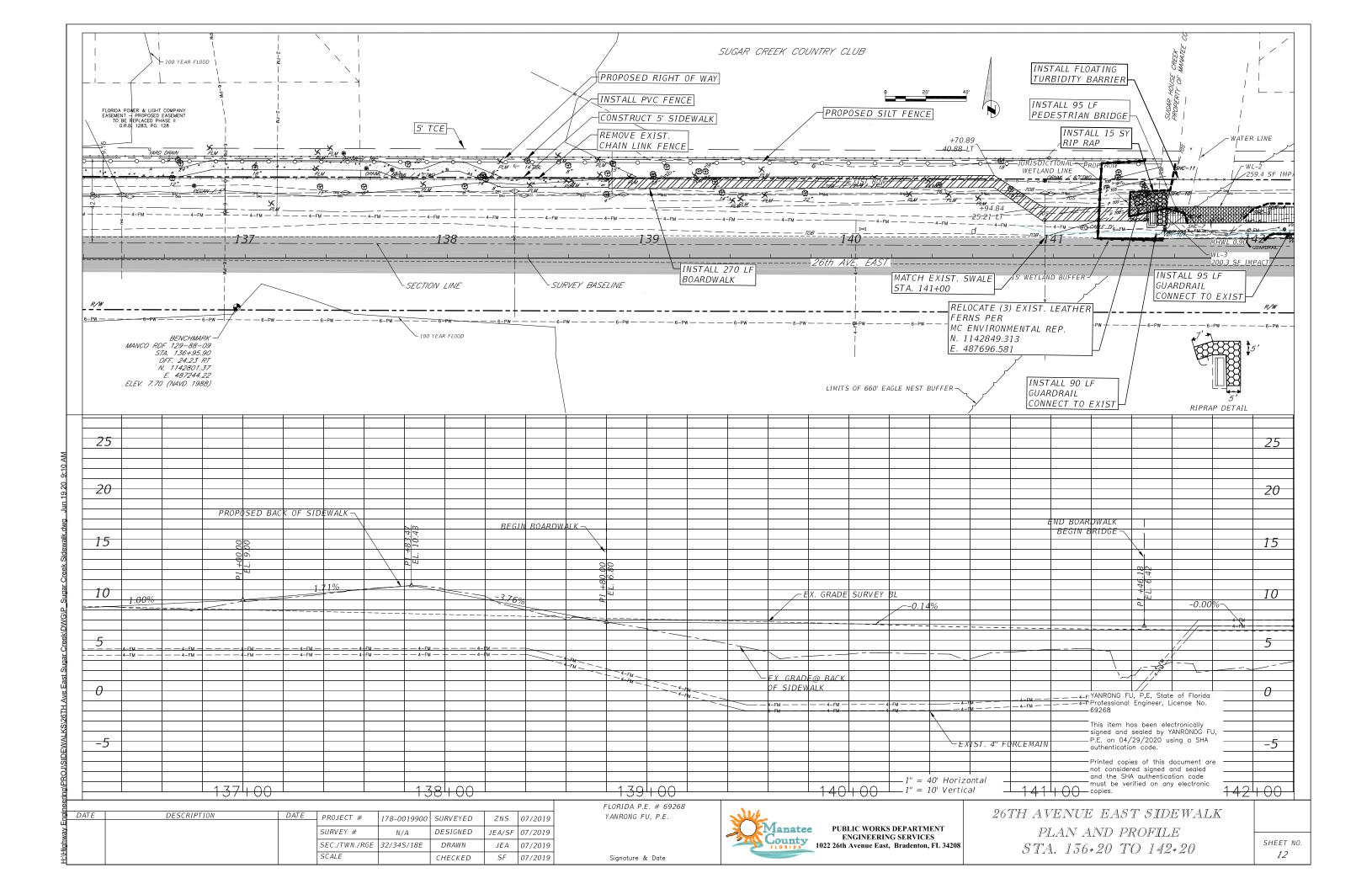
CAMPGROUND	/ / / / /			/ 	
ROPOSED SILT FE		/	FLORIDA PC	20' 20' DWER & LIGHT CO INKET EASEMENT B. 1302, PG. 421	40'
CONSTRUCT 5'			MANA ENCR (OI	TEE COUNTY EASI DACHMENT AGREE RB 2196, PG. 449 RB 2615, PG. 490	EMENT MENT 94)
		о о о о о о о о о о о о о о о о о о о		СЕ - они	••••••••••••••••••••••••••••••••••••••
<u>123</u>		<i>TOB</i>			24
w — — — — 6-РW — —	— — — 6-PW		— 6-PW — — ·	— — 6-PW	
					R/W
					25
					20
PI +00.00 E.L. 9.67				PI 499.87	19.01 15
		_0_93% -			10
	-FM <u>— — —</u> -FM — — —	<u> </u>	4	FM — — — - -FM — —	— <u>— FM</u> — - — — — — FM — -
N	Profess 69268 This ite signed	NG FU, P,E, ional Engine em has bee and sealed 04/29/20	er, License n electronic by YANRON	No ally OG FU,	0
	Printed Printed not cor and the	copies of sidered sig SHA authored controls	e. this docume ned and sec entication co	nt are aled	-5
123+00				124	100
TH AVENUE PLAN A STA. 118	ND PI	ROFIL	E	K	SHEET NO. 09

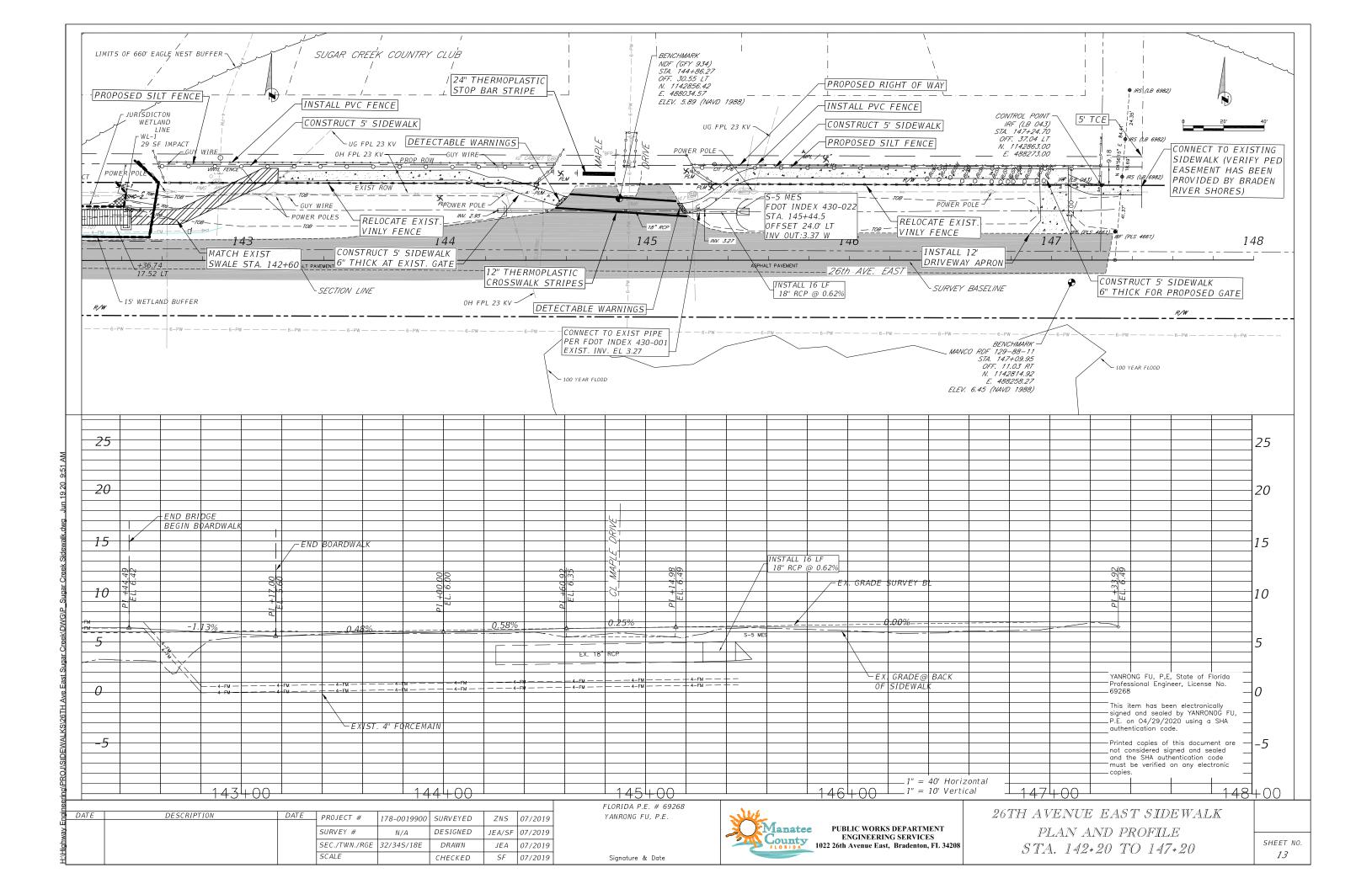



 		— 4PW — — -
/ EASEMENT REEMENT 4494) 4902)	EASEMENT & MAINTENANCE AGREE BLANKET EASEMENT O.R.B. 1361, P.G. 2305 UG FPL 23 KV ~	
<u>-</u> <u></u>	CHAIN LINK FENCE 10' FP&L EASEMENT (ORB 1175, PG. 355	
ASPHALT F		<u>30</u>
		25
<i>E</i> 10.20		15 5 GC
	4-FM	5 — 4-FM — 4-PM
	69268 This item has been electronically signed and sealed by YANRONOG FU, P.E. on 04/29/2020 using a SHA authentication code. Printed copies of this document are not considered signed and sealed and the SHA authentication code must be verified on any electronic copies.	-5
PLAN AI	EAST SIDE WALK ND PROFILE 20 TO 130+20	SHEET NO.

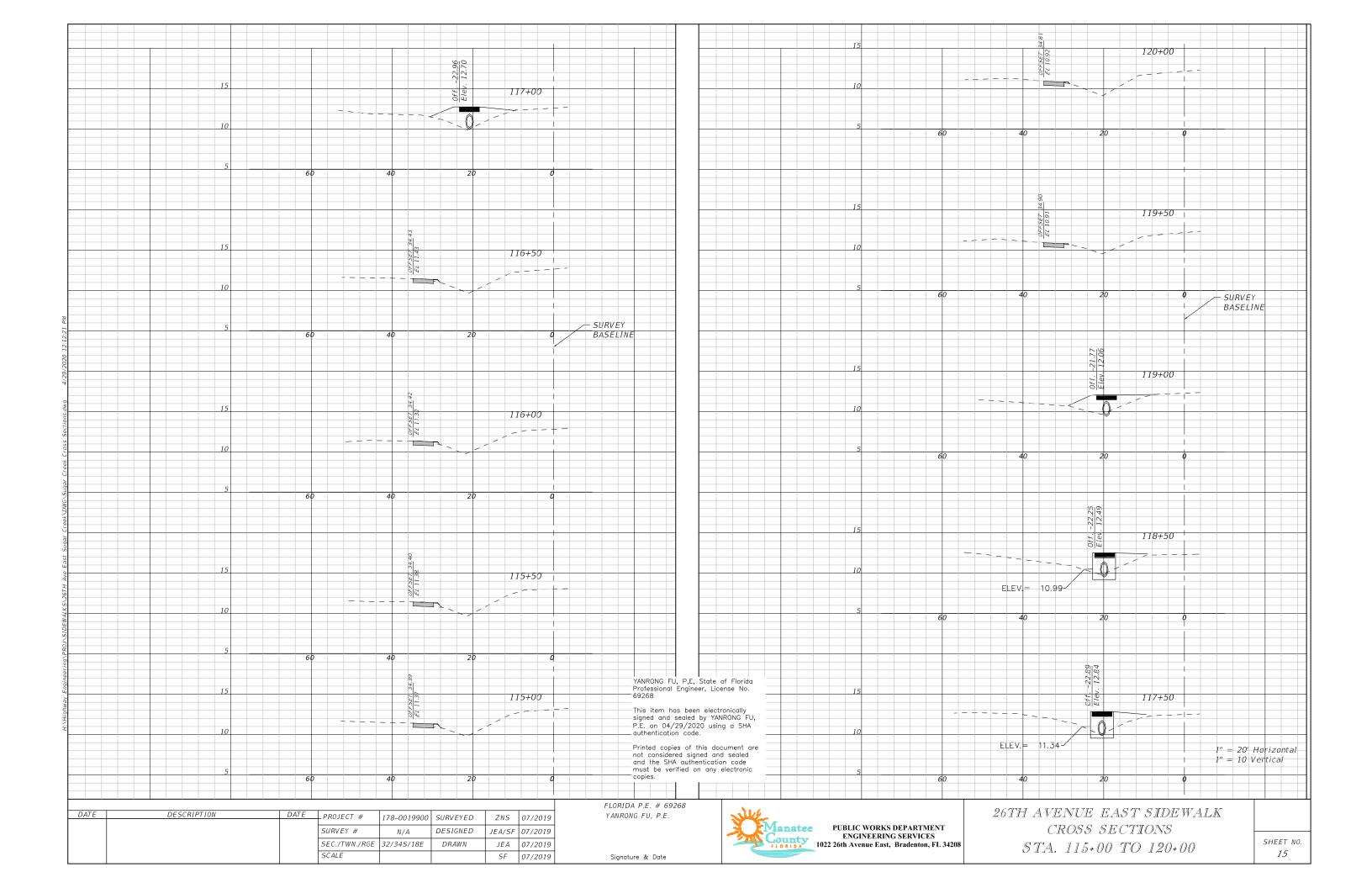



	. 1		1		1	1			
CLUB	iΚ.	00 YEAR FLOOD	1	1					
SED SILT		UU TEAR FLOUD	1						
/ í				_ 🛴	_				
TABLE W,	ARNINGS								
OSED RIG	GHT OF W	'AY	0	- 20	ı′ 40	,			
$\langle \rangle$									
ALL PVC F	ENCE			5' TCE	~				
<u></u> TRUCT 5'	SIDEWA					4			
	SIDEWA				÷	- - - -			
X									
PLM		MM WATER UBA				╧╼╼╼╼			
V / 8"044"	h	RMATER UBA		- *	<u> </u>	-TOB			
R POLES	10"				оно 12	2.00			
<u> </u>	м — — — –			REMOVE	EXIST				
					NK FENC	E			
13	35				\sim	6			
	-								
			I						
	20	Sth AVE.	EAST						
						- 40			
						<i>R/W</i>			
	— 6-PW — —	— — 6-PW -		6-PW — — —	- — 6-PW —				
CONTROL PO	DINIT								
IRS (LB 692									
STA. 134+6 OFF. 63.22	4.20 RT								
N. 1142762 E. 487012.5	2.31		\mathbf{i}						
E. 487012.5	54		∕- 100 Y	EAR FLOOD					
1									
						25			
						25			
						-20			
						20			
						1 -			
	~					15			
00					00.	0 <i>0</i> .			
+00.	L. 8.				+00.00	L. 8.			
I	Ε				+ Id	Η H			
<u>م</u>					٩	10			
			0.00%-						
						5			
<u> </u>		<u>4-FM — —</u> 4-FM — —	<u> </u>		<u>- 4-FM — — -</u> - 4-FM — — -	- <u> </u>			
	Y/	ANRONG FU,	P,E, State	of Florida					
		rofessional E 9268	ngineer, Lice	ense No.		-0			
		nis item has	heen close	onically		-			
1	si	gned and se	ealed by YAN	IRONOĠ FU,					
	P.	E. on 04/29 uthentication	9/2020° usin	g a SHA					
		inted copies ot considered	of this doo d signed and	cument are d sealed		-5			
	ar	nd the SHA	authenticatic	on code					
		ust be verifi opies.	iea on any i	electronic					
					170				
-135	+00	1	1		136	+00			
		T T AC'	יתוזא יד	בי זאר א זי	K				
TH AV	EINUE	LAO	1 SADA	C W AL.	/\				
PI	AN A	ND PI	ROFILI	E					
						SHEET N	10.		
JIA	STA, 130+20 TO 136+20								

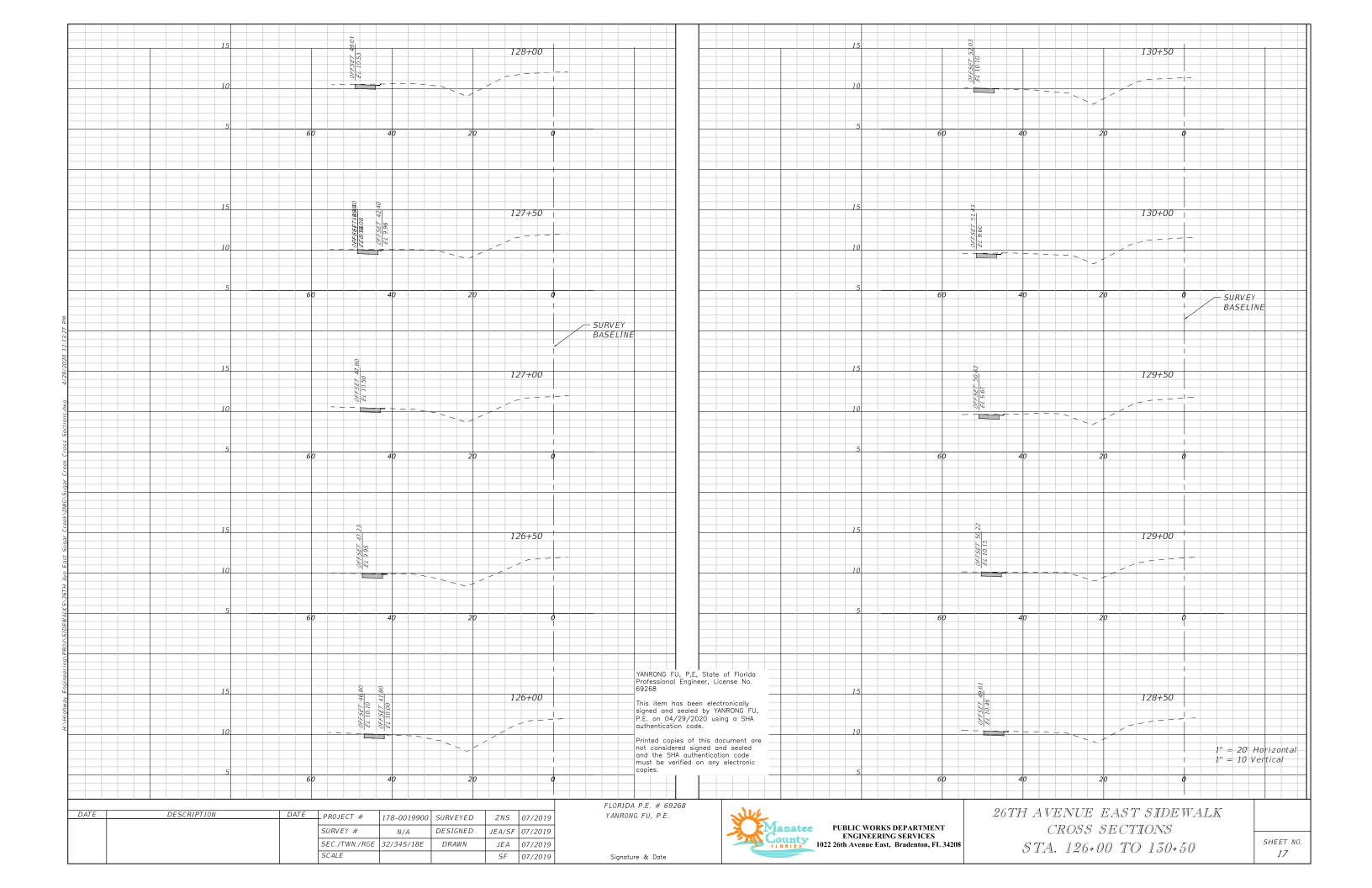


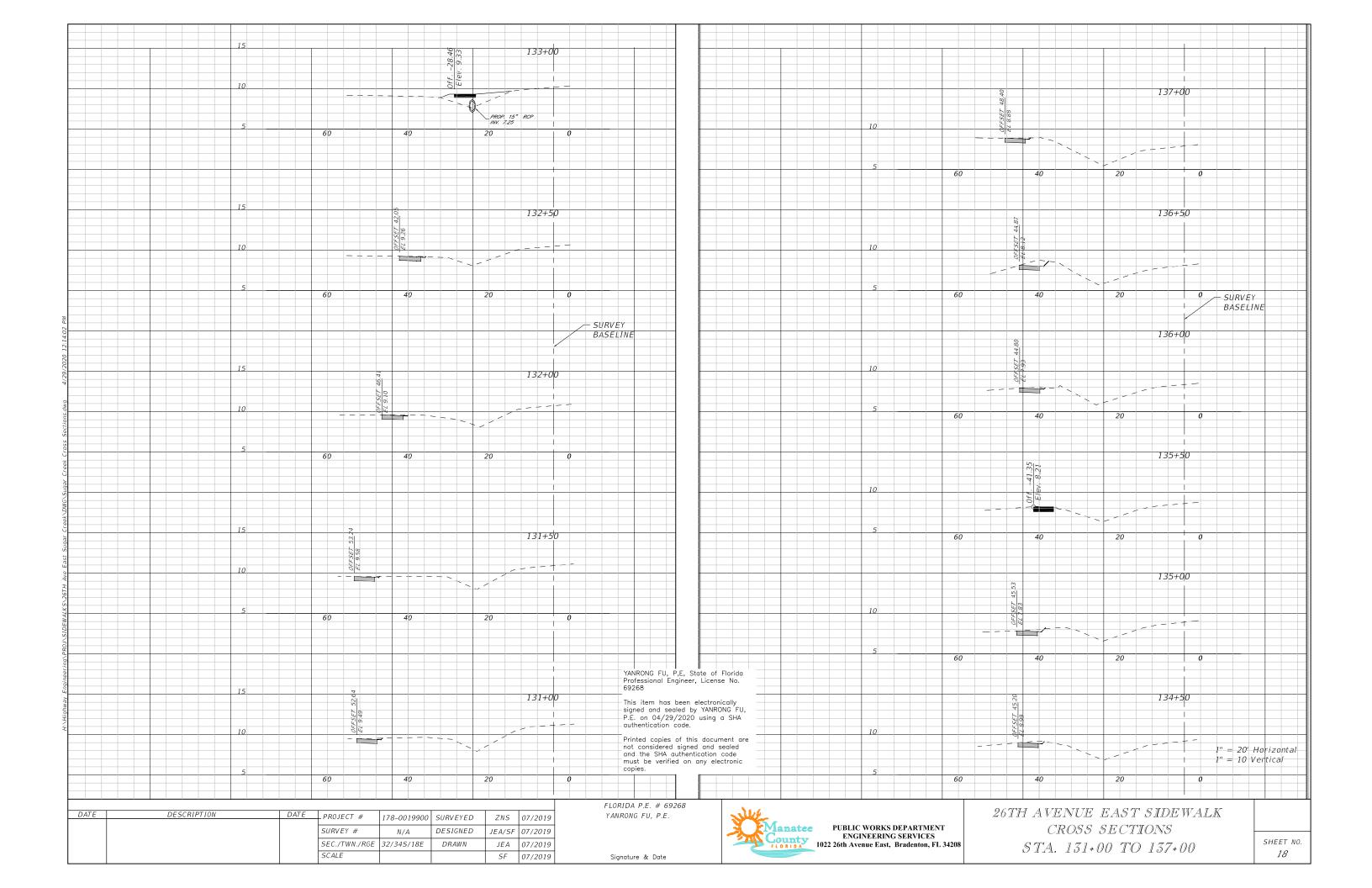


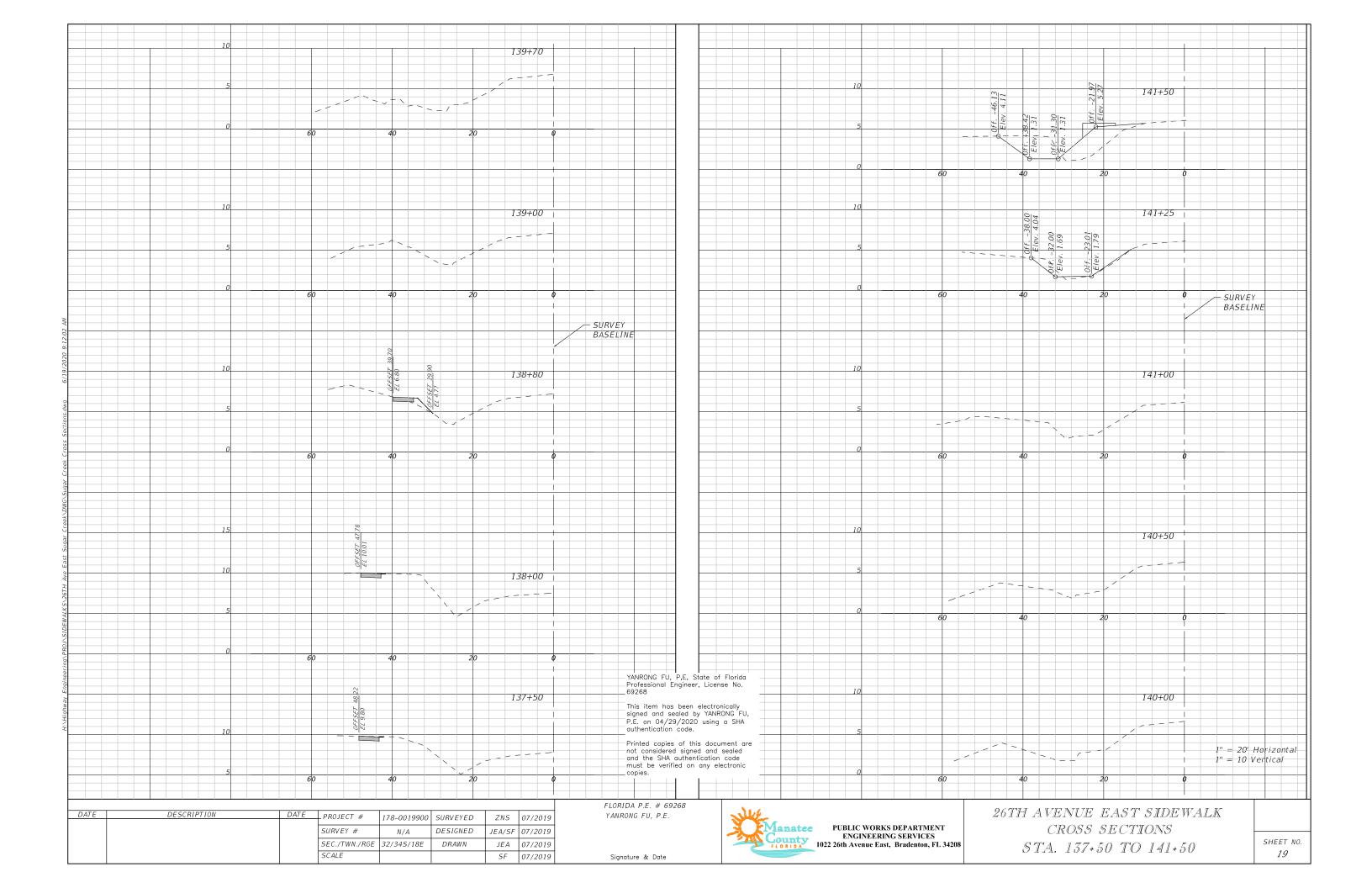


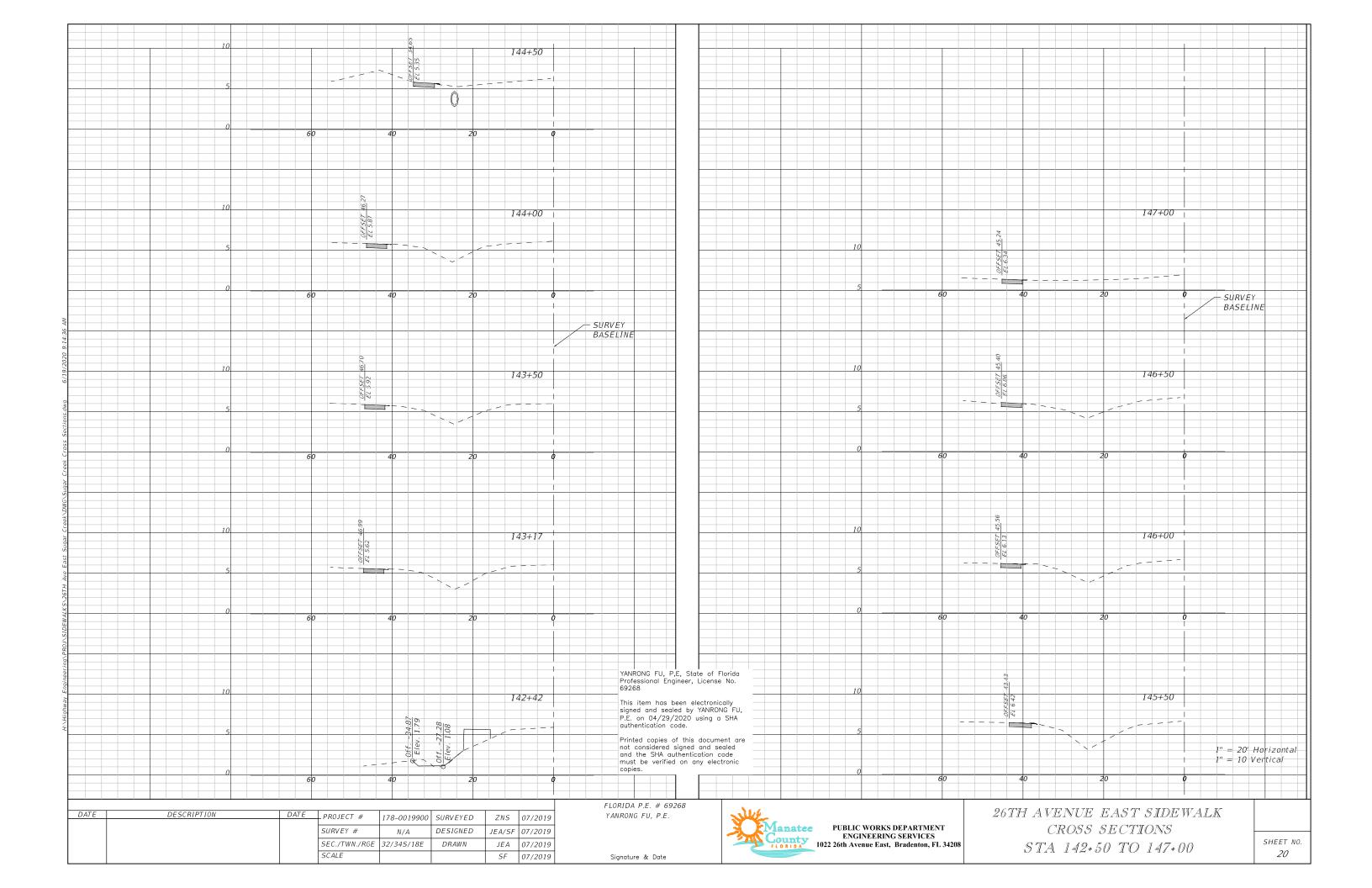


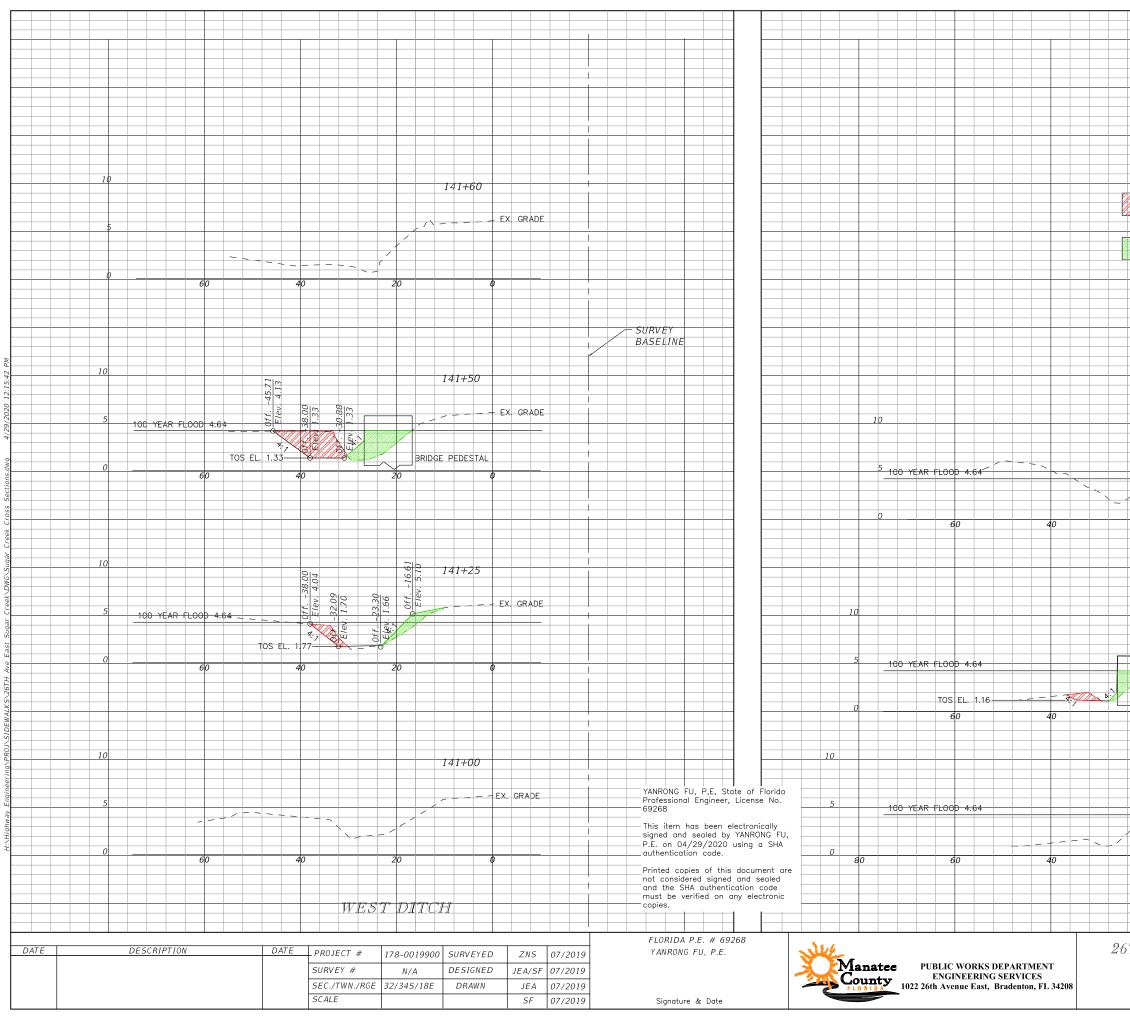




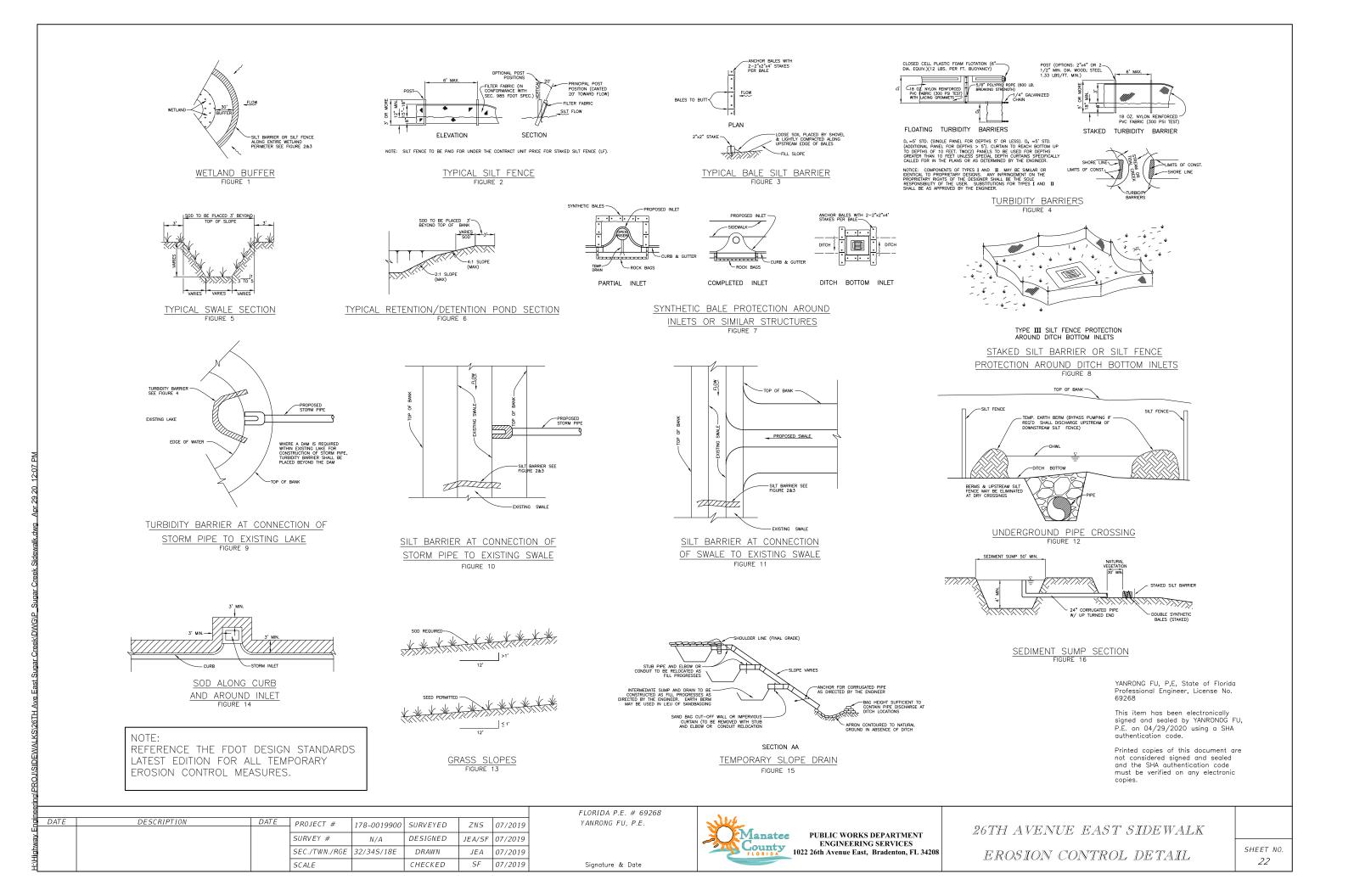


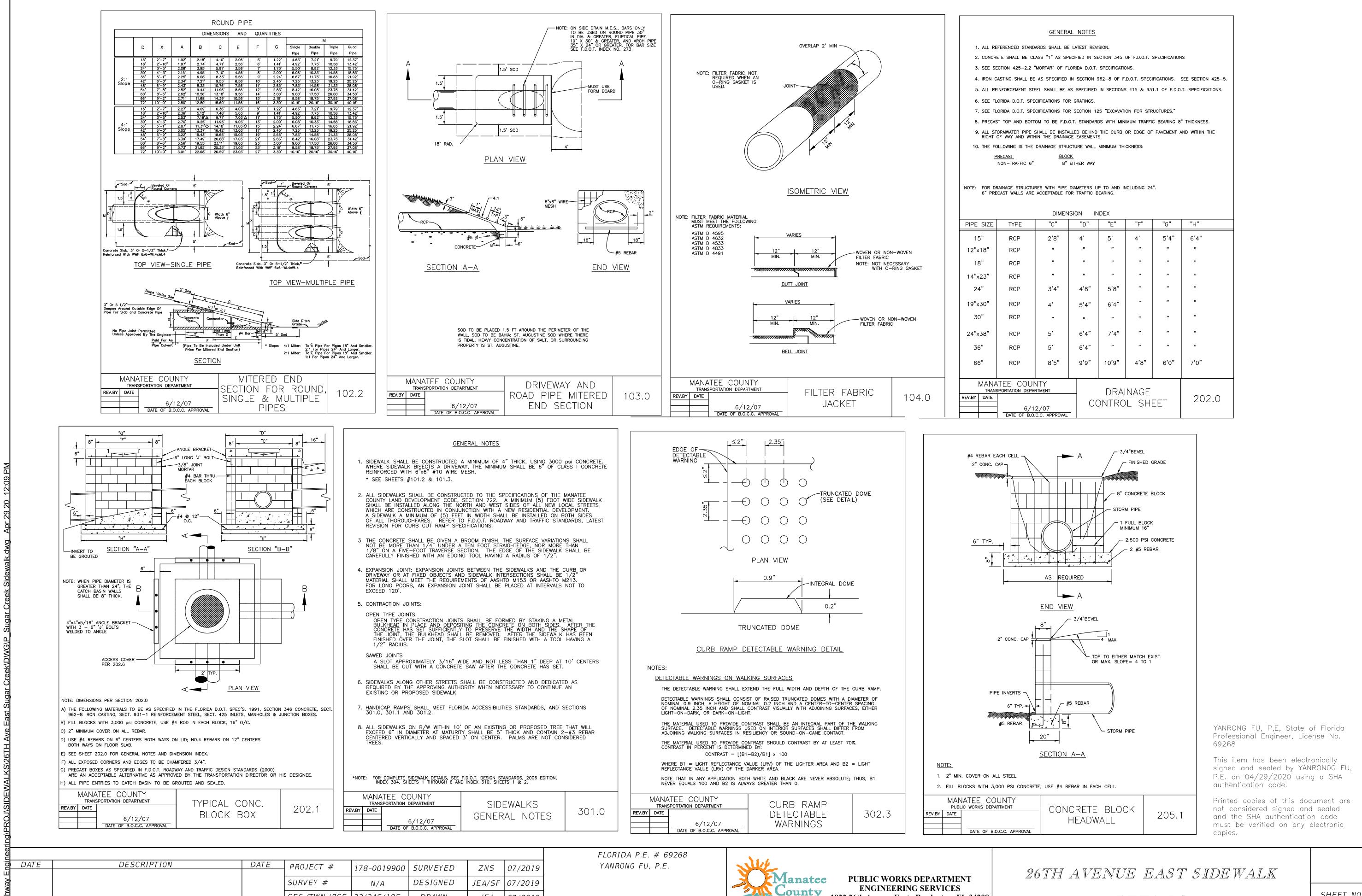






			1														-	_
																		_
											1							
																		_
						-												_
																		-
											1							-
																		_
																		-
////	////	////		-v	~ ~ `	. TI	~~	10	· + \									
				EX	CAV	AII			(1)									_
						<u> </u>					1							-
				FM	BAN	ЛКМ	FNT	(F	11)		1							
									/									
																		_
											\vdash					┢──┤		-
											\vdash							_
								~	0.75	v								—
							\angle	- 50	RVE									
								ЪA	SEL	INE								
					i	í –					\vdash							_
																		-
				142	+60													-
						EX.	GRA	DE –										_
			-															
	1																	_
											L							_
2	0					0												-
	-																	
											1							
																		_
			14	2+4	2	—												_
				_ , ,														-
			_			EX.	GRA	DE										
		-	-					-								┢──┤		-
	- 1							_										_
1		BR	IDGE	PED	ESTA													
\sim																		
->	0					0					\vdash							-
2						[_
		1	42+	-36														—
						EX.	GRA	DE			\vdash							_
	E.	_																-
2																		
,																		
											\vdash							_
2	0			-		0		<u> </u>										-
	Ľ																	
													!" =	20'	Но	rizo	ntal	
H.	A.S	\overline{T}	DT	TC	T-T						\vdash		" =	10	Ver	tica		-
AN L	лU	л ,		<u>n</u> C	лл													
	π			77 77	<u> </u>	<u> </u>	0-	~ ~	777		77 4	7 7	~					
11.	1 A.	V_{I}	ĽΛ	(UI	5 1	$\mathbb{Z}A$	51	S	1L	Ľ	WA.	Lŀ	λ.					
	10	0 7	VE	AT) 7	97 Γ	\sim	n i	יורד	A 77	N 7							
	10	U)	τĽ.	AK	í H	LC)()]	\mathcal{O}	Ľ	AL.	LΝ					curr	T	
		~	<i>م</i> (۲ ا	20	a .	2 17 2	an	م	N 74	۲						SHEE		<i>.</i> .
		- (RO	135	S S	11/	1.1	Л	vr₩,°	>					1	- 2	21	





Signature & Date

SEC./TWN./RGE 32/345/18E

SCALE

DRAWN

CHECKED

JEA

SF

07/2019

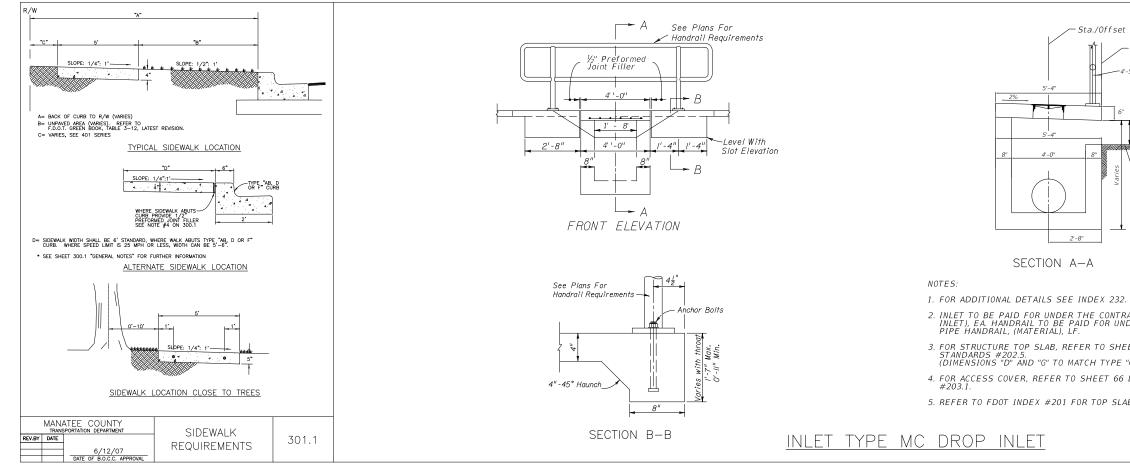
07/2019

1022 26th Avenue East, Bradenton, FL 34208

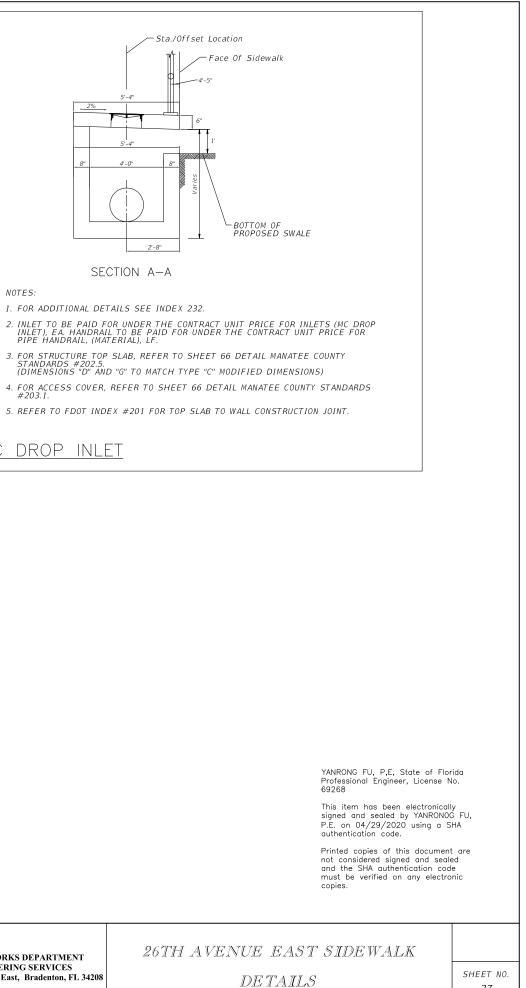
FLORIDA

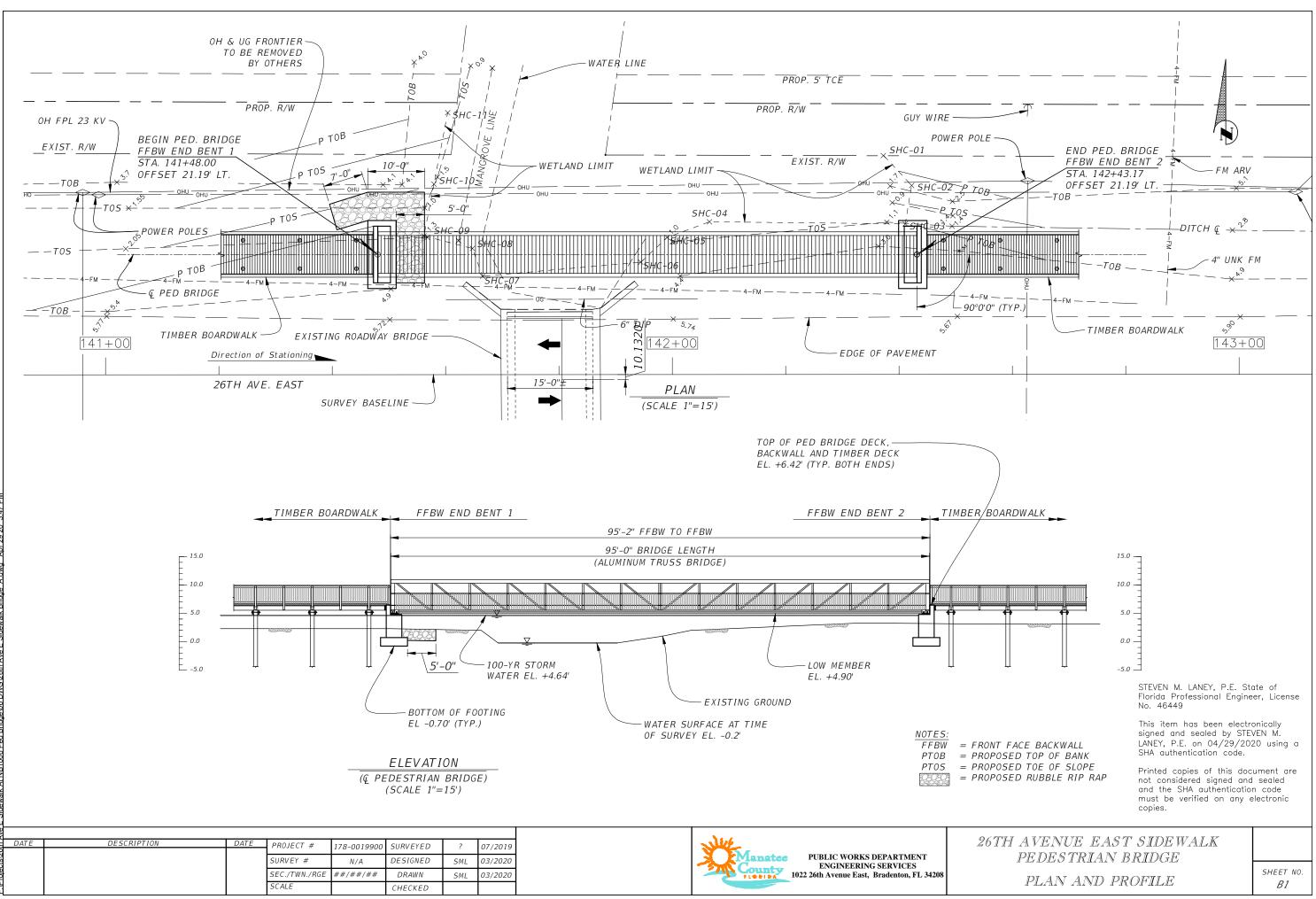
USE #4 REBAR IN EACH CELL.		authentication code.					
CONCRETE BLOCK HEADWALL	205.1	Printed copies of this document are not considered signed and sealed and the SHA authentication code must be verified on any electronic copies.					
TH AVENUE EAST SIDEWALK							
DE T	TAILS		sheet no. <i>26</i>				

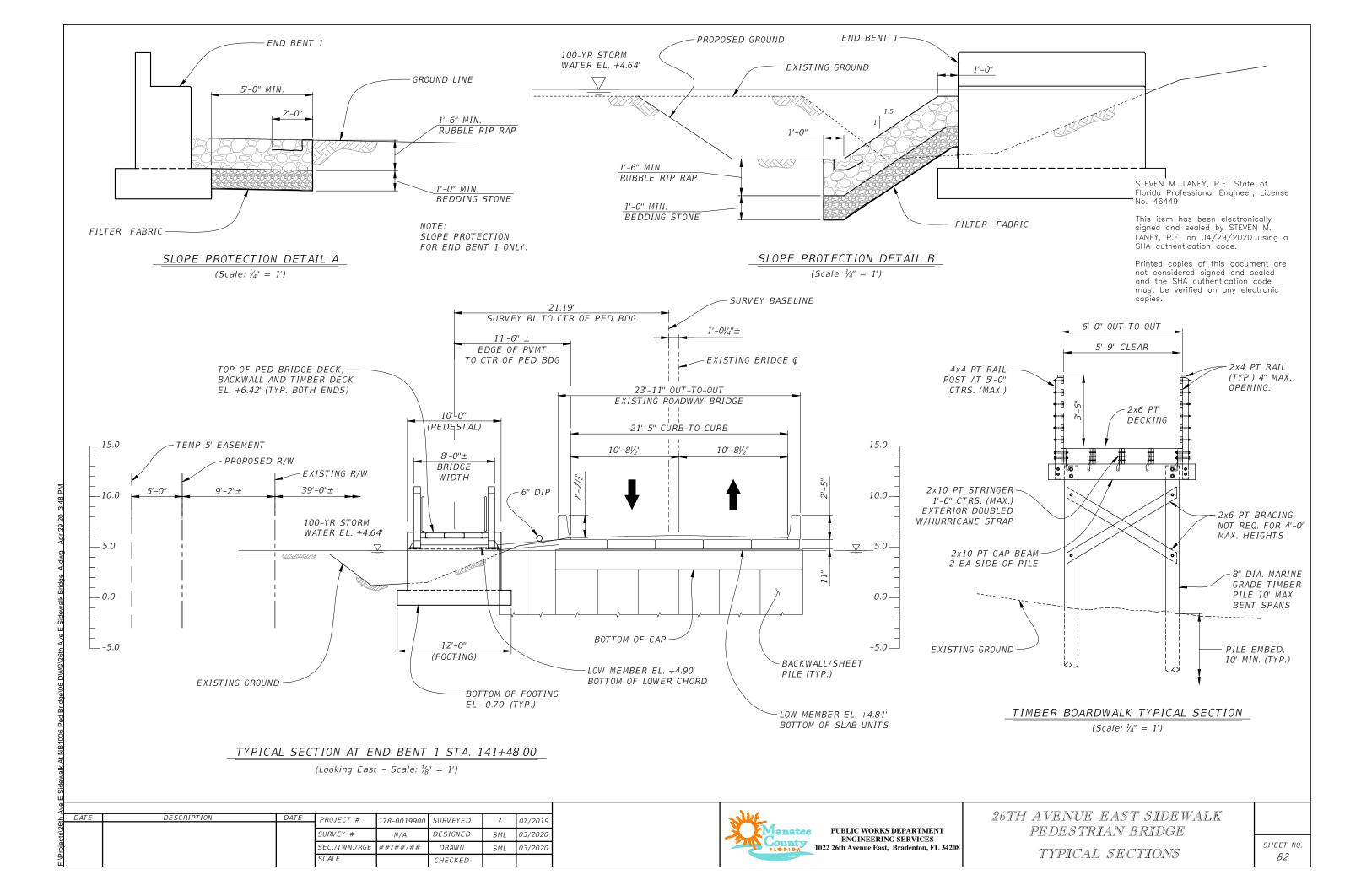
"C"	"D"	"E"	"F"	"G"	"H"
2'8"	4'	5'	4'	5'4"	6'4"
99	"	"	"	"	"
"	"	>>	"	"	27
"	"	"	"	"	22
3'4"	4'8"	5'8"	"	33	"
4'	5'4"	6'4"	"	**	33
"	33	22	**	**	33
5'	6'4"	7'4"	**	**	33
5'	6'4"	"	**	"	"
8'5"	9'9"	10'9"	4'8"	6'0"	7'0"
TY ment		DRAI			
			DL SHI	EET	202.0



5											
000									FLORIDA P.E. # 69268		
00	DATE	DESCRIPTION	DATE	PROJECT #	178-0019900	SURVEYED	ZNS	07/2019	YANRONG FU, P.E.		
Ц	1										
11014	5			SURVEY #	N/A	DESIGNED	JEA/SF	07/2019		Manatee	PUBLIC WORKS DEPARTMENT ENGINEERING SERVICES
doil	2			SEC./TWN./RGE	32/34S/18E	DRAWN	JEA	07/2019		County 1	022 26th Avenue East, Bradenton, FL 34208
E E				SCALE		CHECKED	SF	07/2019	Signature & Date		







GENERAL CONDITIONS 33 CFR PART 320-330

1. The time limit for completing the work authorized ends on March 18. 2022.

2. You must maintain the activity authorized by this permit in good condition and in conformance with the terms and conditions of this permit. You are not relieved of this requirement if you abandon the permitted activity, although you may make a good faith transfer to a third party in compliance with General Condition 4 below. Should you wish to cease to maintain the authorized activity or should you desire to abandon it without a good faith transfer, you must obtain a modification of this permit from this office, which may require restoration of the area.

3. If you discover any previously unknown historic or archeological remains while accomplishing the activity authorized by this permit, you must immediately notify this office of what you have found. We will initiate the Federal and state coordination required to determine if the remains warrant a recovery effort of if the site is eligible for listing in the National Register of Historic Places.

4. If you sell the property associated with this permit you must obtain the signature of the new owner in the space provided and forward a copy of the permit to this office to validate the transfer of this authorization.

5. If a conditioned water quality certification has been issued for your project, you must comply with the conditions specified in the certification as special conditions to this permit. For your convenience, a copy of the certification is attached if it contains such conditions.

6. You must allow a representative from this office to inspect the authorized activity at any time deemed necessary to ensure that it is being or has been accomplished in accordance with the terms and conditions of your permit.

DEPARTMENT OF THE ARMY PERMIT TRANSFER REQUEST

PERMIT NUMBER: SAJ-2019-03604 (NW/PTR)

When the structures or work authorized by this permit are still in existence at the time the property is transferred, the terms and conditions of this permit will continue to be binding on the new owner(s) of the property. <u>Although the construction period for works authorized by Department of the Army permits is finite, the permit itself, with its limitations, does not expire.</u>

To validate the transfer of this permit and the associated responsibilities associated with compliance with its terms and conditions, have the transferee sign and date below and mail to the U.S. Army Corps of Engineers, Enforcement Section, Post Office Box 4970, Jacksonville, FL 32232-0019 or electronic mail at saj-rd-enforcement@usace.army.mil.

(TRANSFEREE-SIGNATURE)	(SUBDIVISION)
(DATE)	(LOT) (BLOCK)
(NAME-PRINTED)	(STREET ADDRESS)
(MAILING ADDRESS)	
(CITY, STATE,	

COMMENCEMENT NOTIFICATION

Within ten (10) days of initiating the authorized work, submit this form via electronic mail to saj-rd-enforcement@usace.army.mil (preferred, not to exceed 15 MB) <u>or</u> by standard mail to U.S. Army Corps of Engineers, Enforcement Section, P.O. Box 4970, Jacksonville, FL 32232-0019.

- 1. Department of the Army Permit Number: SAJ-2019-03604 (NW-PTR)
- 2. Permittee Information:

art Date:
dule Inspection:

Signature of Permittee

Printed Name of Permittee

Date

AS-BUILT CERTIFICATION BY PROFESSIONAL ENGINEER

Within sixty (60) days of completion of the authorized work, submit this form and one set of asbuilt engineering drawings via electronic mail to <u>saj-rd-enforcement@usace.army.mil</u> (preferred, but not to exceed 15 MB) <u>or</u> by standard mail to U.S. Army Corps of Engineers, Enforcement Section, P.O. Box 4970, Jacksonville, FL 32232-0019. If you have questions regarding this requirement, please contact the Enforcement Branch at 904-232-3131.

1. Department of the Army Permit Number: SAJ- 2019 - 03604 (NW-PTR)

2. Permittee Informati	on:
Name:	
Address:	

3. Project Site Identification (physical location/address):

4. As-Built Certification: I hereby certify that the authorized work, including any mitigation required by Special Conditions to the permit, has been accomplished in accordance with the Department of the Army permit with any deviations noted below. This determination is based upon on-site observation, scheduled and conducted by me or by a project representative under my direct supervision. I have enclosed one set of as-built engineering drawings.

Signature of Engineer	Name (<i>Please type</i>)	
(FL, PR, or VI) Reg. Number	Company Name	
City	State	ZIP
(Affix Seal)		

Date	Telephone Number	
Date Work Started:	Date Work Completed:	
Identify any deviations from the approved additional pages if necessary):	I permit drawings and/or special conditions (attach	

STANDARD MANATEE CONDITIONS FOR IN-WATER WORK

2011

The permittee shall comply with the following conditions intended to protect manatees from direct project effects:

- a. All personnel associated with the project shall be instructed about the presence of manatees and manatee speed zones, and the need to avoid collisions with and injury to manatees. The permittee shall advise all construction personnel that there are civil and criminal penalties for harming, harassing, or killing manatees which are protected under the Marine Mammal Protection Act, the Endangered Species Act, and the Florida Manatee Sanctuary Act.
- b. All vessels associated with the construction project shall operate at "Idle Speed/No Wake" at all times while in the immediate area and while in water where the draft of the vessel provides less than a four-foot clearance from the bottom. All vessels will follow routes of deep water whenever possible.
- c. Siltation or turbidity barriers shall be made of material in which manatees cannot become entangled, shall be properly secured, and shall be regularly monitored to avoid manatee entanglement or entrapment. Barriers must not impede manatee movement.
- d. All on-site project personnel are responsible for observing water-related activities for the presence of manatee(s). All in-water operations, including vessels, must be shutdown if a manatee(s) comes within 50 feet of the operation. Activities will not resume until the manatee(s) has moved beyond the 50-foot radius of the project operation, or until 30 minutes elapses if the manatee(s) has not reappeared within 50 feet of the operation. Animals must not be herded away or harassed into leaving.
- e. Any collision with or injury to a manatee shall be reported immediately to the Florida Fish and Wildlife Conservation Commission (FWC) Hotline at 1-888-404-3922. Collision and/or injury should also be reported to the U.S. Fish and Wildlife Service in Jacksonville (1-904-731-3336) for north Florida or Vero Beach (1-772-562-3909) for south Florida, and to FWC at ImperiledSpecies@myFWC.com
- f. Temporary signs concerning manatees shall be posted prior to and during all in-water project activities. All signs are to be removed by the permittee upon completion of the project. Temporary signs that have already been approved for this use by the FWC must be used. One sign which reads *Caution: Boaters* must be posted. A second sign measuring at least 8 ½" by 11" explaining the requirements for "Idle Speed/No Wake" and the shut down of in-water operations must be posted in a location prominently visible to all personnel engaged in water-related activities. These signs can be viewed at MyFWC.com/manatee. Questions concerning these signs can be sent to the email address listed above.

CAUTION: MANATEE HABITAT

All project vessels

IDLE SPEED / NO WAKE

When a manatee is within 50 feet of work all in-water activities must

SHUT DOWN

Report any collision with or injury to a manatee:



Wildlife Alert: 1-888-404-FWCC(3922)

cell *FWC or #FWC