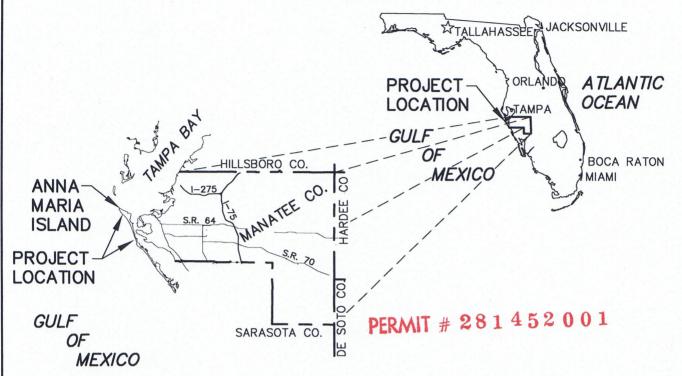
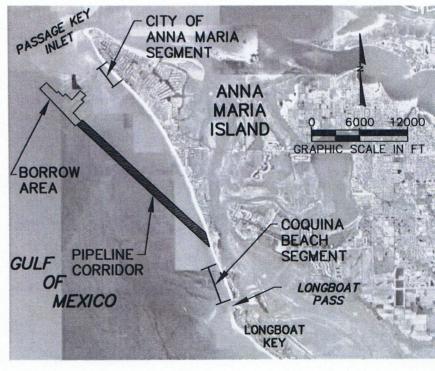
ANNA MARIA ISLAND BEACH NOURISHMENT PROJECT MANATEE COUNTY, FLORIDA





NO.	TITLE
1	COVER SHEET
2-5	PLAN VIEWS
6-11	FILL PROFILES
12-13	2008 BORROW AREA
14-16	2008 BORROW AREA CROSS SECTIONS
17	PIPELINE CORRIDOR DETAIL
18	PIPELINE CORRIDOR PLAN VIEW
19	GEOTEXTILE TUBE CROSS— SECTION



DATE | BY |

GPE

BEACH NOURISHMENT PROJECT

ANNA MARIA ISLAND

DATE:

4/12/07

BY: JRC

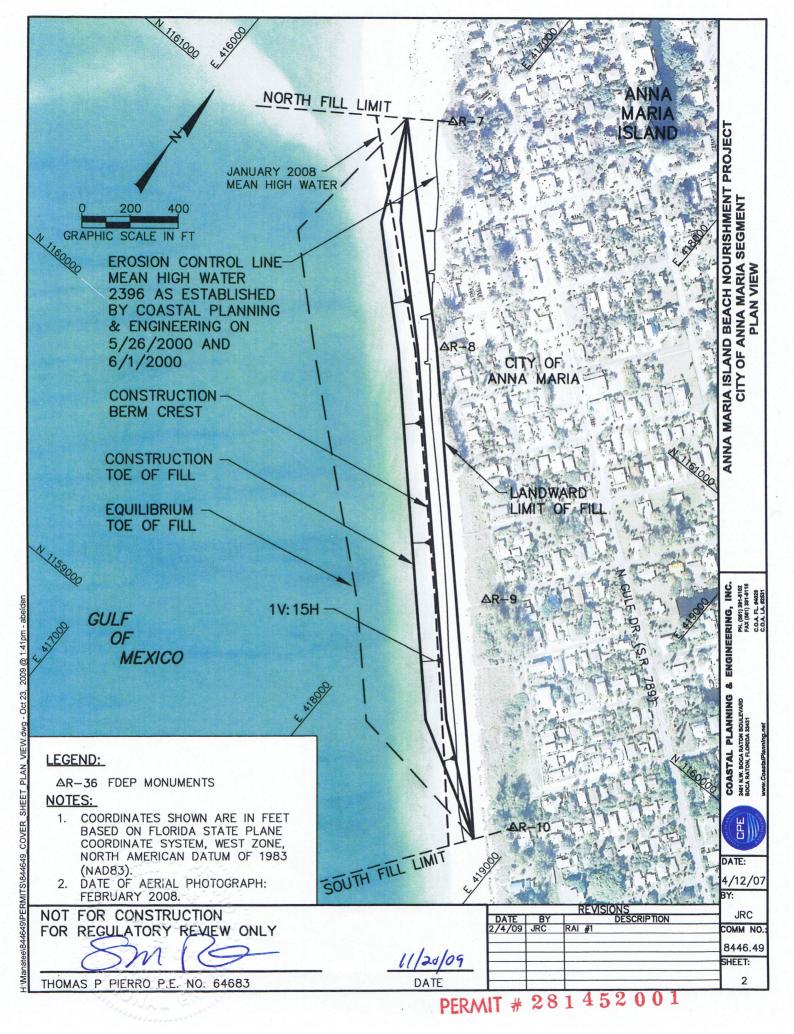
NOT FOR CONSTRUCTION FOR REGULATORY REVIEW ONLY

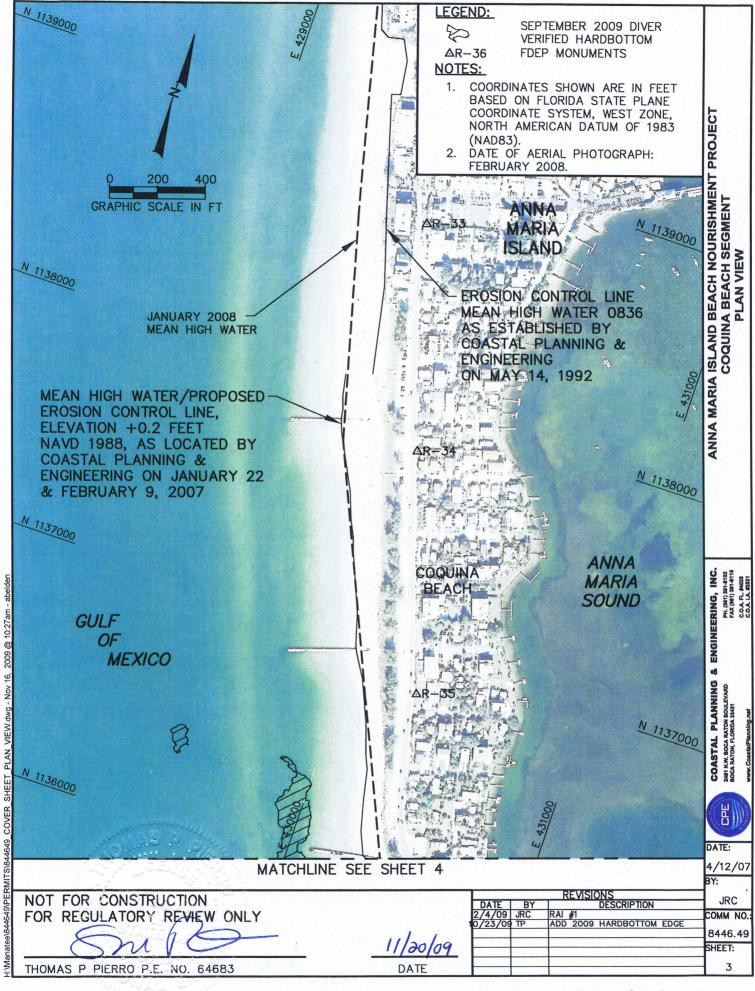
THOMAS P PIERRO P.E. NO. 64683

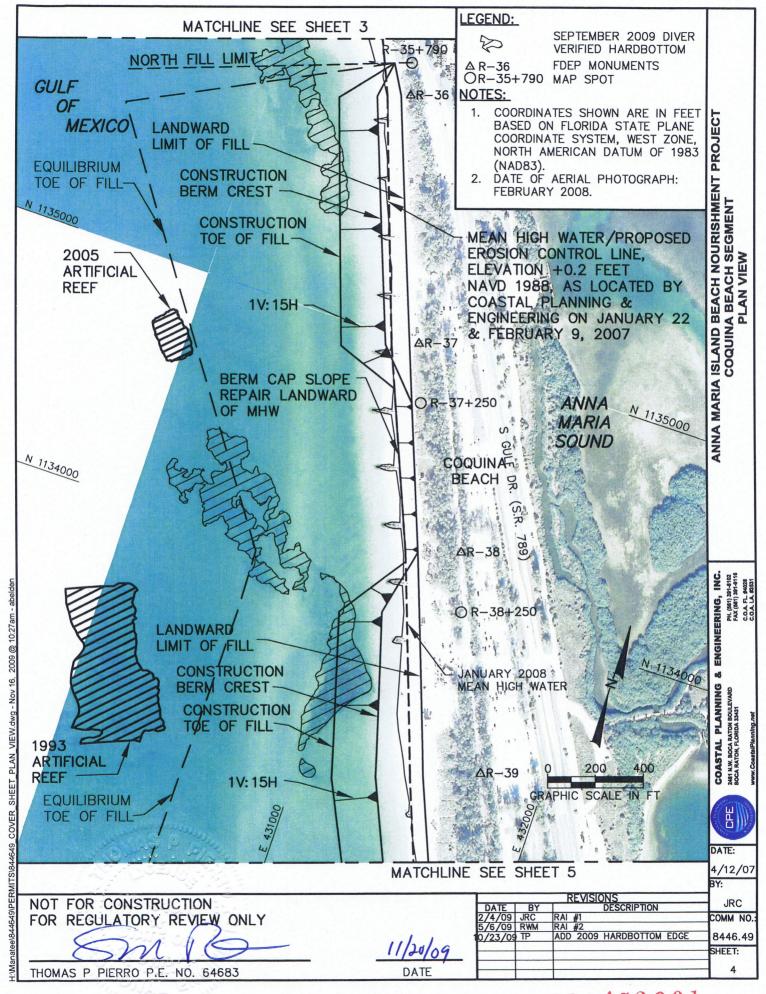
11/20/09 DATE

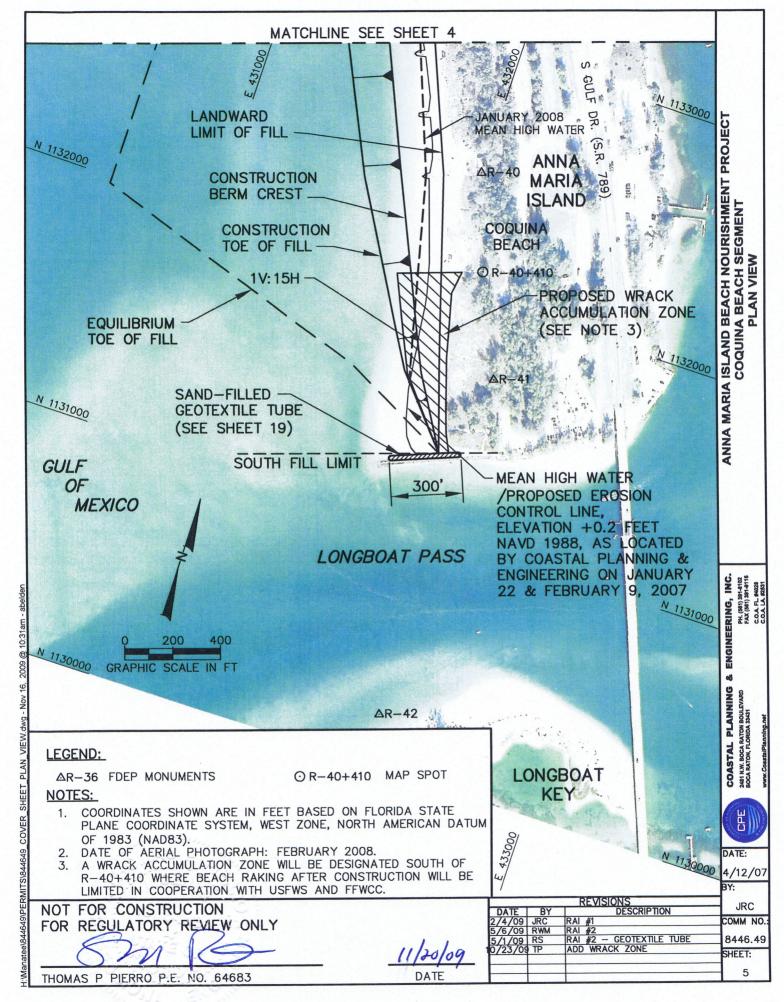
1/4/09	JRC	RAI #1	COMM NO.:
1/4/09 5/1/09	RS	RAI #2 — GEOTEXTILE TUBE	
			8446.49
			SHEET:
			1

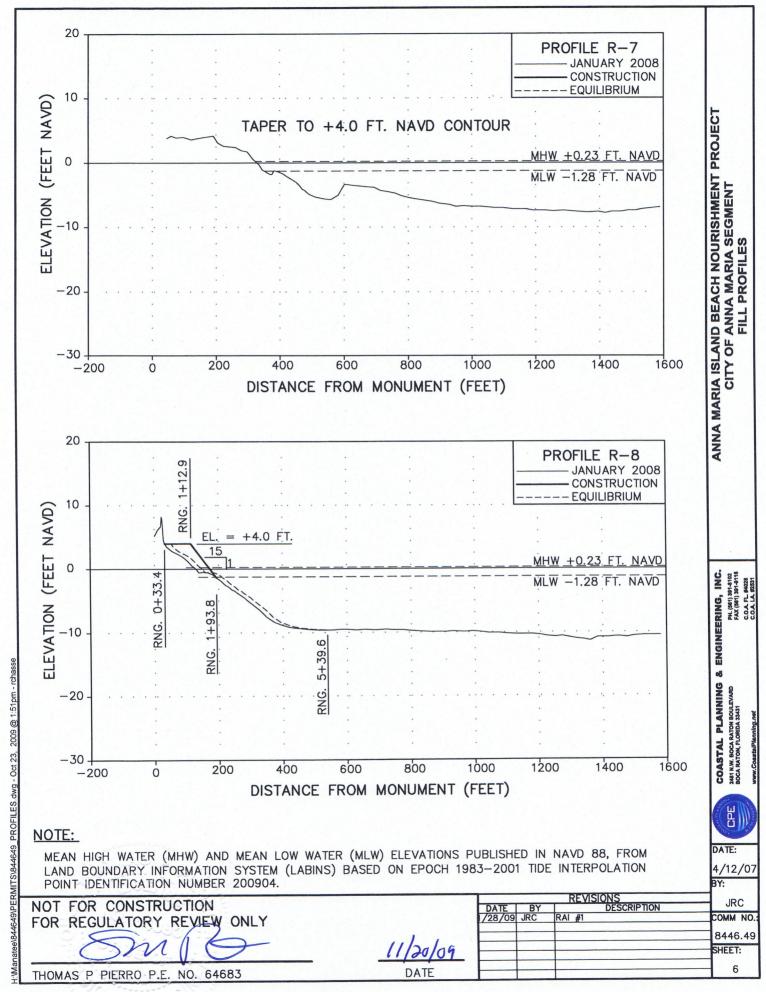
:Wanatee\844649\PERMITS\844649 COVER SHEET PLAN VIEW.dwg - Nov 16, 2009 @ 10:26am - abelde

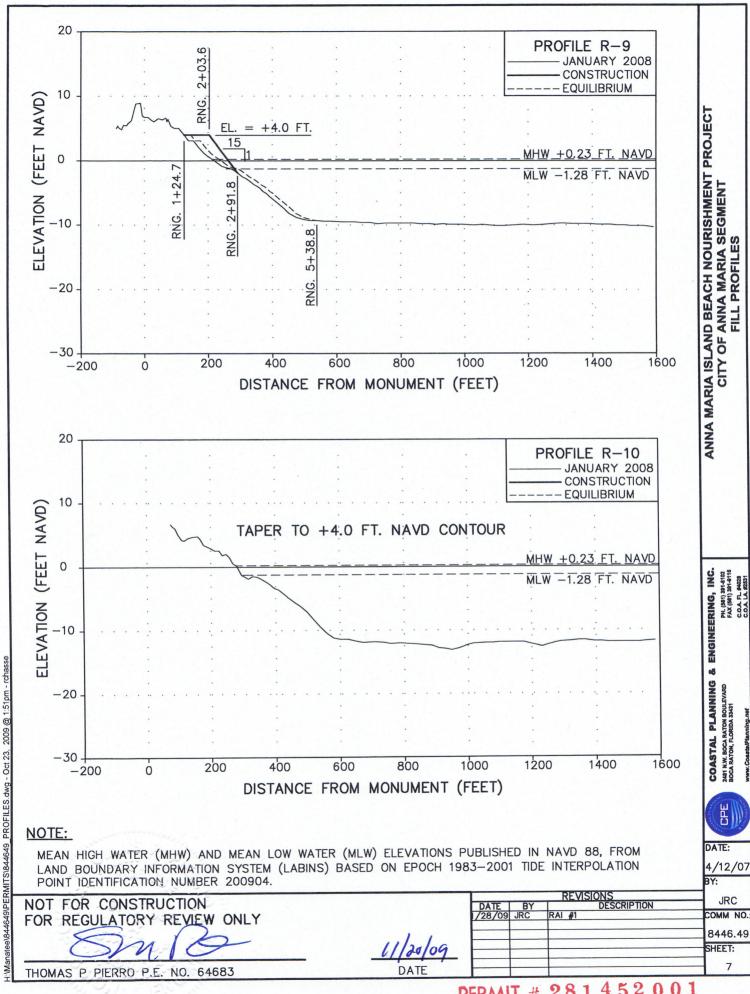




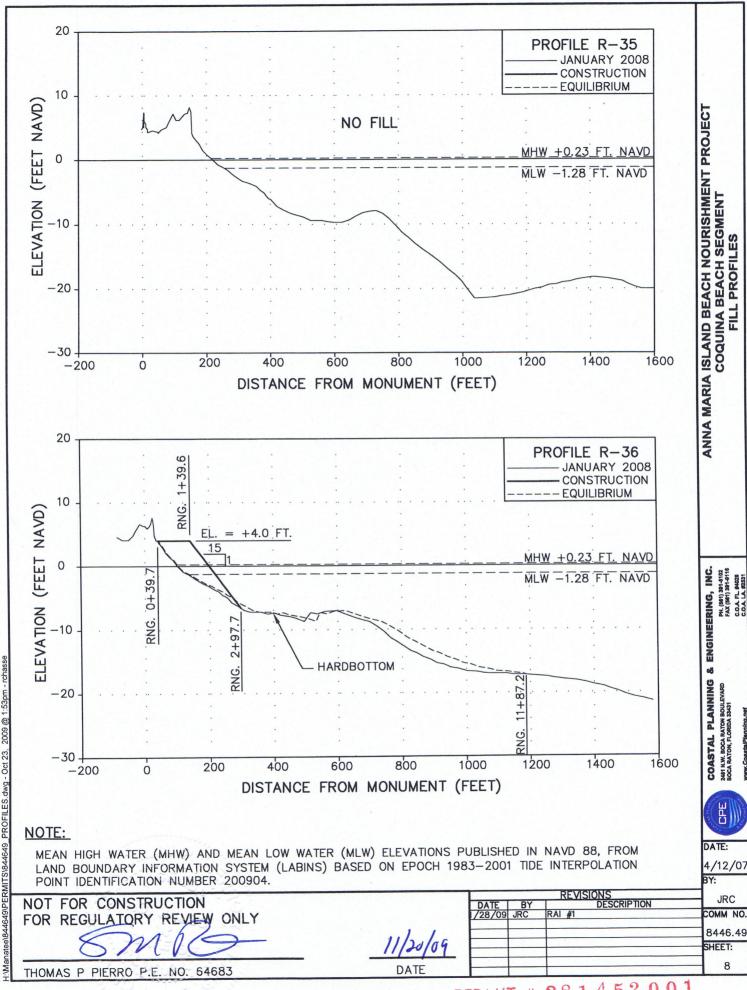




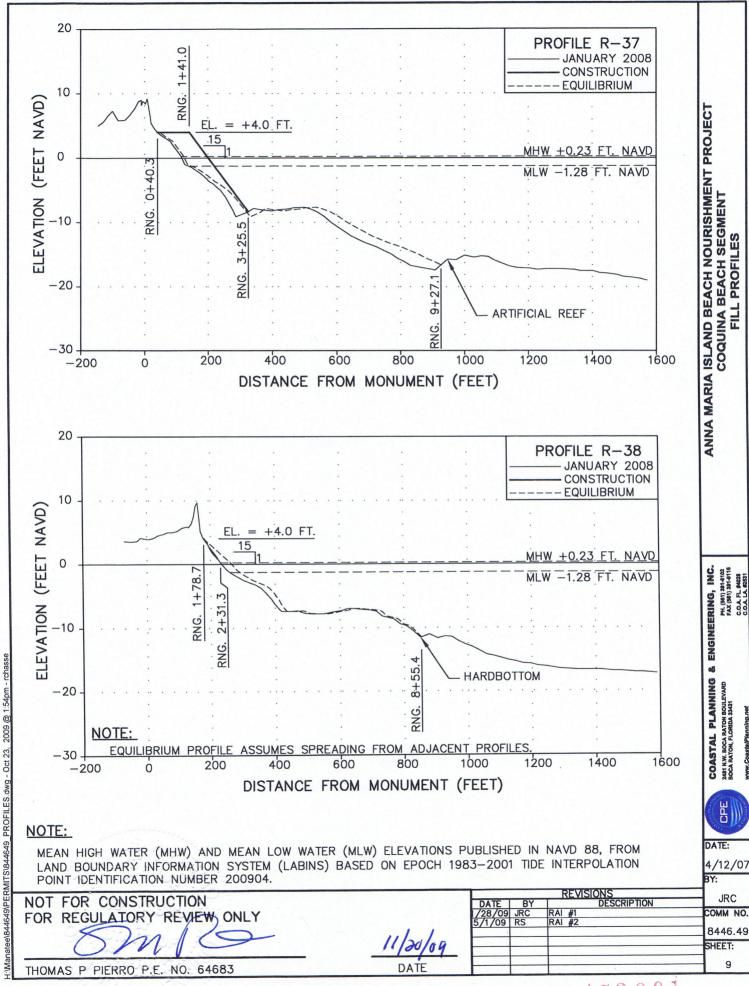


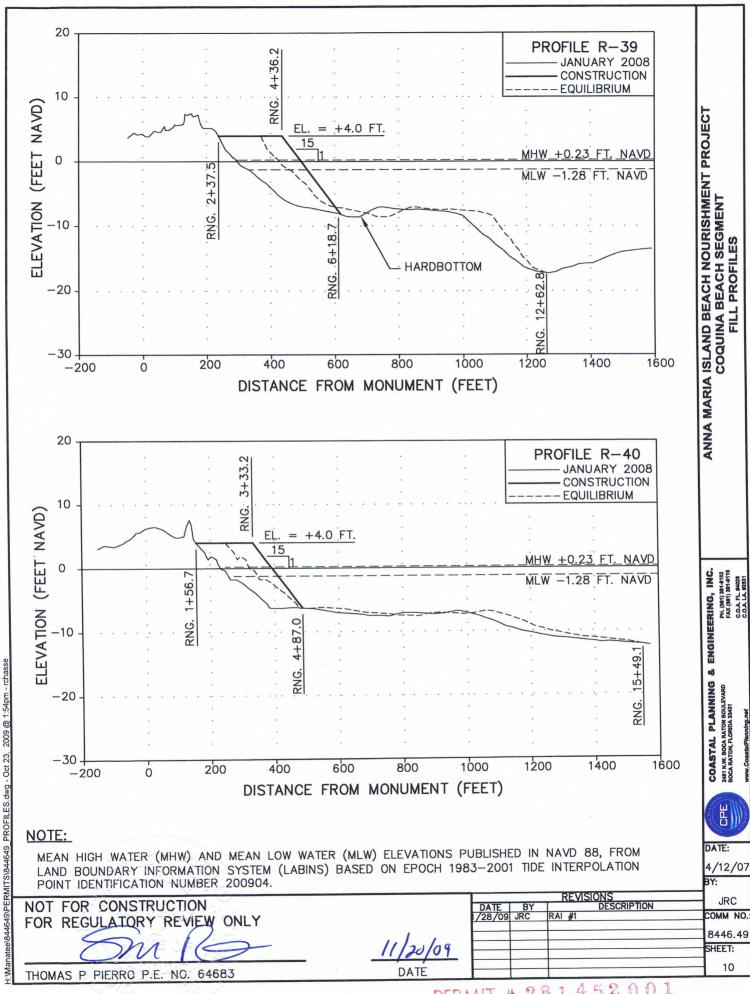


PERMIT # 281452001

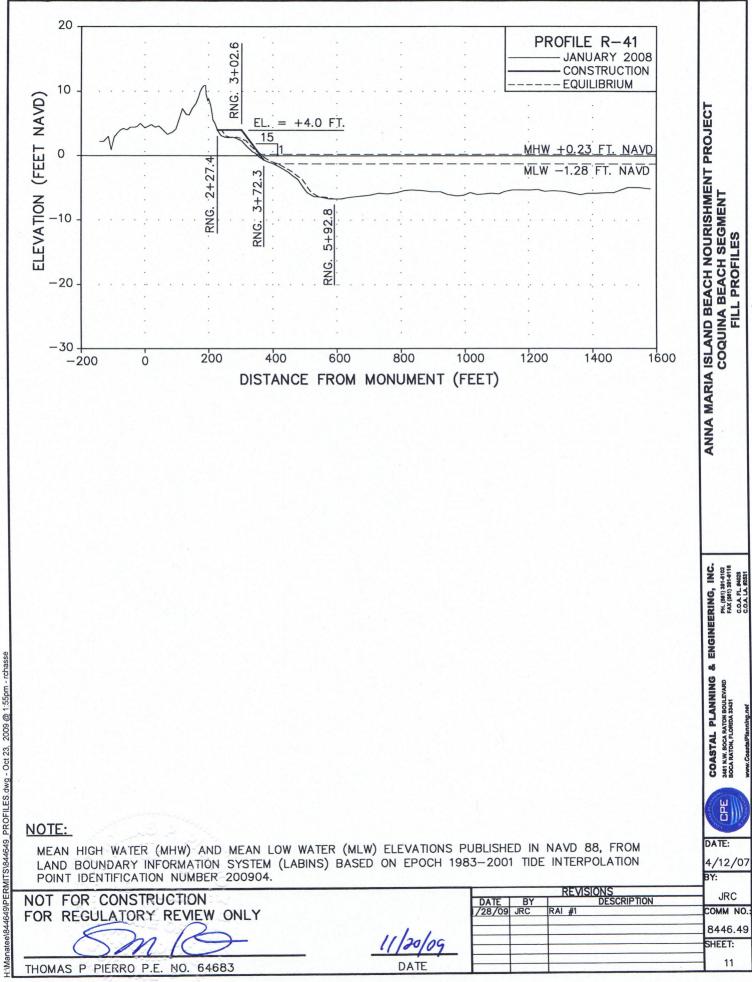


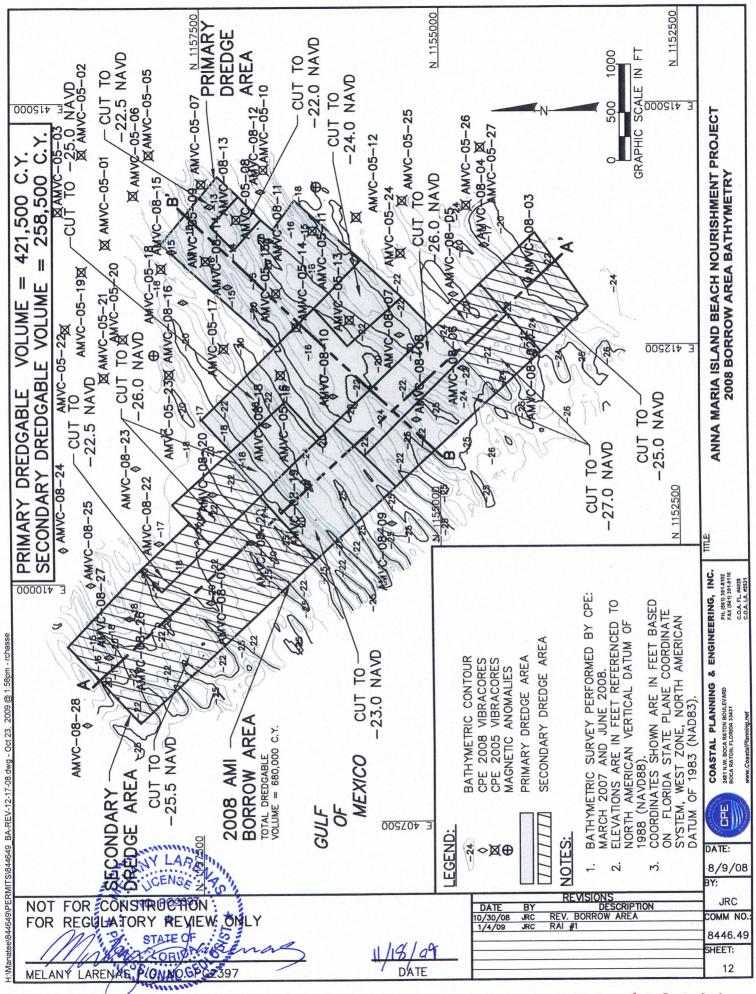
PERMIT # 281452001

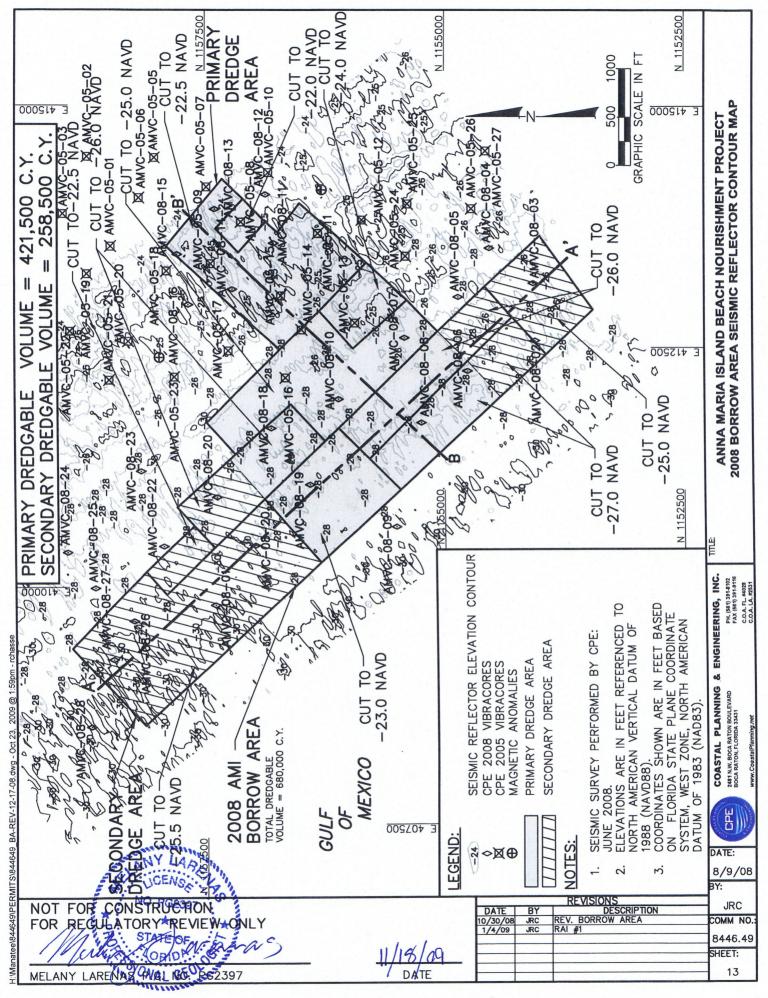


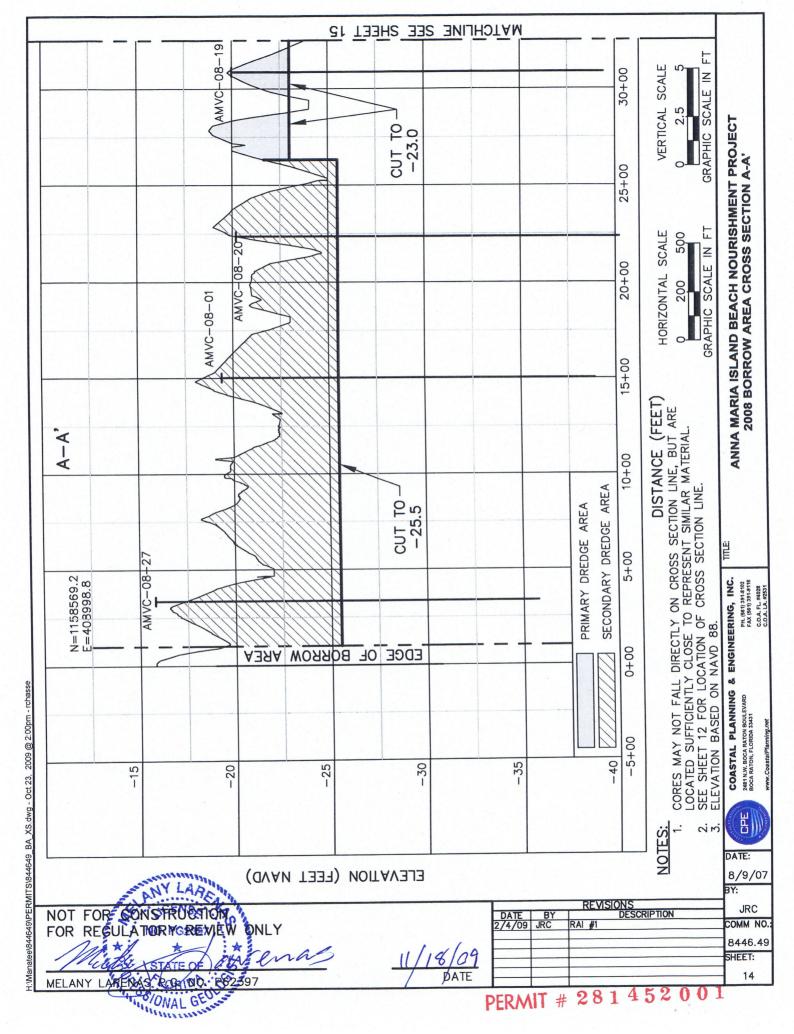


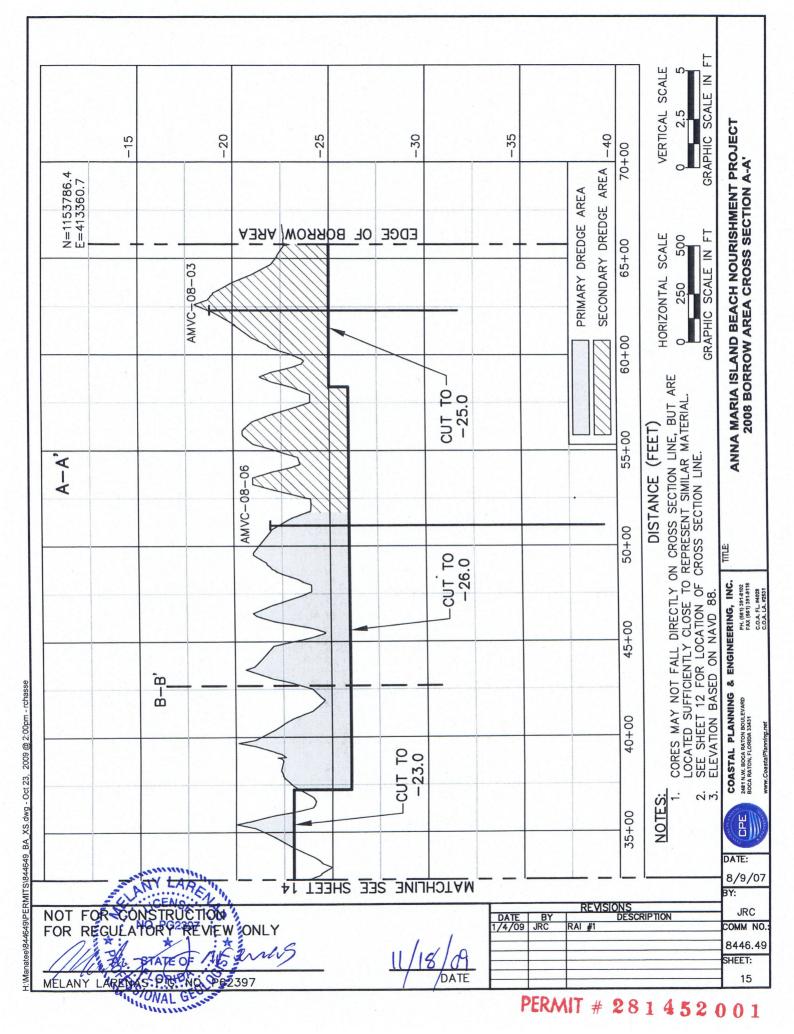
PERMIT # 28145 2

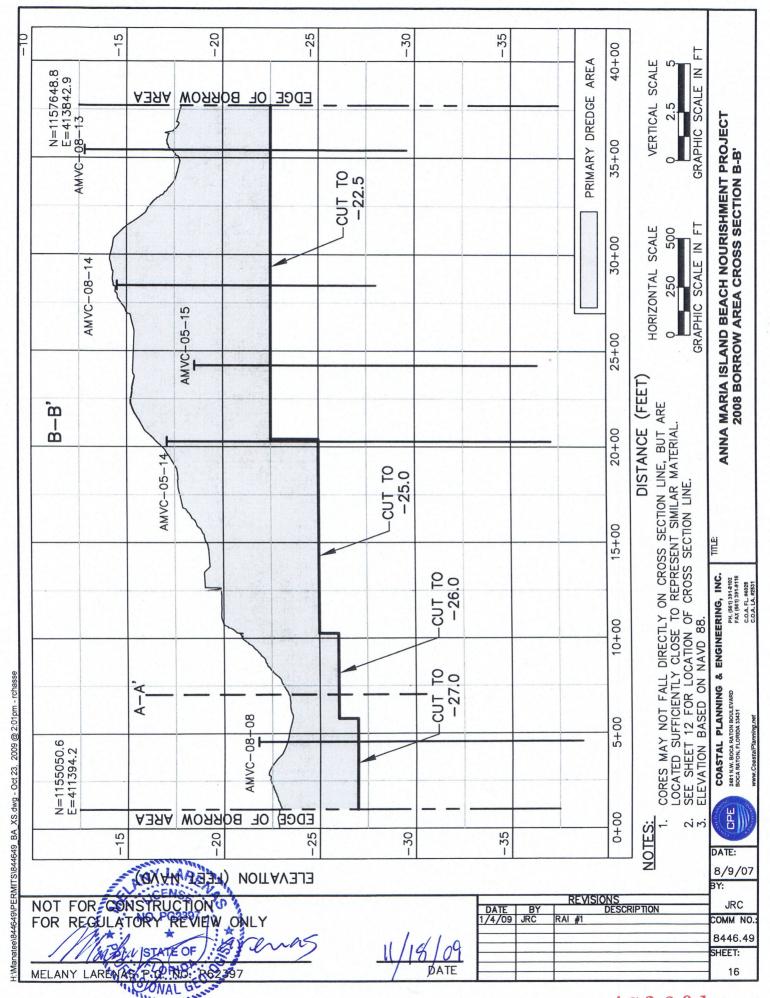


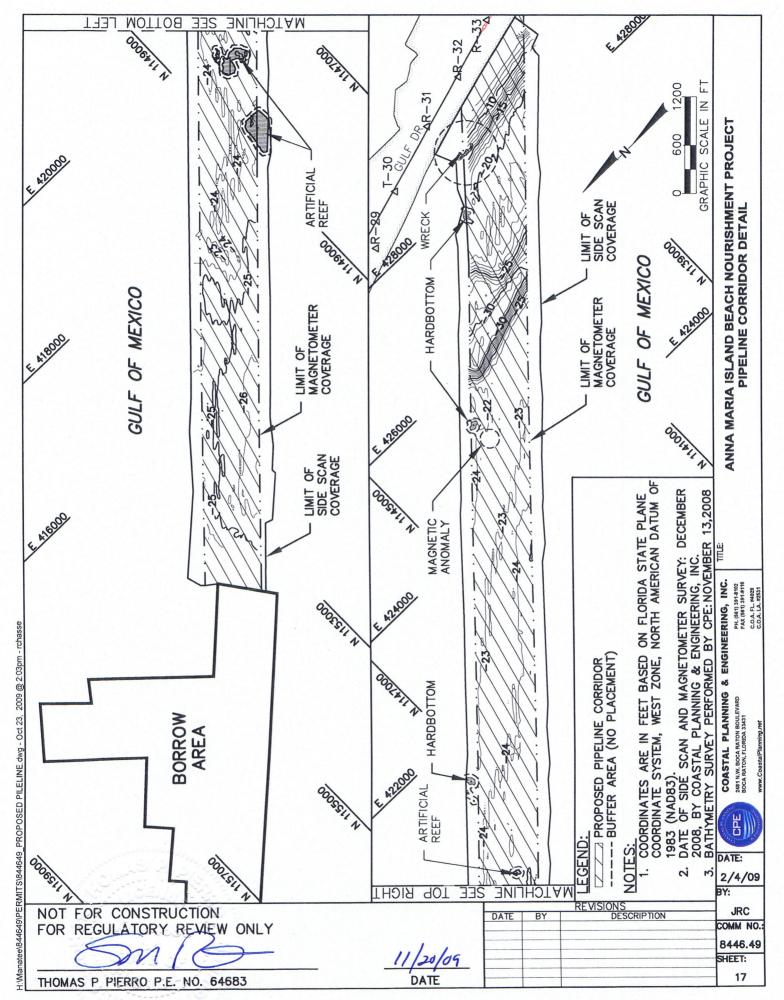


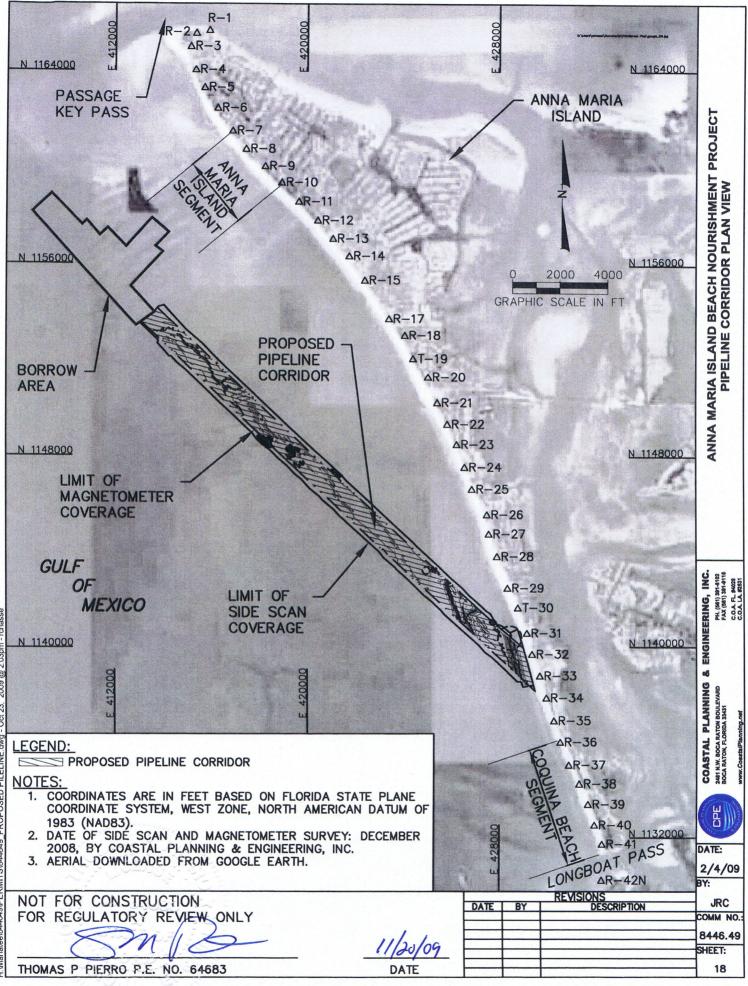


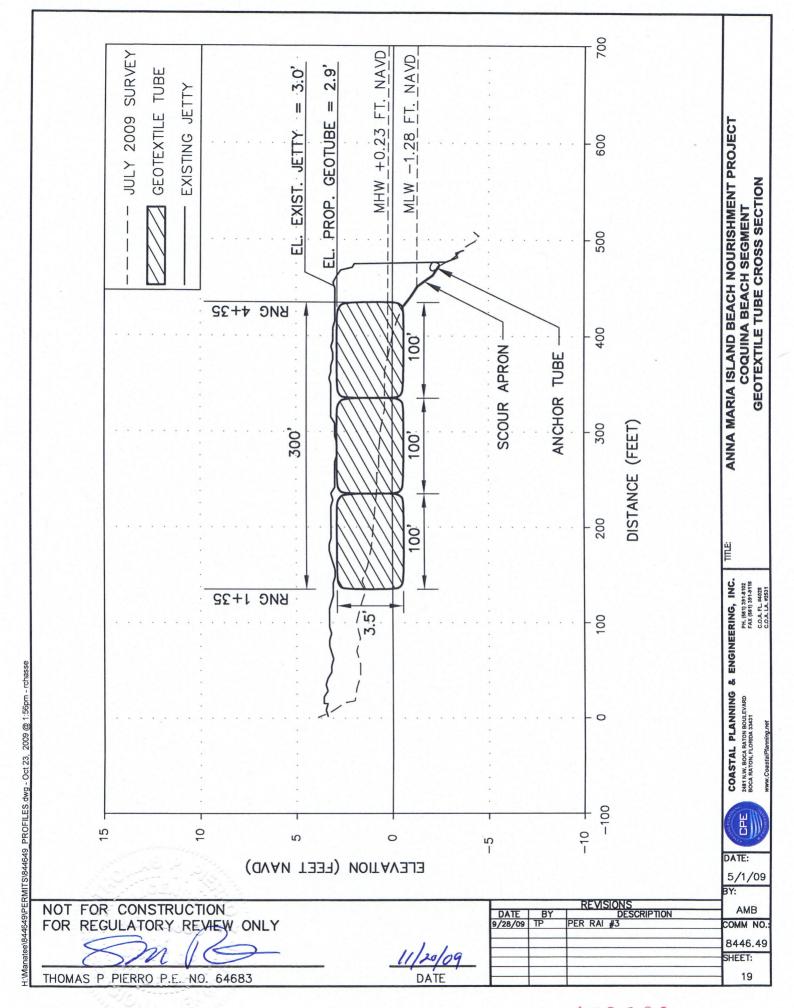














Florida Department of Environmental Protection

Marjory Stoneman Douglas Building 3900 Commonwealth Boulevard Tallahassee, Florida 32399-3000 Charlie Crist Governor

Jeff Kottkamp Lt. Governor

Michael W. Sole Secretary

In the matter of a Petition for Variance by:

GRANTEE:

Manatee County 415 10th Street West Bradenton, FL 34205

c/o

Rick Spadoni

Coastal Planning and Engineering, Inc.

2481 Boca Raton Blvd. Boca Raton, FL 33431 **PROJECT INFORMATION:** Variance No. 0281452-002-BV

Date of Issue: July 23, 2010

Expiration Date: Same as expiration date of Permit No. 0281452-001-JC

County: Manatee

Project: City of Anna Maria and Coquina Beach

Nourishment

FINAL ORDER BY THE DEPARTMENT:

On February 11, 2009, the Department received from Manatee County a Petition for Variance, pursuant to Section 403.201(1), Florida Statutes (F.S.), and Section 62-110.104, Florida Administrative Code (F.A.C.). The Petitioner requested relief from Rule 62-4.244(5)(c), F.A.C., to establish a temporary mixing zone greater than 150 meters within an area of Class III Waters of the Gulf of Mexico. The grantee shall not exceed the water quality standard of 29 Nephelometric Turbidity Units (NTUs) above background at the edge of the expanded mixing zone, which measures 300 meters offshore and 1000 meters down-current from the point of discharge into the Gulf of Mexico at the beach placement site. This temporary variance shall only be valid during the construction activities authorized in Permit No. 0281452-001-JC and shall expire when the permit expires on July 23, 2015, unless the permit is modified to grant a time extension.

The associated joint coastal permit (Permit No. 0281452-001-JC) is to nourish 3,000 feet of shoreline in the City of Anna Maria, and restore 5,075 feet of shoreline at the Coquina Beach segment, both located on Anna Maria Island. Approximately 194,000 cubic yards of beach quality sand will be utilized to construct the two segments. There will be a 600-foot gap in the Coquina Beach segment, where fill will only be mechanically placed above the Mean High Water Line. The berm elevation for the project will be +4.0 feet NAVD, with a beach slope of 1:15 (vertical:horizontal) from the seaward edge of the berm to the slope intercept with the seabed. The construction berm crest will include the 75-foot design berm width, plus an average of 70 additional feet of berm width for advanced nourishment. A geotube assemblage comprised

Final Order for Variance Variance No. 0281452-002-BV Permit No. 0281452-001-JC Page 2 of 4

of three sand-filled geotextile containers/tubes will be installed north of Longboat Pass (immediately north of the existing terminal groin/jetty) to limit sand from the Coquina Beach segment from passing through the existing jetty into Longboat Pass. The tube will be 100 feet in length with a crest elevation of +2.9 feet NAVD. The borrow area (for both segments of the project) will be the 2008 Anna Maria Island Borrow Area, located on the Passage Key Inlet ebb tidal shoal.

After reviewing the Petition for Variance, the Department staff concluded that it satisfied the requirements and criteria set forth in Section 403.201, F.S., and Rule 62-110, F.A.C.

The Consolidated Notice of Intent to Issue Joint Coastal Permit, Variance and Authorization to Use Sovereign Submerged Lands notified the Petitioner of the Department's proposed agency action and advised it of its right to a hearing pursuant to Sections 120.569 and 120.57, F.S. On **July 2, 2010**, notice was given in the Bradenton Herald newspaper and on July 2, 2010, notice was given in the Florida Administrative Weekly informing the public of the Department's intended action and offering an opportunity for hearing pursuant to Sections 120.569 and 120.57, F.S. A copy of the notice is attached as Exhibit A.

The Petitioner and interested parties having been advised of their rights under Chapter 120, F.S., and having failed or declined to file a Petition pursuant to Sections 120.569 and 120.57, F.S., are hereby deemed to have waived those rights. Acceptance of the variance constitutes notice and agreement that the Department will periodically review this variance for compliance, including site inspections where applicable, and may initiate enforcement action for violation of the conditions and requirements thereof. It is therefore:

ORDERED by the State of Florida, Department of Environmental Protection, that the Petition of **Manatee County** requesting a variance be and is hereby granted, subject to the conditions specified by the Department in Permit No. 0281452-001-JC.

The variance shall be subject to the following condition:

1. Best management practices and technology shall be employed to minimize turbidity within areas where nearshore hardbottom is present.

Any Party to this Order has the right to seek judicial review of the Order Pursuant to Section 120.68, F.S., by the filing of a Notice of Appeal pursuant to Rule 9.110, Florida Rules of the Appellate Procedure, with the clerk of the Department in the Office of General Counsel, 3900 Commonwealth Boulevard, Mail Station 35, Tallahassee, Florida 32399-3000; and by filing a copy of the Notice of Appeal accompanied by the applicable filing fees with the appropriate District Court of Appeal. The Notice of Appeal must be filed within 30 days from the date this Order is filed with the clerk of the Department.

Final Order for Variance Variance No. 0281452-002-BV Permit No. 0281452-001-JC Page 3 of 4

DONE AND ORDERED this <u>23rd</u> day of <u>July</u>, 2010, in Tallahassee, Florida.

STATE OF FLORIDA DEPARTMENT OF ENVIRONMENTAL PROTECTION

Michael R. Barnett, P.E., Chief

Bureau of Beaches and Coastal Systems

Attachment: Exhibit A (Variance Notices)

Copies furnished to:

Charlie Hunsicker, Manatee County Tom Pierro, CPE Melany Larenas, CPE Lauren Floyd, CPE Jessica Craft, CPE Bill Vorstadt, DEP, Southwest District Robbin Trindell, FWC, ISMS Eric Seckinger, FWC, ISMS Robert Brantly, DEP BBCS Subarna Malakar, DEP BBCS El Kromhout, DEP BBCS Marty Seeling, DEP BBCS Vladimir Kosmynin, DEP BBCS Paden Woodruff, DEP BBCS Alex Reed, DEP BBCS Vincent George, DEP BBCS Roxanne Dow, DEP BBCS Nancy Douglass, FWCC Suzi Fox, MTP Mike Nowicki, U. S. Army Corps of Engineers Cynthia Wood, U. S. Army Corps of Engineer JCP Compliance Officer Steve West, BBCS Field Engineer **BBCS** Permit File

Final Order for Variance Variance No. 0281452-002-BV Permit No. 0281452-001-JC Page 4 of 4

FILING AND ACKNOWLEDGMENT

FILED, on this date, pursuant to Section 120.52, Florida Statutes, with the designated Department Clerk, receipt of which is hereby acknowledged.

Deputy Clerk

Date

Prepared by: Lainie Edwards, Ph.D.