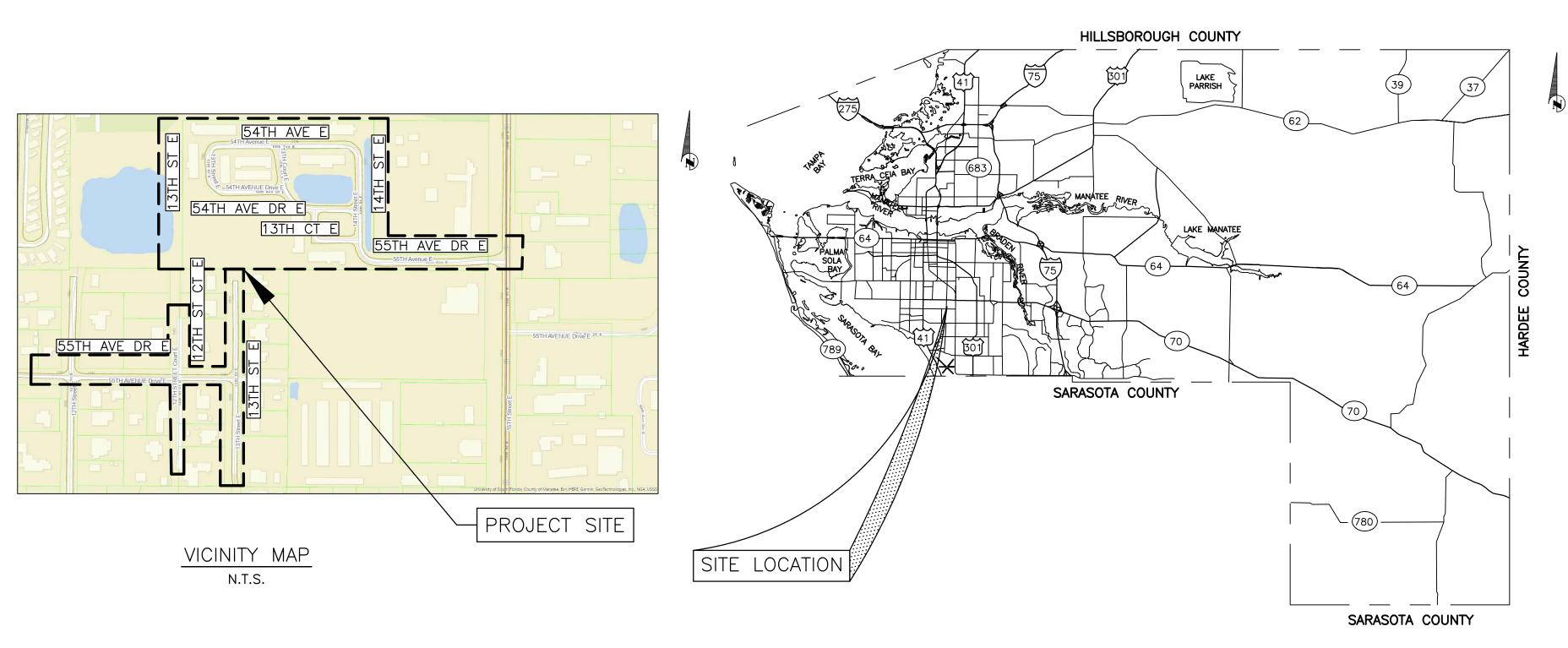




BID PLANS

SUMMER PLACE CONDO WATER MAIN REPLACEMENT BRADENTON, FL 404-6110070

JULY, 2023



SHEET NUMBER	SHEET TITLE
1	COVER
2	NOTES
3	KEY SHEET
4	55TH AVE DR E
5	12TH ST CT E
6	13TH ST E SOUTH
7	13TH ST E NORTH
8	15TH ST E
9	14TH ST E
10	54TH AVE E
11	13TH ST E
12	13TH CT E
13	54TH AVE DR E
14	55TH AVE DR E & 12TH ST CT E
15	RESTORATION PLAN
16	SURVEY CONTROL
17	DETAILS.
18	DETAILS
19	EROSION CONTROL

PROJECT DESCRIPTION

TO ELIMINATE THIN WALL WHITE PVC WITH GLUED FITTINGS THAT DUE TO AGE IS PRONE TO LINE BREAKS. REPLACE WITH APPROX. 4100 LF TOTAL OF 8", 6", 4", & 2", KEEP LOOPING SYSTEM TO ENSURE PRESSURE IS MAINTAINED.



SUMMER PLACE COWATER MAIN REPLACE BRADENTON, F

0	JECT	#			4	404-	- (6110	070	
R	VEY	#				W2	2	20008	37	
2	./TWI	۷./	RG	E		13	3	5S 1	7E	
4	LE						Ν	.T.S.		
					BY			DATE		
R	VEYE	D		Z	'NS		06/2022			
S	IGNE)		C	CAK		12/2022			
AWN C			CAK			6/2023				
ECKED (CAK 6/2023			023		
	CODY KEIME, P.E.									

- ALL CONSTRUCTION ACTIVITIES SHALL BE COORDINATED WITH THE PROJECT MANAGEMENT DIVISION THE PROJECT MANAGER IS: MARCENAL JOSEPH, P.E. AND CAN BE REACHED AT 941.708.7450 x7329.
- 2. SITE VISITS ARE MANDATORY FOR ALL BIDDERS.
- ALL CONSTRUCTION ON THIS PROJECT SHALL BE IN ACCORDANCE WITH THE LATEST EDITION OF MANATEE COUNTY UTILITY AND TRANSPORTATION STANDARDS, FDOT "STANDARD SPECIFICATIONS FOR ROAD AND BRIDGE CONSTRUCTION" AND/OR THE FLORIDA BUILDING CODE. ALL WORK ON PRIVATE PROPERTY SHALL BE PERFORMED BY A LICENSED PLUMBER REGISTERED IN MANATEE COUNTY, UNLESS OTHERWISE INDICATED ON THE PLANS.
- THE CONTRACTOR SHALL BE RESPONSIBLE FOR MEETING ALL CONDITIONS AND REQUIREMENTS OF ALL PERMITS AND ALL GOVERNING FEDERAL, STATE, AND LOCAL AGENCIES. THE CONTRACTOR SHALL OBTAIN AND PAY FOR ALL REQUIRED PERMITS THAT ARE NOT PROVIDED IN THE BID DOCUMENTS, AT NO ADDITIONAL COST
- THE INFORMATION PROVIDED IN THESE PLANS IS SOLELY TO ASSIST THE CONTRACTOR IN ASSESSING THE NATURE AND EXTENT OF THE CONDITIONS WHICH MAY BE ENCOUNTERED DURING THE COURSE OF WORK, ALL CONTRACTORS ARE DIRECTED, PRIOR TO BIDDING, TO CONDUCT WHATEVER INVESTIGATION THEY MAY DEEM NECESSARY TO ARRIVE AT THEIR OWN CONCLUSIONS REGARDING THE ACTUAL CONDITIONS THAT WILL BE ENCOUNTERED, AND UPON WHICH THEIR BIDS WILL BE
- . THE CONTRACTOR SHALL REVIEW AND VERIFY ALL DIMENSIONS ON THE PLANS AND REVIEW ALL FIELD CONDITIONS THAT MAY AFFECT CONSTRUCTION. SHOULD DISCREPANCIES OCCUR, THE CONTRACTOR SHALL NOTIFY THE ENGINEER TO OBTAIN THE ENGINEER'S CLARIFICATION BEFORE COMMENCING WITH CONSTRUCTION.
- AT LEAST 48 HOURS PRIOR TO ANY EXCAVATION, THE CONTRACTOR SHALL CONTACT SUNSHINE STATE ONE CALL OF FLORIDA AT 1-800-432-4770 OR THE NATIONAL 811 ONE CALL NUMBER WHEN APPLICABLE FOR UTILITY LOCATIONS. THE CONTRACTOR SHALL BE RESPONSIBLE FOR COORDINATING WITH ALL UTILITIES FOR THE POSSIBLE RELOCATION OR THE TEMPORARY MOVEMENT OF ANY EXISTING UTILITIES WITHIN THE RIGHTS-OF-WAY.
- 3. NO WORK, EXCEPT FOR EMERGENCY TYPE, SHALL BE PERFORMED AFTER 7:00 PM AND BEFORE 7:00 AM. FOR ADDITIONAL PROJECT RESTRAINTS, REFER TO SECTION 01310 OF THE SPECIFICATIONS.

- 9. THE CONTRACTOR SHALL BE RESPONSIBLE FOR COMPLIANCE WITH THE FLORIDA TRENCH SAFETY ACT, 90-96, LAWS OF FLORIDA EFFECTIVE OCTOBER 1, 1990 AND THE OCCUPATIONAL SAFETY AND HEALTH ADMINISTRATION EXCAVATION SAFETY STANDARDS, 29 CFR 1926.650, SUBPART P, AS AMENDED. THE CONTRACTOR SHALL INCLUDE IN THE TOTAL BID PRICE ALL COSTS FOR COMPLIANCE WITH THESE REGULATIONS.
- 10. THE CONTRACTOR SHALL USE SHEET PILING, SHEETING, BRACING, ETC., AS REQUIRED IN ALL EXCAVATION AREAS AND CONFORM TO ALL OSHA REQUIREMENTS.
- 11. THE CONTRACTOR SHALL USE ALL NECESSARY SAFETY PRECAUTIONS TO AVOID CONTACT WITH OVERHEAD AND UNDERGROUND UTILITIES, POWER LINES, ETC.
- 12. THESE DRAWINGS DO NOT INCLUDE NECESSARY COMPONENTS FOR CONSTRUCTION SAFETY. THIS EXCLUSION DOES NOT ALLEVIATE THE CONTRACTOR FOR PROVIDING A CONTINUOUS SAFE WORKSPACE.

- 13. THE CONTRACTOR SHALL PROVIDE AND INSTALL ALL NECESSARY STORM WATER, EROSION, AND SEDIMENTATION CONTROL MEASURES IN ACCORDANCE WITH THE FDEP "FLORIDA STORM WATER, EROSION AND SEDIMENTATION CONTROL INSPECTOR'S MANUAL". IT IS THE RESPONSIBILITY OF THE CONTRACTOR TO CONTROL AND PREVENT EROSION AND TRANSPORT OF SEDIMENT TO SURFACE DRAINS AND TO DITCHES DURING CONSTRUCTION.
- 14. STOCKPILES SHALL BE PROTECTED AT ALL TIMES BY ON-SITE DRAINAGE CONTROLS WHICH PREVENT EROSION OF THE STOCKPILED MATERIAL. CONTROL OF DUST FROM SUCH STOCKPILES IS REQUIRED, DEPENDING UPON THEIR LOCATION AND THE EXPECTED LENGTH OF TIME THE STOCKPILES WILL BE PRESENT. IN NO CASE SHALL ANY STOCKPILED MATERIAL REMAIN AFTER THIRTY (30) CALENDAR DAYS.
- 15. STORM WATER INLETS IN THE VICINITY OF THE PROJECT SHALL BE PROTECTED BY SEDIMENT TRAPS SUCH AS SECURED HAY BALES, SOD, STONE, ETC., WHICH SHALL BE MAINTAINED AND MODIFIED AS REQUIRED BY CONSTRUCTION PROGRESS, AND WHICH MUST BE APPROVED BY THE ENGINEER BEFORE INSTALLATION. THIS WILL BE MAINTAINED TO PREVENT DEGRADATION OF THE WATERS OF THE COUNTY AND STATE.
- 6. SEDIMENT BASINS AND TRAPS, PERIMETER BERMS, SEDIMENT BARRIERS, VEGETATIVE BUFFERS, AND OTHER MEASURES INTENDED TO TRAP SEDIMENT AND/OR PREVENT THE TRANSPORT OF SEDIMENT ONTO ADJACENT PROPERTIES, OR INTO EXISTING BODIES OF WATER, MUST BE INSTALLED, CONSTRUCTED, OR IN THE CASE OF VEGETATIVE BUFFERS, PROTECTED FROM DISTURBANCE, AS A FIRST STEP IN THE LAND ALTERATION PROCESS. SUCH SYSTEMS SHALL BE FULLY OPERATIVE BEFORE ANY OTHER DISTURBANCE OF THE SITE BEGINS. EARTHEN STRUCTURES INCLUDING BUT NOT LIMITED TO BERMS, EARTH FILTERS, DAMS OR DIKES SHALL BE STABILIZED AND PROTECTED FROM DRAINAGE DAMAGE OR EROSION WITHIN ONE (1) WEEK OF INSTALLATION.
- 17. ALL SWALES, DITCHES, AND CHANNELS LEADING FROM THE SITE SHALL BE PROTECTED FROM SILTATION AND EROSION DURING CONSTRUCTION AND BE SODDED WITHIN THREE (3) DAYS OF EXCAVATION.
- 18. SOIL DISPLACED BY CONSTRUCTION WILL BE REMOVED. EROSION CONTROL SHALL BE IMPLEMENTED IN AREAS WHICH ARE CONSIDERED ENVIRONMENTALLY SENSITIVE. EROSION CONTROL SYSTEMS SHALL BE REQUIRED FOR ALL WORK WITHIN JURISDICTIONAL AREAS. THESE SYSTEMS MAY INCLUDE STAKED HAY BALES, SILT SCREENS, FILTER FABRIC, AND TURBIDITY SCREENS.
- 19. ALL EROSION AND POLLUTION CONTROL DEVICES SHALL BE CHECKED REGULARLY, ESPECIALLY AFTER EACH RAINFALL AND SHALL BE CLEANED OUT AND/OR REPAIRED AS REQUIRED.
- 20. THE CONTRACTOR SHALL NOT ENTER UPON OR IN ANY WAY ALTER WETLAND AREAS THAT MAY BE ON OR NEAR THE CONSTRUCTION SITE. ALL WORK IN THE VICINITY OF OPEN WATER AND/OR WETLANDS IS TO BE PERFORMED IN COMPLIANCE WITH THE ENVIRONMENTAL REGULATIONS AND/OR PERMITS FOR THE SITE. THE CONTRACTOR WILL BE RESPONSIBLE FOR ANY FINES RESULTING FROM HIS VIOLATION OF ANY REGULATIONS OR PERMIT CONDITIONS.
- 21. FOR MORE INFORMATION, SEE THE EROSION CONTROL DETAIL SHEET INCLUDED IN THE PLANS.

- 22. ALL CONSTRUCTION ACTIVITIES SHALL BE LIMITED TO WITHIN THE MANATEE COUNTY/FDOT RIGHT-OF-WAY AND/OR EASEMENTS SHOWN ON THE DRAWINGS.
- 23. THE CONTRACTOR SHALL EMPLOY A LAND SURVEYOR REGISTERED IN THE STATE OF FLORIDA TO REFERENCE AND RESTORE PROPERTY CORNER MONUMENTS, PINS, AND LANDMARKS THAT MAY BE DISTURBED BY CONSTRUCTION AT NO ADDITIONAL COST TO THE OWNER.
- 24. THE CONTRACTOR, PRIOR TO CONSTRUCTION AND RESTRICTING ANY TRAFFIC, MUST OBTAIN A RIGHTS-OF-WAY USE PERMIT AND A TRAFFIC CONTROL PLAN. THE CONTRACTOR SHALL OBTAIN ALL REQUIRED PERMITS FROM OTHER GOVERNMENTAL AGENCIES HAVING RELEVANT JURISDICTION. ALL MAINTENANCE AND PROTECTIO OF TRAFFIC SHALL BE IN ACCORDANCE WITH THE APPLICABLE REQUIREMENTS OF THE CURRENT FLORIDA DEPARTMENT OF TRANSPORTATION "MANUAL OF TRAFFIC CONTROL AND SAFE PRACTICES". A TRAFFIC CONTROL PLAN SHALL BE SUPPLIED BY THE CONTRACTOR AT THE PRE-CONSTRUCTION MEETING.
- 25. THE CONTRACTOR SHALL BE RESPONSIBLE FOR REPLACING ALL DAMAGED STORM WATER STRUCTURES, PIPING, ENTRANCE PIPE AND HEADWALLS WHETHER SHOWN ON THE PLANS OR NOT. THE HEADWALLS SHALL BE REPLACED IN ACCORDANCE WITH F.D.O.T. STANDARDS.
- 26. IT IS THE RESPONSIBILITY OF THE CONTRACTOR TO ESTABLISH IN THE FIELD THE RIGHT-OF-WAY LINES, BASE LINES, BENCH MARKS (ELEV.), CENTER LINES, AND STATIONING AS REQUIRED TO CONSTRUCT THIS PROJECT.
- 27. THE CONTRACTOR SHALL COORDINATE THE CUTTING OF DRIVEWAYS WITH THE PROPERTY OWNER PRIOR TO CUT. ALL DRIVEWAYS WILL BE IN PASSABLE CONDITION AT THE END OF THE WORK DAY AND FULLY RESTORED PER SECTION 02575.
- 28. A RIGHT OF ENTRY AGREEMENT SHALL BE OBTAINED BY THE PROJECT MANAGER FROM THE PROPERTY OWNER BEFORE ANY DRIVEWAY CONSTRUCTION WORK IS DONE OUTSIDE OF THE RIGHT-OF-WAY OR EASEMENT.

- 29. ALL EXISTING FACILITIES IN THE PROJECT AREA SHALL REMAIN OPERATIONAL AND ACCESSIBLE BY COUNTY PERSONNEL AT ALL TIMES, I.E. VALVES, MANHOLE COVERS, SEWER CLEAN-OUTS, ETC. ALL SHALL BE ADJUSTED TO FINISHED GRADE.
- 30. LOCATIONS, ELEVATIONS AND DIMENSIONS OF EXISTING UTILITIES, STRUCTURES AND OTHER FEATURES ARE SHOWN TO THE BEST INFORMATION AVAILABLE AT THE TIME OF PREPARATION OF THESE PLANS BUT DO NOT PURPORT TO BE ABSOLUTELY CORRECT. THERE MAY BE OTHER IMPROVEMENTS, UTILITIES, ETC. WHICH ARE WITHIN THE PROJECT AREA AND WHICH HAVE NOT BEEN LOCATED OR IDENTIFIED. MAY NOT BE IN THE EXACT LOCATION SHOWN OR RELOCATED SINCE THE PREPARATION OF THESE PLANS. THE CONTRACTOR SHALL VERIFY, PRIOR TO CONSTRUCTION, THE LOCATIONS, ELEVATIONS AND DIMENSIONS OF ALL EXISTING UTILITIES STRUCTURES AND OTHER FEATURES (WHETHER OR NOT SHOWN ON THE PLANS) THAT MAY EFFECT HIS WORK. ALL EXISTING UTILITIES TO BE EXTENDED, CROSSED OR CONNECTION POINTS SHALL BE EXPOSED PRIOR TO CONSTRUCTION TO VERIFY LOCATION AND ELEVATION. ANY DISCREPANCIES OR CONFLICTS FOUND SHALL BE BROUGHT TO THE ENGINEER'S ATTENTION FOR RESOLUTION.
- 31. THE CONTRACTOR SHALL PROTECT ALL EXISTING STRUCTURES, WATER/RECLAIM/SEWER LINES, STORM DRAINS, OTHER UTILITIES, DRIVEWAYS, SIDEWALKS, SIGNS, MAIL BOXES, FENCES, TREES, LANDSCAPING, AND ANY OTHER IMPROVEMENT OR FACILITY IN THE CONSTRUCTION AREA. THE CONTRACTOR SHALL REPAIR AND/OR REPLACE ANY DAMAGED ITEM DUE TO HIS CONSTRUCTION ACTIVITIES TO EQUAL OR BETTER THAN PRE-CONSTRUCTION CONDITIONS AT NO ADDITIONAL COST TO THE COUNTY. ALL EXISTING AND PROPOSED VALVE COVERS, RIMS, ETC, SHALL BE BROUGHT TO FINAL GRADE OF THE PROJECT AREA.
- 32. THE CONTRACTOR SHALL USE APPROPRIATE TECHNIQUES, AS APPROVED, RECOMMENDED, OR OFFERED BY AN EXISTING UTILITY, (I.E. FLORIDA POWER AND LIGHT) TO PREVENT UNDERMINING OF POWER POLES DURING CONSTRUCTION. IF HOLDING OF POWER POLES IS RECOMMENDED OR REQUIRED BY THE UTILITY, THE CONTRACTOR SHALL COORDINATE THIS ACTIVITY WITH THE UTILITY AND BEAR ANY RELATED COSTS.
- 33. ANY TEMPORARY SHUTDOWNS FOR MODIFICATIONS OF EXISTING UTILITY SYSTEMS THAT MUST REMAIN IN SERVICE DURING CONSTRUCTIONS SHALL BE KEPT TO A MINIMUM AND SHALL BE COORDINATED WITH AND APPROVED BY THE MANATEE COUNTY UTILITY OPERATIONS DEPARTMENT IN ACCORDANCE WITH THE CONTRACT DOCUMENTS. IT IS NOTED THAT TEMPORARY SHUTDOWNS MAY BE RESTRICTED TO CERTAIN HOURS AT ANY TIME OF THE DAY OR NIGHT AND WILL BE COMPLETED AT NO ADDITIONAL COST TO THE OWNER.
- 34. FOR WORK BEING DONE ON EXISTING SANITARY SEWER LINES, THE CONTRACTOR SHALL BE RESPONSIBLE FOR MAINTAINING THE FLOW OF ALL SEWAGE DURING CONSTRUCTION, WHICH MAY REQUIRE BY-PASS PUMPING AND/OR PUMPER TRUCKS. THE CONTRACTOR SHALL SUBMIT A DETAILED BY-PASS PUMPING PLAN PER

BY |

DATE

- 35. ALL WATER SERVICES TO BE INSTALLED OR MODIFIED ON PRIVATE PROPERTY SHALL REQUIRE A PLUMBING PERMIT;
- A. THE CONTRACTOR'S PLUMBER SHALL INSTALL A REDUCED PRESSURE (RP) TYPE BACKFLOW PREVENTION ASSEMBLIES (BPA'S) EQUIPPED WITH A PRESSURE RELIEF VALVE AT THE POTABLE WATER METER WHENEVER ANY OF THE FOLLOWING CONDITIONS EXIST AT A PROPERTY:
 - SWIMMING POOL.
 - •IN-GROUND IRRIGATION SYSTEM OR UNDERGROUND SPRINKLERS, • SECONDARY SOURCE OF WATER (I.E. RECLAIMED WATER OR WELL)
 - . PROPERTY THAT ABUTS A BODY OF WATER, INCLUDING RIVER, BAY, LAKE OR POND ON THE PROPERTY OR BORDERING THE PROPERTY, •FLOOD ZONE DESIGNATION, (IF ONLY FLOOD ZONE, INSTALL A DOUBLE CHECK BPA),
 - SOLAR WATER HEATING SYSTEM,
 - COMMERCIAL, INDUSTRIAL, MULTISTORY OR MULTIFAMILY RESIDENTIAL FACILITY,
 - CROSS CONNECTION IS FOUND, • FOUNTAIN WITH A DEDICATED FILL PIPE, •FIRE SPRINKLER SYSTEM.
- B. A LICENSED PLUMBER SHALL INSTALL THE BPA'S IN ACCORDANCE WITH THE CURRENT FLORIDA PLUMBING CODE AND MANATEE COUNTY CODE OF ORDINANCES. AND SHALL SELECT A PRESSURE RELIEF VALVE WITH AN APPROPRIATE PRESSURE SET POINT TO PROTECT THE CUSTOMERS' PLUMBING AND NOT ALLOW EXCESSIVE LEAKAGE DUE TO SYSTEM SUPPLY PRESSURE. A PRESSURE REDUCING VALVE MAY BE NECESSARY UPSTREAM OF THE PRESSURE RELIEF VALVE, WHERE NORMAL SUPPLY PRESSURE EXCEEDS 80 PSI. CONTRACTOR SHALL COORDINATE WITH COUNTY CROSS CONNECTION CONTROL STAFF AS
- C. IF IN-GROUND IRRIGATION SYSTEM IS CONNECTED TO THE POTABLE WATER LINE, AN ADDITIONAL REDUCED PRESSURE (RP) BPA SHALL BE INSTALLED AT THE
- D. ALL BPA SHALL BE INSTALLED 4-5 FEET FROM THE EDGE OF DRIVEWAYS OR ANY OTHER ITEMS/FEATURES THE BPA MAY CREATE AN OBSTRUCTION.
- E. VACUUM BREAKERS SHALL BE INSTALLED ON ALL EXTERNAL HOSE BIBBS.
- F. CONTRACTOR SHALL COORDINATE WITH COUNTY CROSS CONNECTION STAFF & PRIVATE PROPERTY OWNER AS REQUIRED. CROSS CONNECTION STAFF SHALL DETERMINE WHICH PROPERTIES REQUIRE A BPA AND TYPE OF BPA TO BE INSTALLED.

- 34. ALL RESTORATION WORK PERFORMED THROUGHOUT THE PROJECT SHALL CONFORM TO EXISTING LINES AND GRADES UNLESS SHOWN OTHERWISE. ALL RESTORATION LIMITS ARE APPROXIMATE AND SUBJECT TO THE DIRECTION OF THE COUNTY FIELD REPRESENTATIVE.
- 35. ALL DISTURBED GRASSED AREAS SHALL BE SODDED OR SEEDED UNLESS OTHERWISE INDICATED. THE TYPE OF SOD USED TO REPLACE OWNER MAINTAINED AREAS IN RIGHT-OF-WAY SHALL BE COORDINATED WITH THE PROPERTY OWNER.
- 36. ALL CONCRETE THRUST BLOCKS INSTALLED FOR TESTING PURPOSES AND NOT REQUIRED FOR THE OPERATION OF THE PIPELINE SHALL BE REMOVED AND DISPOSED OF BY THE CONTRACTOR, PRIOR TO FINAL ACCEPTANCE, AT NO ADDITIONAL COST TO THE OWNER.
- 37. ASPHALT DRIVES THAT ARE CUT SHALL BE RESTORED PER SECTION 02513 OF THE INFRASTRUCTURE ENGINEERING STANDARD SPECIFICATION.
- 38. CONCRETE DRIVEWAYS OR SIDEWALKS THAT ARE CUT SHALL BE RESTORED TO MATCH EXISTING ACCORDING TO THE CURRENT EDITIONS OF THE MANATEE COUNTY PUBLIC WORKS STANDARDS PART 3. HIGHWAY & TRAFFIC STANDARDS MANUAL DATED JUNE 2015. SECTION 3.7 DRIVEWAYS AND SECTION 3.8 SIDEWALKS AND/OR THE F.D.O.T. SPECIFICATIONS FOR ROAD AND BRIDGE DESIGN AND THE F.D.O.T. DESIGN STANDARDS. CONCRETE WITH A 3,000 PSI @ 28 DAYS SHALL BE USED.
- 39. WHENEVER A PERMANENT ROADWAY SURFACE IS NOT PLACED IMMEDIATELY AFTER BACKFILLING AND COMPACTION OF THE NEWLY INSTALLED PIPE LINE IN AREAS WHERE TRAFFIC MUST PASS, THE CONTRACTOR SHALL INSTALL A TEMPORARY SURFACE CONSISTING OF NINE INCHES OF COMPACTED LIME ROCK BASE AND A COAT OF ASPHALT EMULSION. PERMANENT ROADWAY REPAIR SHALL BE PERFORMED A MAXIMUM OF TWENTY-ONE CALENDAR DAYS AFTER THE INITIAL OPEN CUTTING. LIME ROCK BASE SHALL COME FROM AN APPROVED FDOT PIT.
- 40. ALL EXISTING SIGNING, THERMOPLASTIC PAVEMENT MARKINGS, ETC... SHALL BE RESTORED/PROVIDED IN ACCORDANCE WITH THE LATEST EDITIONS OF THE MUTCD, FDOT DESIGN STANDARDS AND THE MANATEE COUNTY PUBLIC WORKS DEPARTMENT HIGHWAY, TRAFFIC AND STORMWATER STANDARDS, AND/OR AS DIRECTED BY
- 41. RESTORATION OF CURBS, DRIVEWAYS, SIDEWALKS, AND PLACEMENT OF SOD SHALL BE COMPLETED WITHIN FORTY-FIVE CALENDAR DAYS OF INITIAL DISTURBANCE, OR TWENTY-ONE CALENDAR DAYS OF SUBSTANTIAL COMPLETION, WHICHEVER OCCURS FIRST. RESTORATION EFFORTS SHALL BE INCLUDED IN THE PROJECT SCHEDULING AND PHASING PLAN TO DEMONSTRATE HOW THE RESTORATION WILL BE ACHIEVED.

UPON REQUEST.

- 42. THE EXHAUST SYSTEM OF ALL GASOLINE AND DIESEL ENGINES SHALL BE EQUIPPED WITH MUFFLERS THAT MEET THE EQUIPMENT MANUFACTURER'S REQUIREMENTS FOR NOISE SUPPRESSION. THE CONTRACTOR SHALL INSTALL NOISE ABATEMENT BAFFLES POSITIONED TO BREAK LINE-OF-SITE FROM THE NOISE SOURCE TO AFFECTED RESIDENCES, AS APPROVED BY THE ENGINEER.
- 43. NO MATERIAL SHALL BE STOCKPILED IN ROADWAYS. ALL DIRT AND DEBRIS SHALL BE REMOVED FROM THE JOB SITE DAILY. ROADS SHALL BE SWEPT DAILY AS
- 44. THE CONTRACTOR IS TO CONTROL ALL FUGITIVE DUST ORIGINATING ON THIS PROJECT BY WATERING OR OTHER METHODS AS REQUIRED.

LINES AND GRADES SHOWN ON THE PLANS AND PROFILES. MODIFICATIONS MUST BE APPROVED BY THE ENGINEER OF RECORD.

- 45. INGRESS AND EGRESS TO ALL THE PROPERTIES IN THE CONSTRUCTION AREA SHALL BE MAINTAINED AT ALL TIMES. CONTRACTOR SHALL COORDINATE WITH THE PROPERTY OWNER PRIOR TO CONSTRUCTION ACTIVITIES.
- 46. PRIOR APPROVAL WILL BE REQUIRED FOR REMOVAL OF ANY TREE WITHIN THE CONSTRUCTION AREA.
- 47. THE CONTRACTOR SHALL PROVIDE ALL DEWATERING EQUIPMENT NECESSARY TO KEEP ALL EXCAVATIONS DRY. DEWATERING IS REQUIRED TO 18" BELOW TRENCH
- 48. ALL PIPING AND FITTINGS USED ON THIS PROJECT SHALL BE AS NOTED ON THE PLANS AND IN THE CONTRACT DOCUMENT AND SHALL BE INSTALLED TO THE
- 49. ALL PIPE SHALL BE COLOR CODED TO CONFORM TO MANATEE COUNTY STANDARDS.
- 50. ALL PIPE AND FITTINGS SHALL BE INSTALLED AS RECOMMENDED BY THE MANUFACTURER AND ALL PIPE JOINTS SHALL BE RESTRAINED WHERE REQUIRED.
- 51. ALL FITTINGS FOR PRESSURE CLASS-RATED PIPE SHALL BE RESTRAINED DUCTILE IRON. RESTRAINED LENGTHS OF PIPE SHALL ADHERE TO THE REQUIREMENTS AS
- 52. WHERE IT IS NECESSARY TO DEFLECT PIPE EITHER HORIZONTALLY OR VERTICALLY, PIPE DEFLECTION SHALL NOT EXCEED 75% OF THE MANUFACTURER'S MAXIMUM ALLOWABLE RECOMMENDED DEFLECTION.
- 53. ALL PIPE LENGTHS ARE PLUS OR MINUS AND MAY BE ADJUSTED IN THE FIELD AS REQUIRED. PIPE MEASUREMENTS ARE TO CENTER OF STRUCTURES OR
- 54. ALL ROCKS OR STONES LARGER THAN SIX INCH DIAMETER SHALL BE REMOVED FROM THE BACKFILL MATERIAL. BACKFILL MATERIAL PLACED WITHIN ONE FOOT OF PIPING AND APPURTENANCES SHALL NOT CONTAIN ANY STONES LARGER THAN TWO INCH DIAMETER.
- 55. ONLY MANATEE COUNTY UTILITY OPERATIONS STAFF ARE AUTHORIZED TO OPERATE VALVES ON COUNTY OWNED AND MAINTAINED UTILITY SYSTEMS.
- 56. ALL PENETRATIONS OF EXISTING STRUCTURES SHALL BE BY MECHANICAL ROTARY CORE DRILLING METHOD. ALL CONCRETE PENETRATED OR DISTURBED SHALL BE COATED WITH TWO COATS OF EPOXY.
- 57. THE CONTRACTOR, PRIOR TO ANY TEMPORARY WATER SHUT-OFFS DURING WATER MAIN TIE-IN, ETC., SHALL NOTIFY THE AFFECTED RESIDENTS BY POSTING INFORMATIONAL SIGNS IN THE NEIGHBORHOOD AT LEAST TWO DAYS (48 HRS) PRIOR TO THE WATER SHUT-OFF. REFERENCE SECTION 01580, PARAGRAPH 1.03 OF THE SPECIFICATIONS. WHEN FEASIBLE, "DOOR HANGERS" SHALL BE DELIVERED TO AFFECTED RESIDENCES AT LEAST TWO DAYS (48 HRS) PRIOR TO WATER SHUT-OFF, FOR LARGE PROJECTS WITH HUNDREDS OF HOMES AFFECTED. THE CONTRACTOR SHALL ALSO MAKE EXTENSIVE USE OF THE MEDÍA AND SHALL HAVE PRIOR CONTACT WITH HOMEOWNER'S ASSOCIATIONS. WRITTEN NOTIFICATIONS SHALL ALSO BE FAXED TO THE TAMPA TRIBUNE, BRADENTON HERALD, SARASOTA HERALD TRIBUNE, WBRD RADIO, EMERGENCY COMMUNITY CENTERS, INSPECTIONS, WATER TREATMENT PLANT, WATER MANAGER, HELPLINE, CUSTOMER SERVICE, AND THE MANATEE COUNTY UTILITY OPERATIONS DEPARTMENT.
- 58. ALL NEW PIPE LINES SHALL BE PIG CLEANED (4" AND LARGER), FLUSHED, PRESSURE TESTED, DISINFECTED AND CERTIFIED PRIOR TO TIE-INS TO EXISTING FACILITIES. THE CONTRACTOR WILL BE ALLOWED TO USE TEMPORARY PLUGS FOR PIG CLEANING AND PRESSURE TESTING.
- 59. ALL TEST POINT PIPING SHALL BE CUT LOOSE FROM THE CORPORATION STOP AND COMPLETELY REMOVED AND DISPOSED OF BY THE CONTRACTOR PRIOR TO FINAL ACCEPTANCE. A CORPORATION STOP BRASS PLUG SHALL BE INSTALLED AND THE CORPORATION STOP SHALL REMAIN IN PLACE.
- 60. WATER MAINS CROSSING OVER OR UNDER SANITARY SEWERS, FORCE MAINS, AND RECLAIMED WATER LINES SHALL BE LAID PER CURRENT EDITION OF "10 STATE STANDARDS" AND MANATEE COUNTY UTILITY STANDARDS UNLESS NOTED OTHERWISE ON THE PLANS.
- 62. CONTRACTOR SHALL PROVIDE RECORD DRAWINGS IN ACCORDANCE WITH SECTION 1.15 AND/OR 1.16 IN THE CURRENT MANATEE COUNTY UTILITY STANDARDS AT NO COST TO THE OWNER. RECORD DRAWINGS SHALL BE SIGNED & SEALED BY A SURVEYOR CURRENTLY LICENSED BY THE STATE OF FLORIDA. ALL RECORD

DRAWING INFORMATION REQUIREMENTS IN SECTION 1.15 AND/OR 1.16 SHALL BE STRICTLY ENFORCED. A COPY OF SECTION 1.15 AND 1.16 CAN BE PROVIDED

61. FIELD CONDITIONS MAY NECESSITATE MINOR ALIGNMENT AND GRADE DEVIATION OF THE PROPOSED UTILITIES TO AVOID OBSTACLES, AS ORDERED BY THE

63. THE CONTRACTOR SHALL MAINTAIN AS-BUILT DRAWINGS OF THE WORK AS CONSTRUCTED. AS-BUILT DRAWINGS SHALL INCLUDE THE LOCATION OF ABANDONED MAINS CUT AND PLUG POINTS. AS-BUILT DRAWINGS SHALL BE ANNOTATED EACH DAY AS THE WORK PROCEEDS AND SHALL BE AVAILABLE TO THE COUNTY PROJECT MANAGER AND/OR FIELD INSPECTOR FOR REVIEW ON AN ONGOING BASIS. AS-BUILT DRAWINGS SHALL PROVIDE THE HORIZONTAL AND VERTICAL INSTALLED LOCATION OF ALL NEW PIPELINE, FITTINGS, VALVES AND APPURTENANCES REFERENCED TO FIXED SURFACE FEATURES THAT ARE SHOWN ON THE CONSTRUCTION DRAWINGS AND/OR RIGHT-OF-WAY LINES, PROPERTY CORNERS OR OTHER SURVEYED POINTS. THE CONTRACTOR SHALL BE ABLE TO PRESENT THE RECORD DRAWINGS TO THE COUNTY PROJECT MANAGER AND/OR INSPECTOR ON DEMAND AS THE WORK PROGRESSES. SEE SECTION 01720 FOR FURTHER DETAILED REQUIREMENTS OF THE DAILY RECORD DRAWING DOCUMENTATION

EXISTING UTILITY LOCATIONS

64. THE FOLLOWING IDENTIFIES THE QUALITY LEVEL OF EXISTING UTILITY LINEWORK ON PLANS. LEVEL "A" -VISUALLY LOCATED OR SOFT DIGS (HORIZONTAL AND VERTICAL) LEVEL "B" -DESIGNATED BY GPR OR FLAGGING (HORIZONTAL) LEVEL "C" -SURFACE VISIBLE FEATURES SURVEY LEVEL "D" -EXISTING RECORDS OR GIS

REFERENCE 2010 EDITION OF FDOT UTILITY ACCOMMODATION MANUAL (UAM)

MAINTENANCE OF TRAFFIC

- 65. THE CONTRACTOR IS RESPONSIBLE FOR ANY TRAFFIC CONTROL PLAN (TCP) IMPLEMENTED. THE TCP SHALL BE PREPARED BY AN INDIVIDUAL CERTIFIED TO PREPARE A TCP IN THE STATE OF FLORIDA THAT MEETS OR EXCEEDS THE REQUIREMENTS OF THE FDOT ROADWAY AND TRAFFIC DESIGN STANDARDS LATEST EDITION (SERIES 600). ANY DEVIATIONS MUST BE SIGNED AND SEALED BY A PROFESSIONAL ENGINEER REGISTERED IN THE STATE OF FLORIDA AND SUBMITTED TO COUNTY (AND FDOT) FOR APPROVAL AT LEAST FOURTEEN (14) DAYS PRIOR TO THE START OF CONSTRUCTION. IT IS THE CONTRACTOR'S RESPONSIBILITY TO OBTAIN COUNTY (AND FDOT) APPROVAL PRIOR TO IMPLEMENTATION AND FAILURE TO OBTAIN APPROVAL SHALL NOT BE GROUNDS FOR ANY DELAY CLAIM FOR TIME OR ADDITIONAL COMPENSATION.
- 66. THE CONTRACTOR PRIOR TO CONSTRUCTION AND RESTRICTING ANY TRAFFIC, MUST OBTAIN A RIGHT-OF-WAY USE PERMIT AND A TRAFFIC CONTROL PLAN (TCP). THE CONTRACTOR SHALL OBTAIN ALL REQUIRED PERMITS FROM OTHER GOVERNMENTAL AGENCIES HAVING RELEVANT JURISDICTION. ALL MAINTENANCE AND PROTECTION OF TRAFFIC SHALL BE IN ACCORDANCE WITH THE APPLICABLE REQUIREMENTS OF THE CURRENT FLORIDA DEPARTMENT OF TRANSPORTATION "MANUAL OF TRAFFIC CONTROL AND SAFE PRACTICES". A TCP SHALL BE SUPPLIED BY THE CONTRACTOR AT THE PRE-CONSTRUCTION MEETING.
- 67. THE CONTRACTOR SHALL USE, BUT ARE NOT LIMITED TO, FDOT INDICES 415, 600, 615, 616, AND 621. THE RECOMMENDED FDOT DESIGN STANDARD INDICES ARE CONCEPTUAL.
- 68. THE CONTRACTOR SHALL BE REQUIRED TO PROVIDE TEMPORARY DRAINAGE. THERE WILL BE NO DIRECT PAY FOR THIS WORK. COSTS SHALL BE INCLUDED IN THE COST OF PIPE.
- 69. MOTORIZED AND MECHANICAL EQUIPMENT SHALL BE EFFECTIVELY SHIELDED, PADDED, OR LOCATED TO MINIMIZE NOISE.
- 70. THE CONTRACTOR WILL NOTIFY ALL EMERGENCY AND RESCUE AGENCIES LOCATED IN THE PROJECT VICINITY 24 HOURS IN ADVANCE OF ANY PROPOSED LANE CLOSURES OR DETOURS.
- 71. ACCESS TO ALL SIDE STREETS AND DRIVEWAYS MUST BE PROVIDED AND MAINTAINED DURING CONSTRUCTION.
- 72. USE FDOT INDEX NO. 619 FOR TRAFFIC CONTROL MEASURES WHEN CONSTRUCTION EQUIPMENT IS DRIVEN ON OPEN TRAVEL LANES. THE REGULATORY SPEED IN WORK ZONES SHOULD BE AS CLOSE TO NORMAL CONDITIONS AS POSSIBLE, UNLESS NOTED ON THE TRAFFIC CONTROL PLANS.
- 73. THE CONTRACTOR SHALL NOTIFY ALL UTILITY COMPANIES PRIOR TO WORKING NEAR THEIR EXISTING FACILITIES.
- 74. CONSTRUCTION SEQUENCES SHALL BE COORDINATED TO PROVIDE POSITIVE DRAINAGE OF THE TRAVELWAYS AT ALL TIMES.
- 75. ANY MOT ITEM NOT SPECIFICALLY LISTED UNDER A PARTICULAR PAY ITEM SHALL BE CONSIDERED SUBSIDIARY TO OTHER BID ITEMS. THERE SHALL BE NO
- 76. THE MAXIMUM SPACING BETWEEN WARNING DEVICES USED FOR DELINEATION BETWEEN THE TRAVELWAY(S) AND CONSTRUCTION AREA SHALL BE AS PER FDOT
- 77. ALL DETOURS, IF APPROVED BY THE COUNTY, SHALL ADHERE TO THE REQUIREMENTS SET FORTH IN THE MANUAL OF UNIFORM TRAFFIC CONTROL DEVICES (M.U.T.C.D. LATEST EDITION) AND THE FDOT ROADWAY AND TRAFFIC DESIGN STANDARDS, LATEST EDITION (600 SERIES). ANY DETOUR RECOMMENDED BY THE CONTRACTOR MUST BE SUBMITTED TO THE COUNTY (AND FDOT) FOR APPROVAL AT LEAST FOURTEEN (14) DAYS PRIOR TO THE START OF CONSTRUCTION. IT IS THE CONTRACTOR'S RESPONSIBILITY TO OBTAIN COUNTY (AND FDOT) APPROVAL PRIOR TO IMPLEMENTATION AND FAILURE TO OBTAIN APPROVAL SHALL NOT BE GROUNDS FOR ANY DELAY CLAIM FOR TIME OR ADDITIONAL COMPENSATION.
- 78. ENSURE RESIDENT ACCESS MAINTAINED AT ALL TIMES. SINGLE LANE ALTERNATING TRAFFIC PERMITTED AS LONG AS FLAGGED OR AUTOMATED SIGNAL CONTROLLED. NO FULL CLOSURE WITHOUT AT LEAST TWO WEEK ADVANCED NOTICE WITH TIME TO REVIEW DETOUR PLAN.

- 79. INSTALL A FIBER OPTIC ROUTE MARKER AT THE PROPOSED PULL BOX AND RESTORE THE FIBER OPTIC LOCATION SYSTEM (I.E., ROUTE MARKERS AND TRACER
- 80. ALL MATERIAL REMOVED SHALL BE REPLACED WITH LIKE KIND TYPE AND SPECIFICATION.
- 81. NEW ADVANCED TRAFFIC MANAGEMENT SYSTEM (ATMS) INFRASTRUCTURE SHOULD BE PLACED WHILE LEAVING EXISTING ATMS INFRASTRUCTURE IN PLACE AND INTACT AS LONG AS FEASIBLE TO LIMIT THE DURATION OF SYSTEM DOWN TIME.
- 82. THE DEVELOPER WILL NEED TO HIRE A CERTIFIED CONTRACTOR THAT IS LICENSED TO PERFORM THIS WORK TO RELOCATE THE ATMS INFRASTRUCTURE AT THEIR
- 83. AT LEAST FIVE (5) WORKING DAYS PRIOR TO BEGINNING CONSTRUCTION, THE CONTRACTOR SHALL CONTACT MUKUNDA GOPALAKRISHNA, P.E., PTOE OF THE MANATEE COUNTY TRAFFIC ENGINEERING DIVISION AT (941) 749-3500, EXT. 7813 TO INFORM HIM OF CONSTRUCTION OPERATIONS.
- 84. THE CONTRACTOR MUST PROVIDE A SPLICE DIAGRAM FOR THE PROPOSED SPLICE ENCLOSURE AT THIS TIME.
- 85. THE CONTRACTOR SHALL NOTIFY UTILITY OWNERS OF ANY EXCAVATION OR DEMOLITION ACTIVITY THROUGH SUNSHINE ONE CALL OF FLORIDA INC. (811) AND SHALL ALSO NOTIFY THOSE UTILITY OWNERS/AGENCIES LISTED WITHIN OR IMPACTED BY THESE PLANS, NOT LESS THAN TWO (2) FULL BUSINESS DAYS IN ADVANCE OF BEGINNING CONSTRUCTION ON THE JOB SITE.
- 86. THE CONTRACTOR IS RESPONSIBLE FOR COORDINATING RIGHT-OF-WAY USE PERMITS WITH MATT MERUCCI, MANATEE COUNTY PUBLIC WORKS INFRASTRUCTURE INSPECTION OFFICER, AT (941) 708-7450, EXT. 7342.
- 87. THE CONTRACTOR IS RESPONSIBLE FOR COORDINATING BOND REQUIREMENTS WITH BRANDY WILKINS, MANATEE COUNTY PUBLIC WORKS SENIOR ADMINISTRATIVE SPECIALIST, AT (941) 708-7450, EXT. 7215.
- 88. DELIVER THREE HARD-COPY SETS OF AS-BUILT RECORDS DRAWINGS THAT ARE SIGNED AND SEALED BY THE ENGINEER OF RECORD, AND ONE COMPACT DISC OF RECORD DRAWINGS IN ADOBE ACROBAT (.PDF) AND AUTOCAD (.DWG) FORMAT TO THE MANATEE COUNTY TRAFFIC ENGINEERING DIVISION (ATTN: MR. MUKUNDA GOPALAKRISHNA, P.E., PTOE) AT 2101 47TH TERRACE EAST BRADENTON, FL 34203. RECORD DRAWINGS MUST BE DELIVERED TO THE COUNTY AT LEAST TWO (2) BUSINESS DAYS PRIOR TO SCHEDULING THE FINAL INSPECTION.
- 89. UPON PASSING THE FINAL INSPECTION, THE CONTRACTOR SHALL SEND A WRITTEN REQUEST TO THE MANATEE COUNTY TRAFFIC OPERATIONS DIVISION, 2904 12TH STREET COURT EAST. BRADENTON. FLORIDA 34208 (ATTN: MR. AARON BURKETT) REQUESTING TO TRANSFER MAINTENANCE FROM THE CONTRACTOR TO MANATEE COUNTY. MANATEE COUNTY WILL RESPOND WITHIN 5 WORKING DAYS TO ESTABLISH A TIME TABLE FOR THE TRANSFER OF MAINTENANCE RESPONSIBILITY.

SEE LEGEND ON SHEET 16 "SURVEY CONTROL SHEET"

EMERGENCY CONTACTS

MANATEE COUNTY PUBLIC WORKS DEPT UTILITY ENGINEERING JIM RENNEBERG, P.E. 1022 26TH AVENUE FAST BRADENTON, FL. 34208 (941) 708-7450 EXT. 7220

TECO/PEOPLES GAS CO. ALEX McFARLANE 8261 VICO COURT SARASOTA, FL. 34240 (813) 275-3762 EMERGENCY: 1-877-832-6911

FRONTIFR JOHN PLOTT 1701 RINGLING BLVD. SARASOTA, FL. 34236 (941) 906-6707 JOHN.PLOTT@FTR.COM

FLORIDA POWER & LIGHT TODD BOLKEMA 1253 12TH AVENUE EAST PALMETTO, FL 34221 (941) 927-4262 EMERGENCY: 1-800-4-OUTAGE TODD.BOLKEMA@FPL.COM MANATEE COUNTY HEALTH DEPT.

HANS ROESE

BRADENTON, FL. 34208 (941) 748-0747 EXT. 1355 SOUTHWEST FLORIDA WATER MANAGEMENT DISTRICT SARASOTA SERVICE OFFICE STEVE LOPES, P.E. 6750 FRUITVILLE ROAD SARASOTA, FL. 34240

(941) 377-3722

410 6TH AVENUE EAST

FLORIDA GAS TRANSMISSION JOHN LUDLOW 7804 ANDERSON RD. TAMPA FL 33634 PHONE: (813) 466-3327 E-MAIL: CHAD.HARRELL@SUG.COM

FDEP, SOUTHWEST DISTRICT

ED WATSON 13051 N. TELECOM PKWY TEMPLE TERRACE, FL 33637 (813) 470-5875 CHARTER COMMUNICATIONS TOM WRIGHT

BRADENTON, FL. 34208-5535 (941) 748-3816 EXT. 21348 TOM.WRIGHT@CHARTER.COM SUNSHINE STATE ONE CALL OF

FLORIDA 1-(800) 432-4770

KENDELL COKER (863) 767-4660 KENDELL.COKER@PRECO.COOP MANATEE COUNTY PUBLIC WORKS DEPT./TRAFFIC ENGINEERING/ ATMS 2101 47TH TERRACE EAST BRADENTON, FL 34203

(941) 749-3500 EXT. 7812

PEACE RIVER ELECTRIC

WACHULA, FL 33873

VISHAL KAKKAD, P.E.

COOPERATIVE, INC.

P.O. BOX 1310

VISHAL.KAKKAD@MYMANATEE.ORG. 5413 E. STATE ROAD 64

CITY OF BRADENTON PUBLIC WORKS 1411 9TH ST. W. BRADENTON, FL 34205 JIM MCLELLAN JIM.MCLELLAN@CITYOFBRADENTON.COM

SUMMER PLACE CONDO WATER MAIN REPLACEMENT

FLORIDA PUBLIC WORKS DEPARTMENT ENGINEERING SERVICES

1022 26th Avenue East, Bradenton, FL 34208

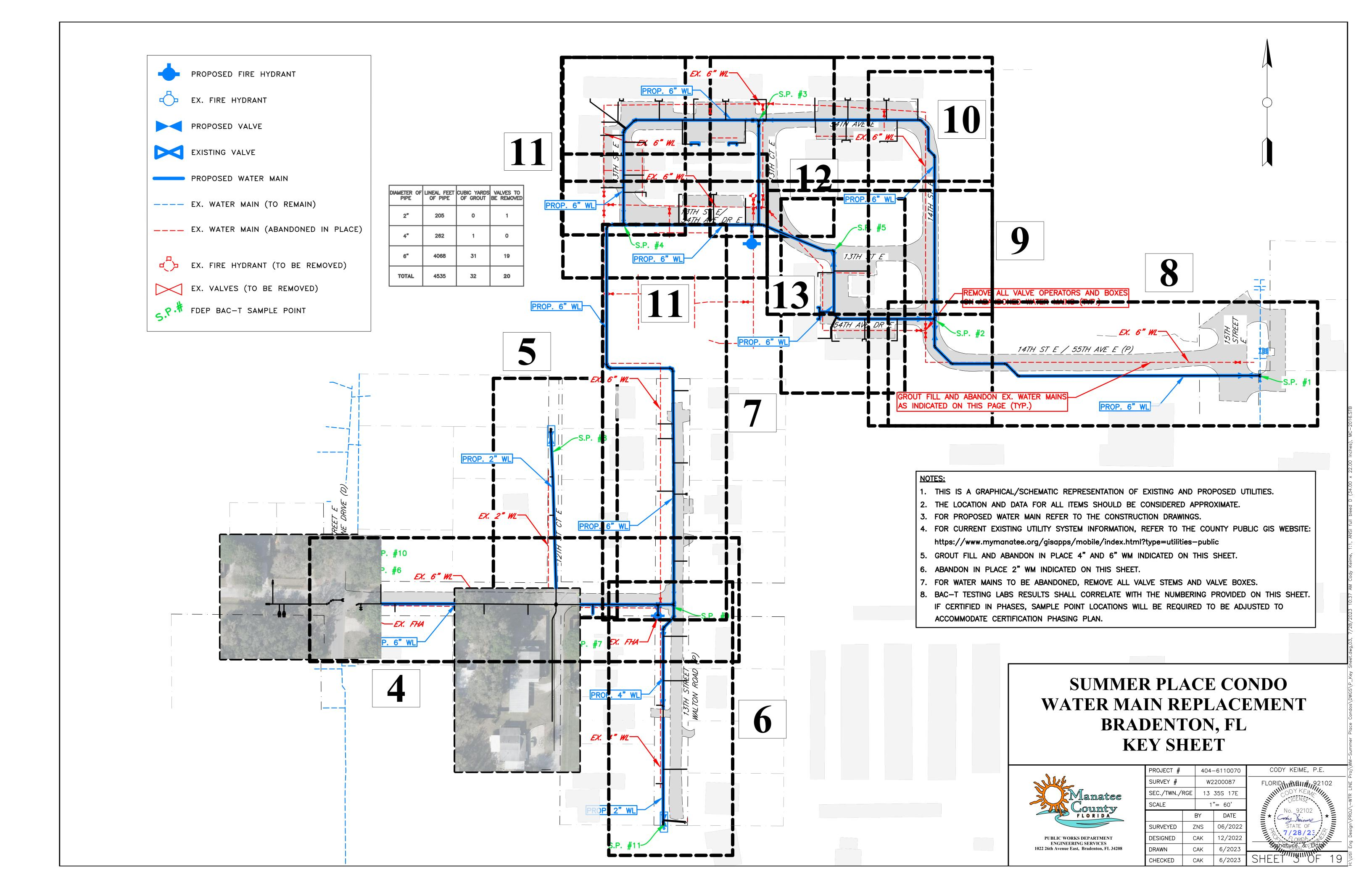
PROJECT # 404-6110070 SURVEY # W2200087 SEC./TWN./RGE 13 35S 17E SCALE N.T.S. SURVEYED 06/2022 ZNS DESIGNED CAK 12/2022 CAK 6/2023 DRAWN CHECKED 6/2023 CAK

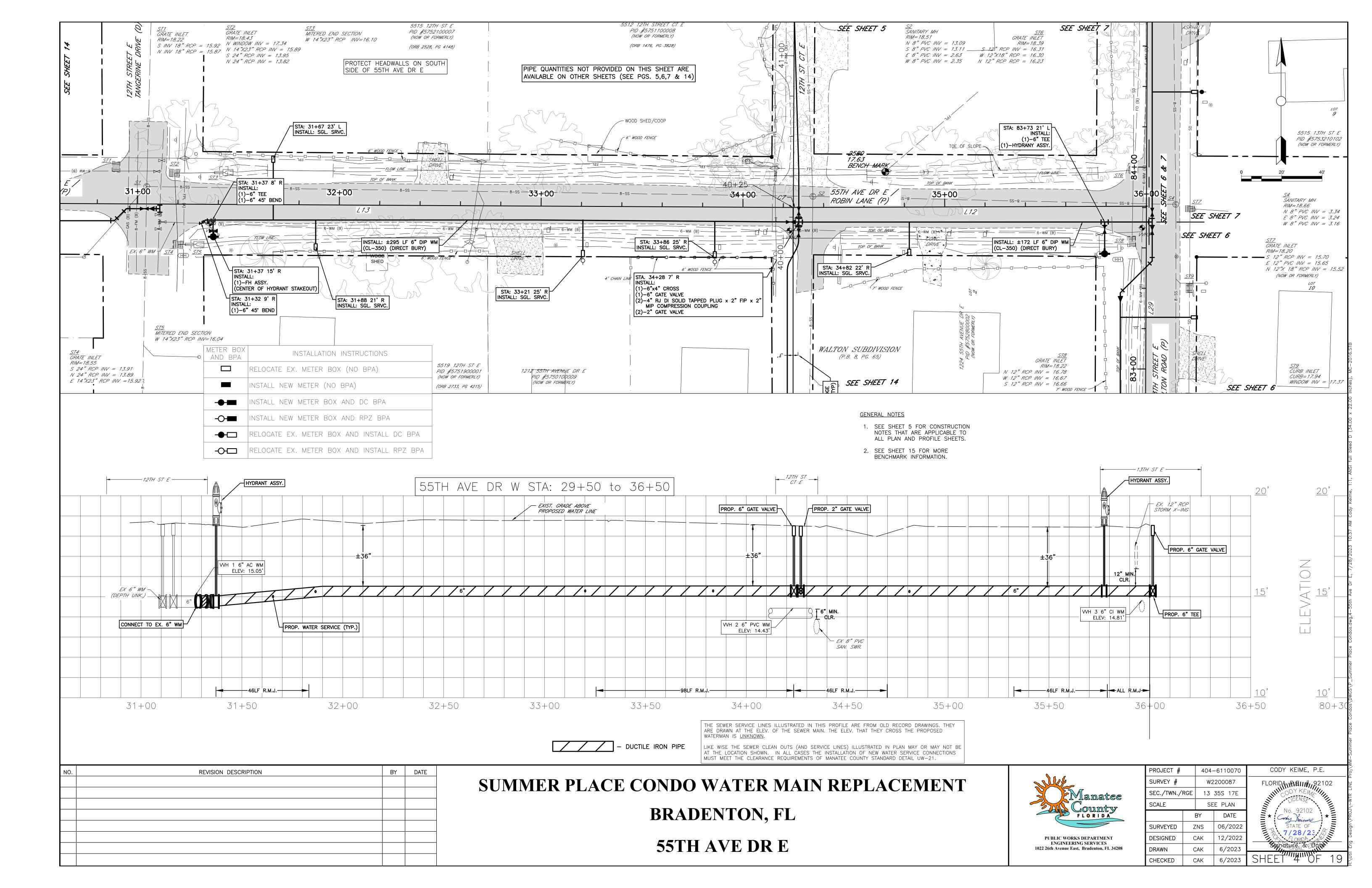
PHONE: (941) 708-6300 CODY KEIME, P.E. FLORIDA (P. III.) #1, 92102

REVISION DESCRIPTION

BRADENTON, FL

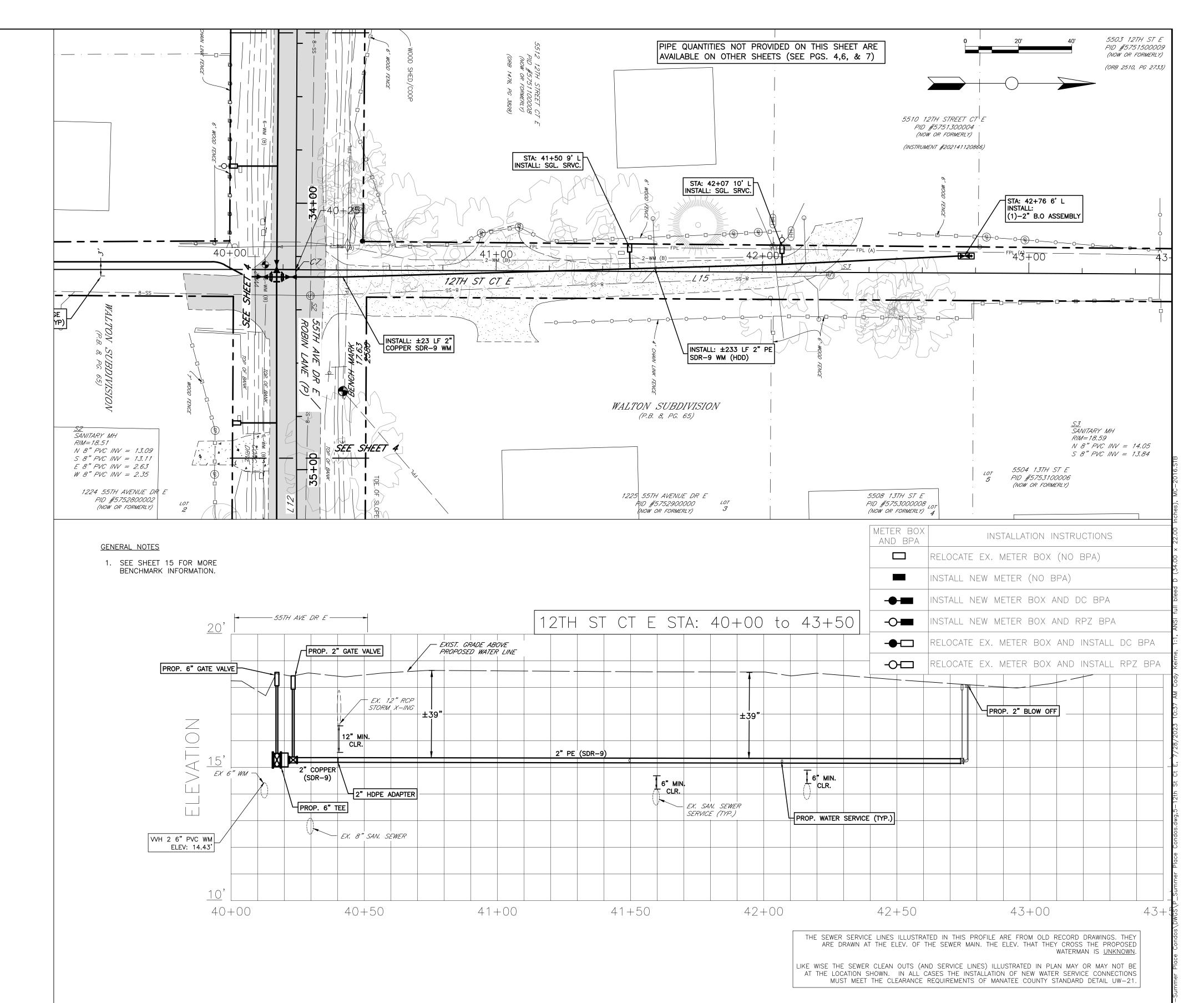
NOTES





CONSTRUCTION NOTES (APPLICABLE TO ALL PLAN AND PROFILE SHEETS):

- 1. WATER CONNECTIONS TO THE EXISTING RESIDENCES ARE UNKNOWN. THE CONTRACTOR/PLUMBER MAY SHIFT LOCATIONS OF THE PROPOSED WATER METER TO CREATE A MORE EFFICIENT ALIGNMENT TO THE EXISTING WATER SERVICE CONNECTION AT THE RESIDENCE. SHIFT MAY OCCUR AFTER NOTIFYING THE COUNTY PRIOR TO INSERTION. CUSTOMER USE OF PROPERTY MIGHT DICTATE SERVICE LOCATION.
- 2. ALL METER BOXES PROPOSED AND/OR RELOCATED SHALL BE INSTALLED PER UW-21, UNLESS OTHERWISE NOTED.
- 3. CONTRACTOR SHALL COORDINATE ALL WATER SERVICE LINE INSTALLATIONS WITH THE UTILITY DEPARTMENT (JAMES LEE @ 941-792-8811 x5055) PRIOR TO INSTALLATION. THE CONTRACTOR SHALL INSTALL 3/4-INCH REDUCE PRESSURE BACKFLOW PREVENTION ASSEMBLIES (BPA'S) (WILKINS 975XL2 OR APOLLO VALVE RPLF4A) WITH VACUUM BREAKERS ON ALL EXTERIOR HOSE BIBBS, UNLESS OTHERWISE NOTED.
- 4. WATER SERVICE TAPS SHALL NOT BE LOCATED UNDER DRIVEWAYS.
- 5. INSTALLATION OF THE PROPOSED PIPE SHALL BE AS SHOWN IN THE PLAN AND PROFILE VIEWS, UNLESS REVISIONS ARE APPROVED BY THE COUNTY. THE DEPTH OF BURY OR TOP OF PIPE ELEVATION ARE TO BE AS INDICATED BY THE ELEVATION GRID, UNLESS OTHERWISE STATED ON THE PLANS BY ELEVATION CALLOUTS OR SPOT GRADES. IT IS EXPECTED THE INSTALLATION OF THE PIPE OR APPURTENANCES SHALL MATCH THE ELEVATIONS SHOWN IN THE CONSTRUCTION PLANS.
- 6. ALL NECESSARY DEVIATIONS BEYOND THE ACCEPTED TOLERANCES WILL NOT BE ACCEPTED WITHOUT PRIOR WRITTEN AUTHORIZATION FROM THE COUNTY.
- 7. INSTALLATION VERTICAL AND HORIZONTAL TOLERANCES SHALL BE AS STATED IN THE SPECIFICATION DOCUMENT, SECTION 02617, 3.03.H. PIPE PLACED OUT OF TOLERANCE IS SUBJECT TO REMOVAL AND REPLACEMENT AT NO COST TO THE COUNTY.
- 8. CONTRACTOR SHALL SURVEY THE EXISTING TOP OF "PIPE" ELEVATION AT ALL PROPOSED UTILITY CROSSINGS WHEN EXPOSED. THIS INFORMATION SHALL BE PROVIDED ON THE RECORD DRAWINGS.
- 9. CONTRACTOR SHALL USE A TAPE MEASURE AND PROVIDE PHOTOGRAPHIC EVIDENCE THAT ALL MINIMUM REQUIRED HORIZONTAL OR VERTICAL DISTANCES HAVE BEEN PROVIDED. THESE PHOTOS SHALL BECOME PART OF THE PROJECT FILE. PHOTOS SHALL BE LABELED WITH THE BASELINE STATION NUMBERING AND UPLOADED TO eBUILDER WITHIN 1 TO 2 DAYS OF THE CROSSING INSTALLATIONS. THIS REQUIREMENTS SHALL APPLY TO ALL CROSSINGS. THESE PHOTOS SHALL BE USED TO SUPPORT THE AS-BUILT RECORD INFORMATION.
- 10. ALL EXISTING, UNDAMAGED, ROME 1910 CAST IRON METER BOXES MAY BE REUSED. REPLACE ALL OTHERS WITH CURRENT STANDARD
- 11. CONTRACTOR SHALL NOT USE LEVERAGE OR MECHANICAL MEANS TO ALIGN THE PIPE AND/OR FITTINGS FOR ATTACHMENT. THE PIPE SHALL NOT BE "SPRING-LOADED".
- 12. ALL DISTURBED EX. DRAINAGE DITCHES/SWALES SHALL BE RE-GRADED TO ORIGINAL CONDITION TO PROVIDE POSITIVE DRAINAGE.
- 13. ALL COST TO RESTORE PROPERTY IN THE ROW DURING PIPE INSTALLATION SHALL BE INCLUDED IN THE COST OF THE PIPE BID ITEM, IF NOT SPECIFICALLY ADDRESSED BY OTHER BID ITEMS.
- 14. THERE SHALL BE 3-FOOT MINIMUM HORIZONTAL SEPARATION BETWEEN THE PROPOSED WATER MAIN AND EXISTING/PROPOSED STRUCTURES.
- 15. ANY PROPOSED AIR RELEASE VALVES (ARV) SHALL BE INSTALLED AFTER THE FIRST DRAFT OF THE RECORD DRAWINGS ARE REVIEWED TO ENSURE THE ARVS ARE INSTALLED AT THE ACTUAL HIGH POINTS OF THE NEW INSTALLED MAINS. ANY HIGH POINTS CREATED BY UNAUTHORIZED DEVIATIONS SHALL REQUIRE AN ARV AT THE SOLE EXPENSE OF THE CONTRACTOR.
- 16. LOCATION OF <u>EXISTING UTILITIES</u> ARE APPROXIMATE. PRIOR TO CONSTRUCTION, CONTRACTOR SHALL VERIFY ALL EXISTING UTILITY LOCATIONS BOTH HORIZONTALLY AND VERTICALLY ALONG THE PROPOSED WATER MAIN ALIGNMENT AND MARK THEIR LOCATION (HORIZ. & VERT.) ON THE PLANS AND NOTIFY THE COUNTY OF ANY CONFLICTS WITH THE PLAN ELEVATIONS IMMEDIATELY. 6—INCH MIN. VERTICAL CLEARANCE IS REQUIRED FROM THE WATER MAIN. THE REDLINE DRAWINGS SHALL BE SUBMITTED TO THE COUNTY FOR RECORD. ALL EXISTING UTILITIES SHALL BE REFLECTED IN THE RECORD DRAWINGS OF THE PROJECT.
- 17. THE VERTICAL ALIGNMENT OF THE WATER MAIN MAY BE SLIGHTLY VARIED BY ALLOWABLE JOINT DEFLECTIONS BASED ON THE PIPE MANUFACTURER'S RECOMMENDATIONS PER UG-18. FITTINGS SHALL NOT BE USED TO DEFLECT AROUND THE EXISTING UTILITIES. IF A CONFLICT CANNOT BE AVOIDED BY UTILIZING PIPE JOINT DEFLECTIONS, THEN THE EXISTING UTILITIES SHALL BE RELOCATED TO ALLOW CLEARANCE FOR THE WATER MAIN TO PASS. CONTRACTOR SHALL BE RESPONSIBLE FOR COORDINATING WITH THE EXISTING UTILITY PRIOR TO RELOCATION.
- 18. ENSURE RESIDENT ACCESS MAINTAINED AT ALL TIMES. SINGLE LANE ALTERNATING TRAFFIC PERMITTED AS LONG AS FLAGGED OR AUTOMATED SIGNAL CONTROLLED. NO FULL CLOSURE WITHOUT AT LEAST TWO WEEK ADVANCED NOTICE WITH TIME TO REVIEW DETOUR PLAN.

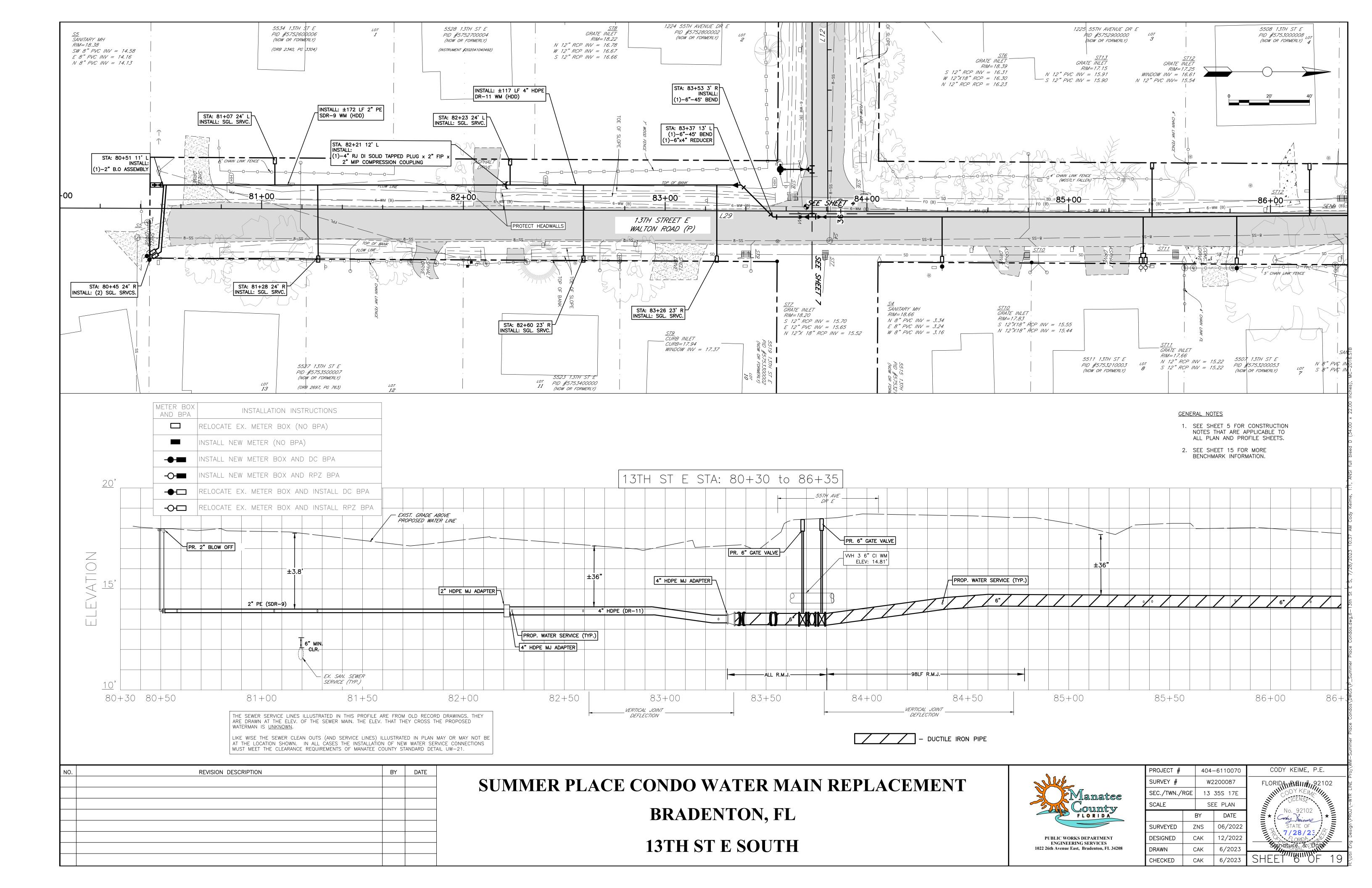


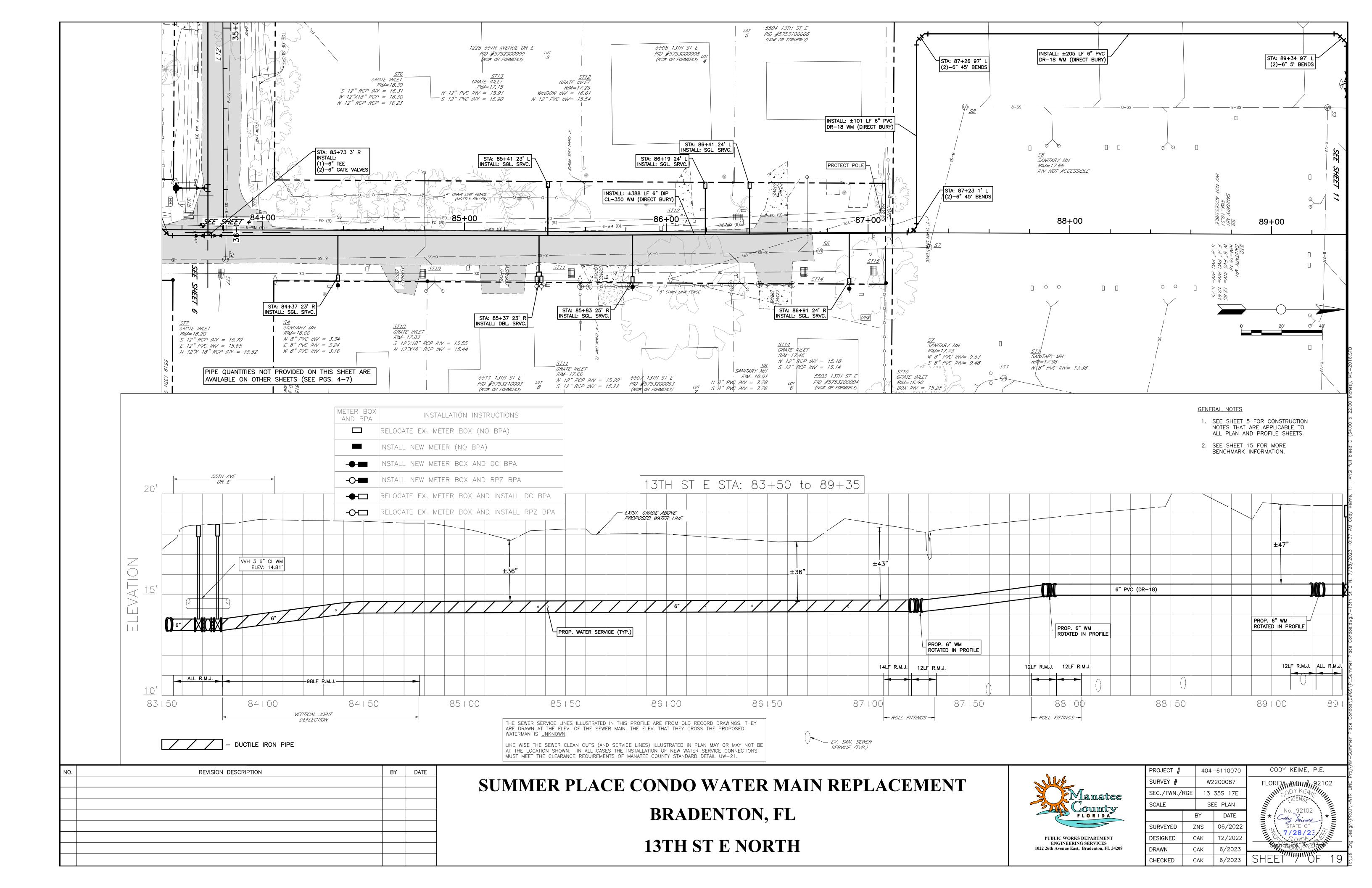
NO.	REVISION DESCRIPTION	BY	DATE

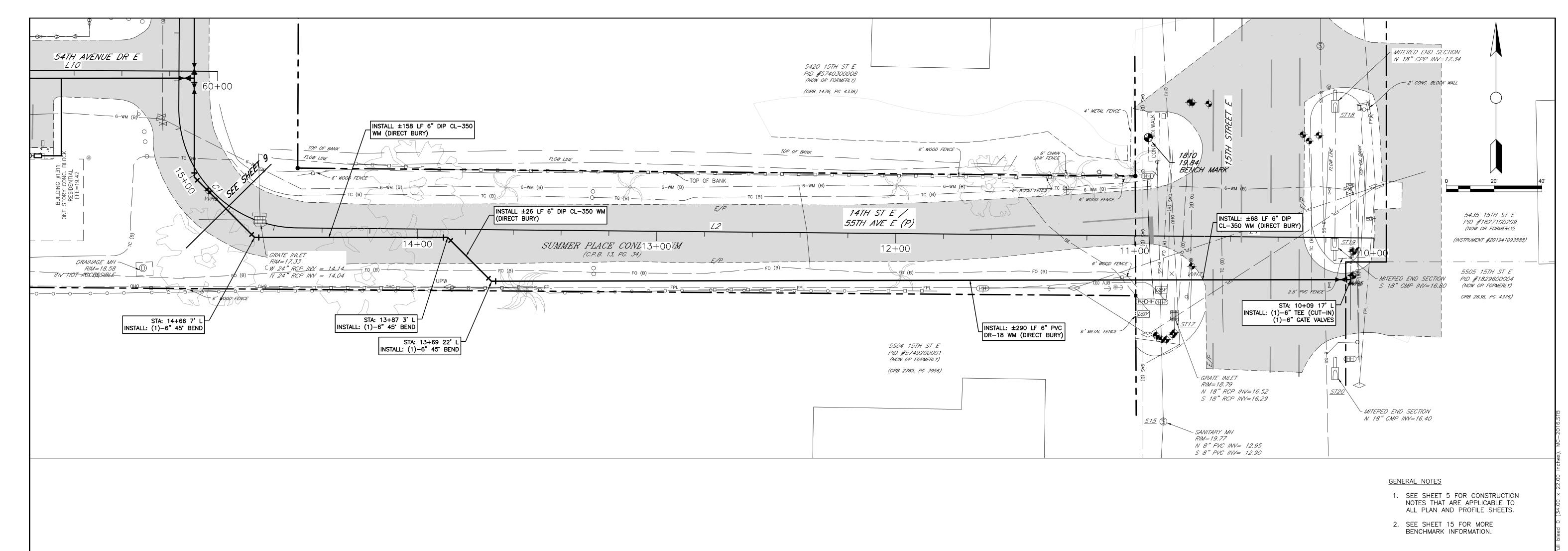
SUMMER PLACE CONDO WATER MAIN REPLACEMENT BRADENTON, FL 12TH ST CT E

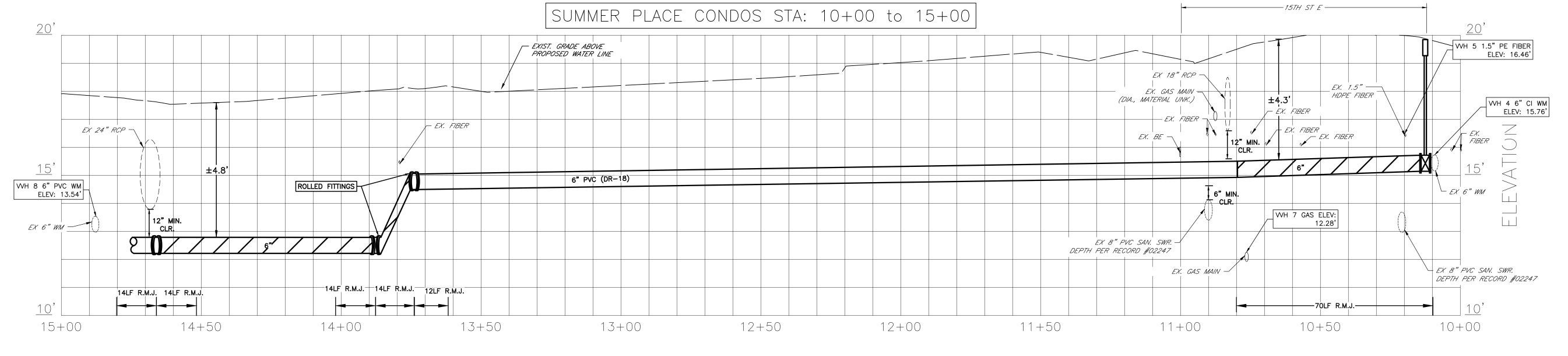


ROJECT #		404-	-6110070	CODY KEIME, P.E
JRVEY #		W2	200087	FLORIDANRIII#,,92
C./TWN./	RGE	13	35S 17E	IIIII CODY KEME
CALE		SE	E PLAN	FLORIDA MARINHI 92 FLORIDA MARINHI 92 No. 92102 * Cohy heinme STATE OF 7/28/23
		BY	DATE	* Cody Reinmo
JRVEYED	Z	'NS	06/2022	STATE OF
SIGNED		CAK	12/2022	1/20/23/ CORDA
RAWN		CAK	6/2023	Signature & Dat
HECKED		CAK	6/2023	SHEET''''5''''ÖF









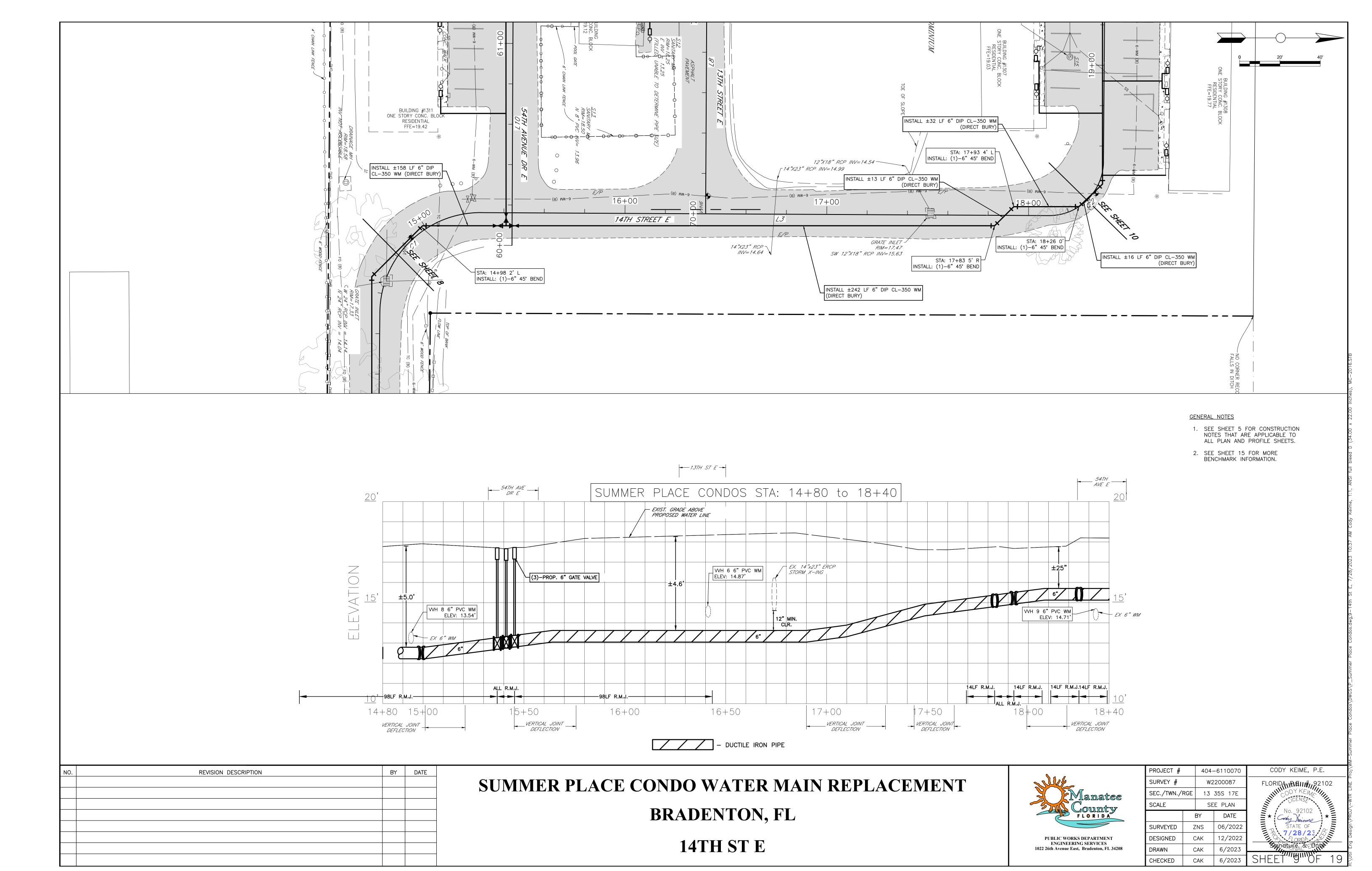
NO.REVISION DESCRIPTIONBYDATEImage: Control of the property of th

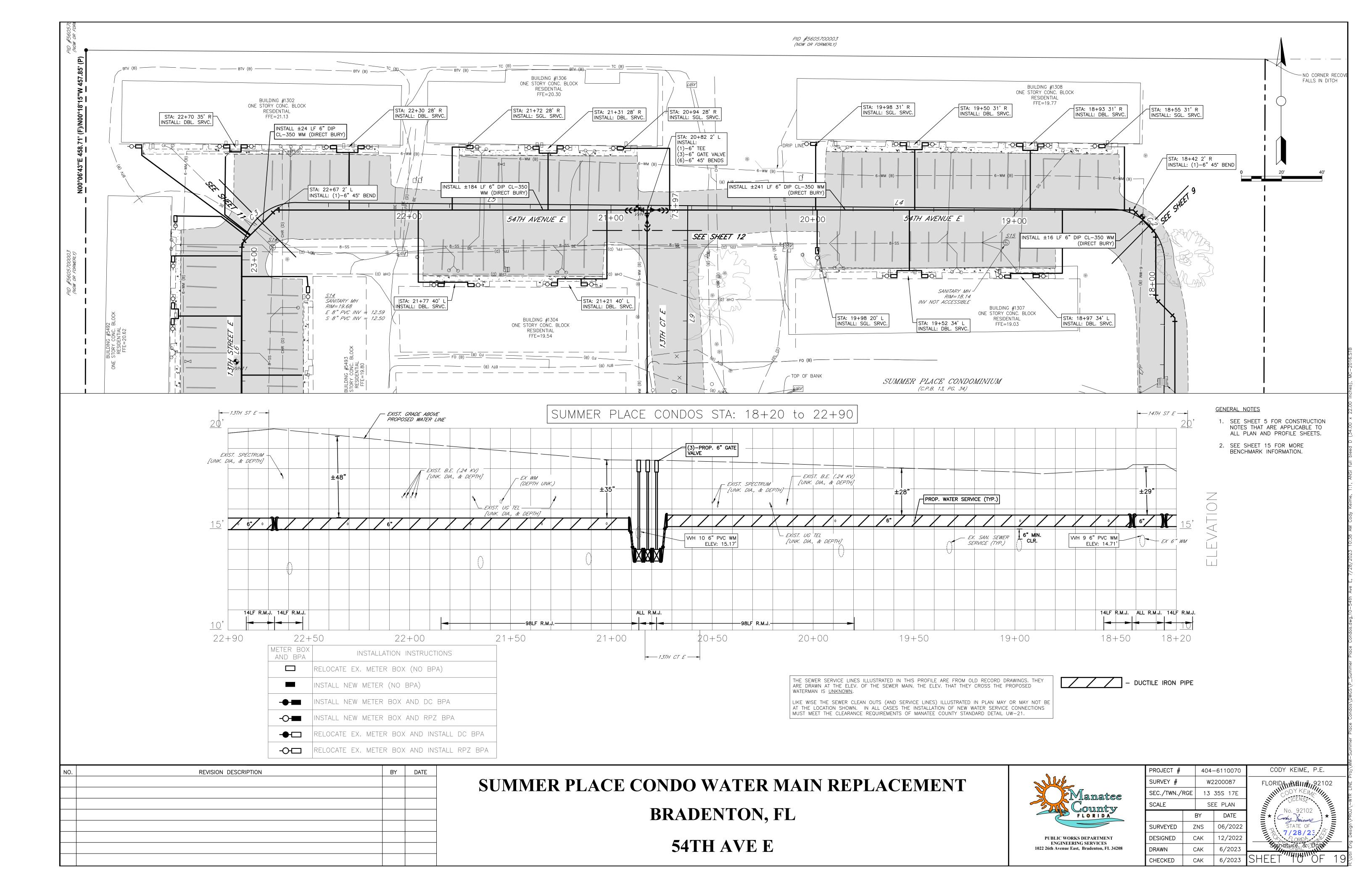
SUMMER PLACE CONDO WATER MAIN REPLACEMENT BRADENTON, FL 15TH ST E

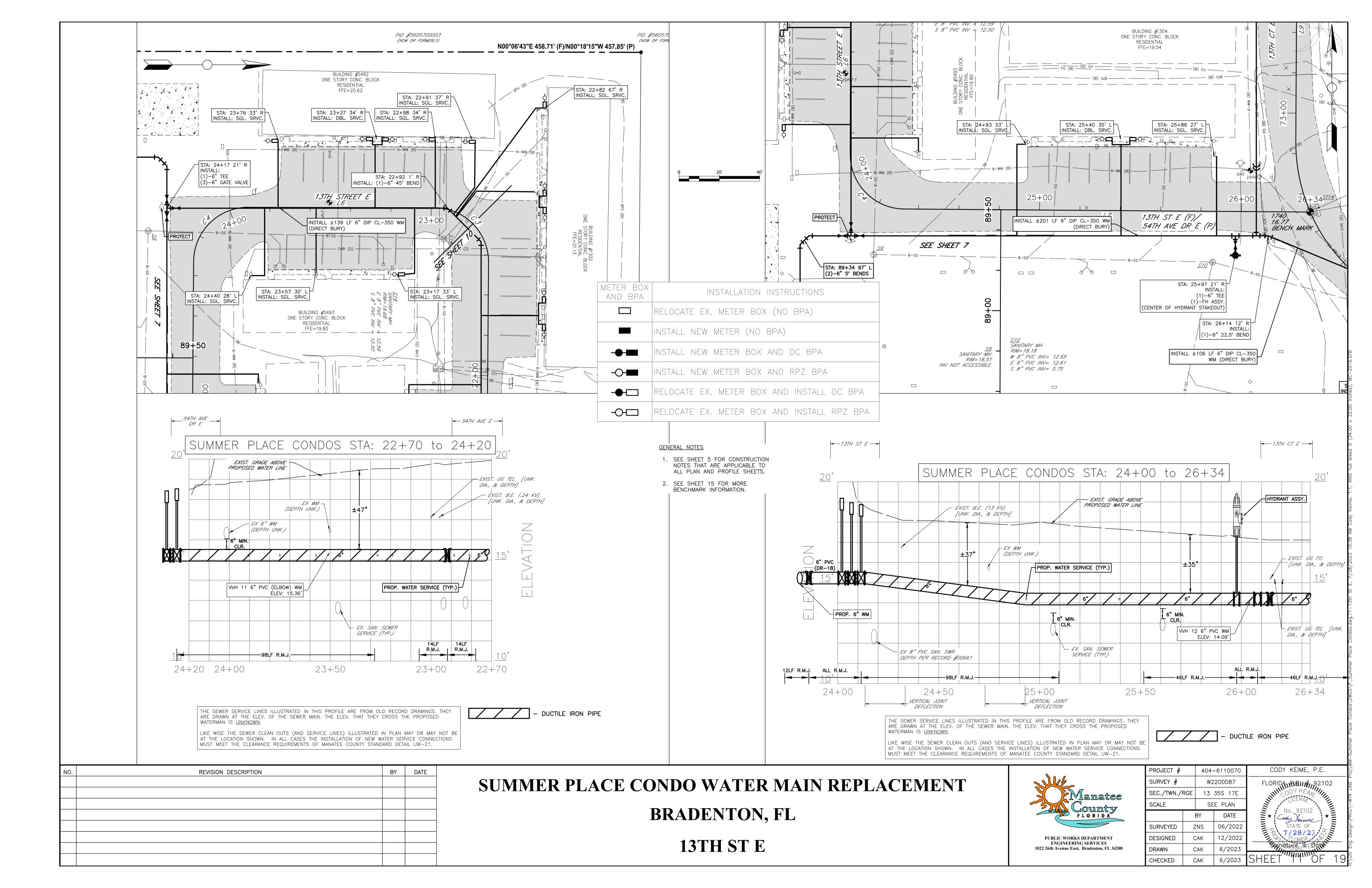
- DUCTILE IRON PIPE

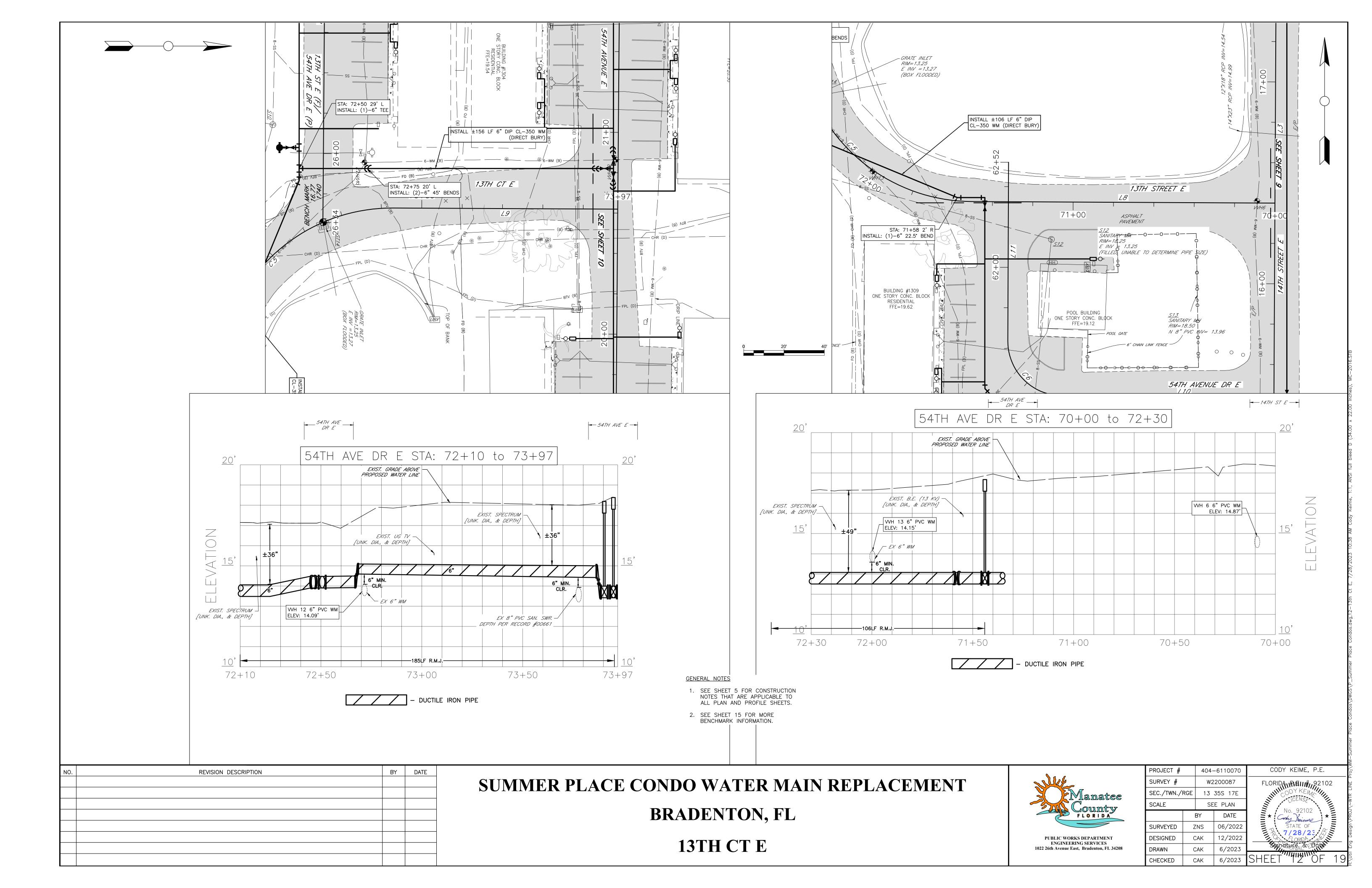


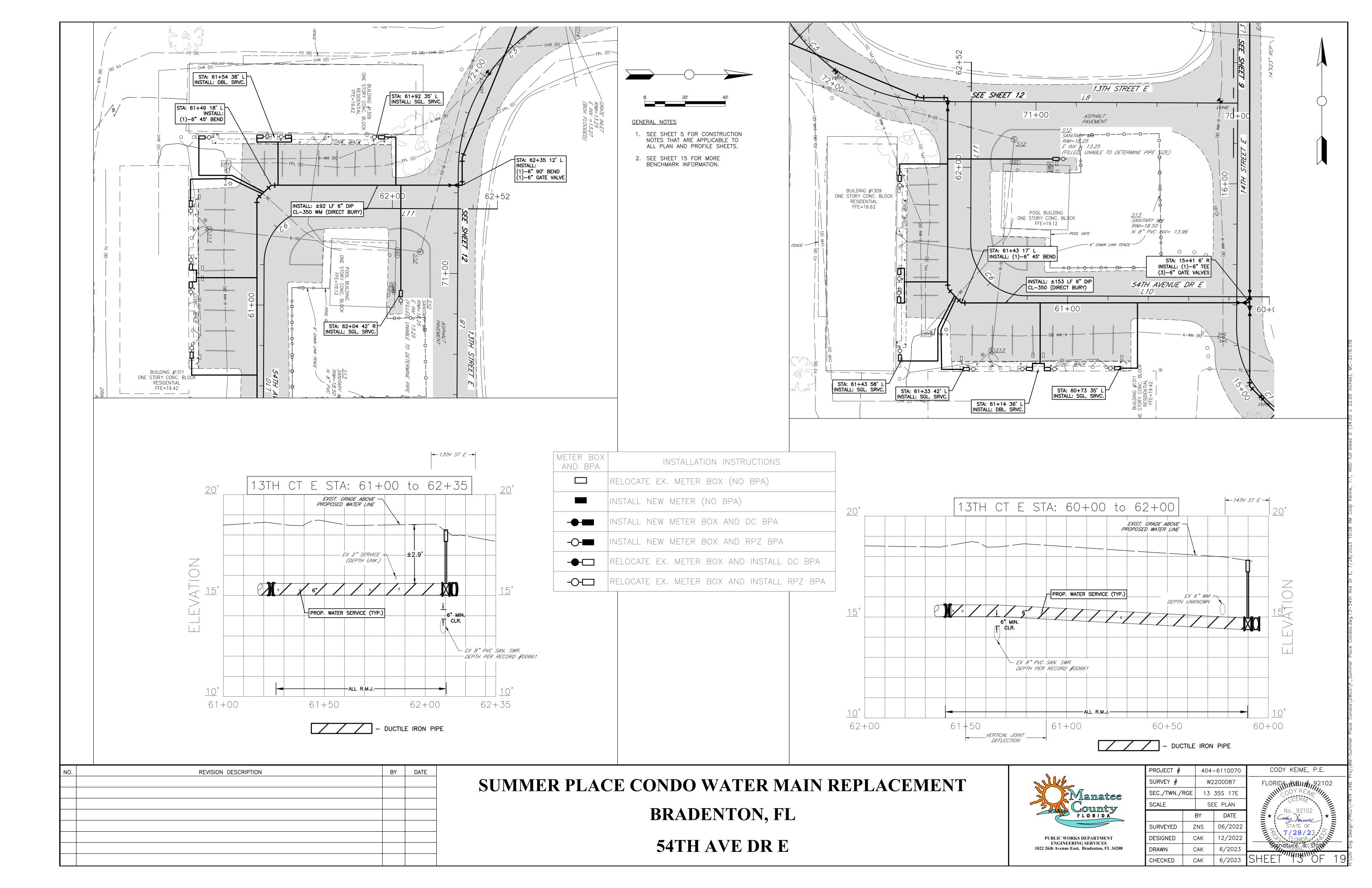
PROJECT #		404-	-6110070	CODY KEIME, P.E.
SURVEY # W2			200087	FLORIDANREII#,,92102
SEC./TWN./RGE		13	35S 17E	MINICODY KEME
SCALE		SE	E PLAN	FLORIDA IR FILIT 92102 No. 92102 * Cody Seine STATE OF 7/28/23
		BY DATE		* Cody Jeinno * =
SURVEYED	Z	ZNS	06/2022	STATE OF 7/28/23
DESIGNED		CAK 12/2022		
DRAWN	(CAK	6/2023	Signature & Date
CHECKED		CAK	6/2023	SHEET""8""OF 1
	•			

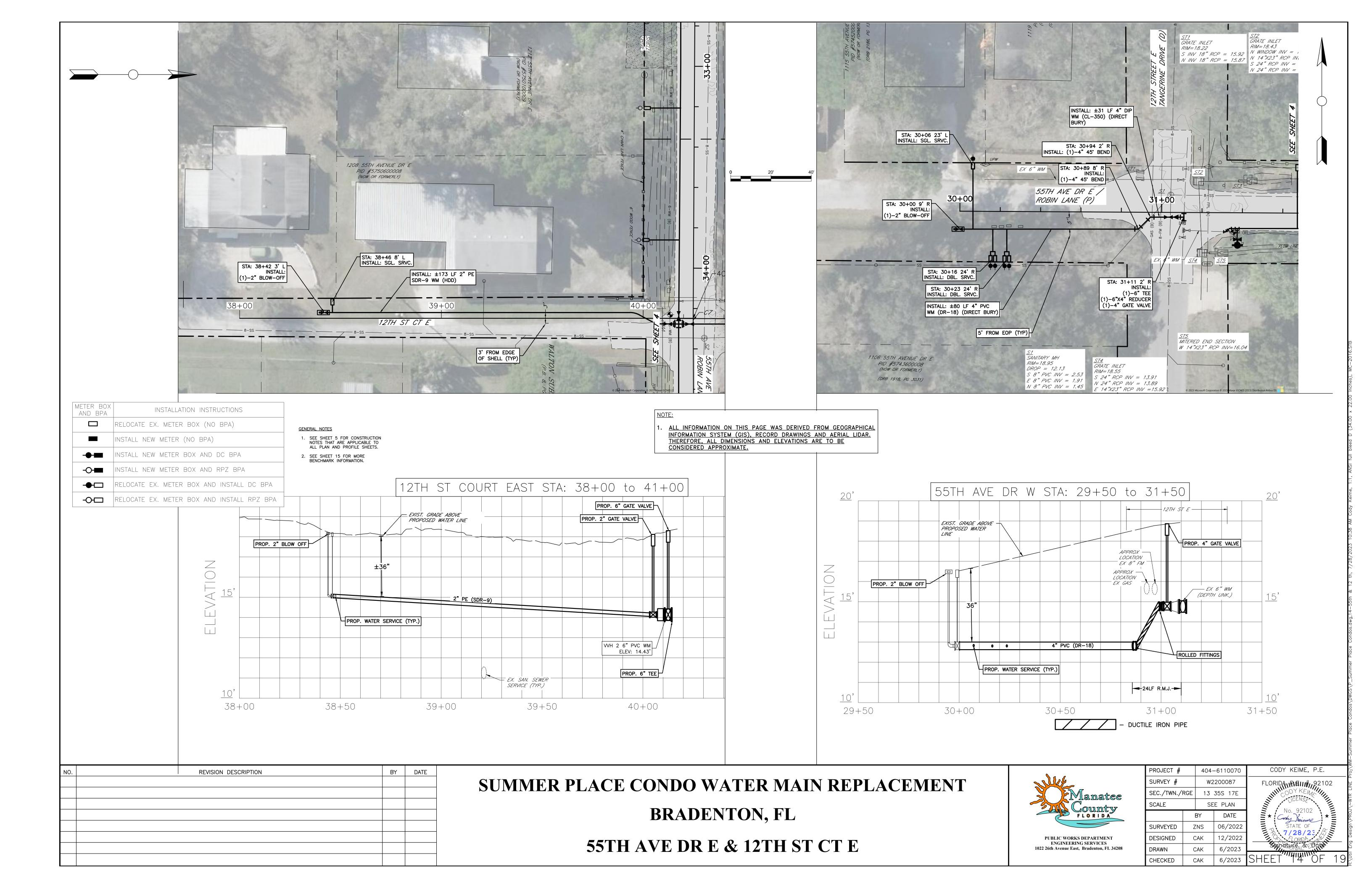


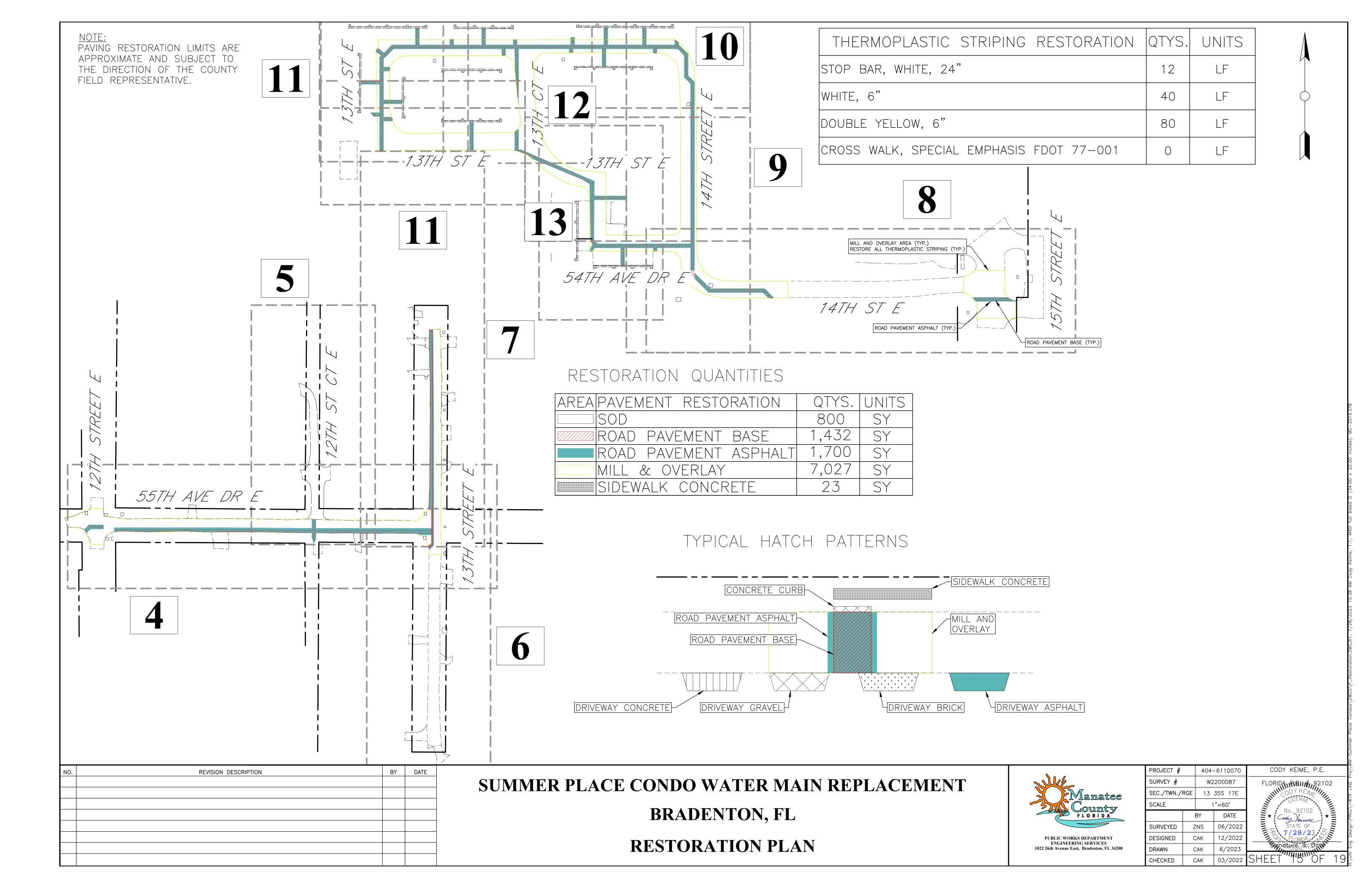












THE INFORMATION BELOW IS EXTRACTED FROM THE SURVEYORS REPORT FOR THE PURPOSE OF CONSTRUCTION. THE FULL SURVEYORS REPORT AND CAD DELIVERABLES ARE AVAILABLE UPON REQUEST, FROM THE MANATEE COUNTY, PUBLIC WORKS DEPARTMENT, UTILITY ENGINEERING DIVISION.

BASELINE HORIZONTAL CONTROL TABLE

Topographic Survey

In Section 13, Township 35 South, Range 17 East Manatee County, Florida

SURVEY CREATED BY: ZNS ENGINEERING LC

SURVEYOR NOTES:

- 1. BEARINGS AND COORDINATES SHOWN HEREON ARE BASED ON FLORIDA STATE PLANE COORDINATE SYSTEM, WEST ZONE, AS REFERENCED TO THE NORTH AMERICAN DATUM OF 1983 (2011), CONTROL FOR THIS SURVEY WAS ESTABLISHED USING REAL TIME KINEMATIC— GLOBAL POSITIONING SYSTEM (RTK GPS) OBSERVATIONS WITH CORRECTION SIGNALS PROVIDED BY FLORIDA DEPARTMENT OF TRANSPORTATION (FDOT) VIRTUAL REFERENCE STATIONS (VRS) NETWORK, WITH SUBSEQUENT CHECKS TO PUBLISHED HORIZONTAL CONTROL STATIONS UTILIZING THE SHARED SOLUTION RESULTS FOR NGS BENCHMARK BREVARD (PID#D05094) AND SWEET GUM (PID#DM6225). THE SOUTH BOUNDARY OF THE HEREON DESCRIBED PROPERTY BEARS N89°34'16"W.
- 2. UNLESS NOTED, LOCATIONS LIMITED TO OBSERVABLE, ABOVE GROUND IMPROVEMENTS. NO UNDERGROUND IMPROVEMENTS HAVE BEEN LOCATED EXCEPT THOSE SHOWN HEREON. SOME FEATURES MAY BE EXAGGERATED FOR CLARITY. DIMENSIONS SHOWN SUPERSEDE SCALED DIMENSIONS.
- 3. THIS SURVEY DOES NOT CERTIFY OR WARRANTY: TITLE, ZONING, EASEMENTS, OR FREEDOM FROM ENCUMBRANCES.
- 4. THIS SURVEY HAS BEEN PREPARED WITHOUT THE BENEFIT OF A CURRENT TITLE REPORT OR ABSTRACT AND THEREFORE DOES NOT NECESSARILY INDICATE ALL THE ENCUMBRANCES ON THE PROPERTY.
- 5. THIS SKETCH IS NOT VALID IF WITHOUT THE ORIGINAL SIGNATURE AND RAISED SEAL OF A LICENSED FLORIDA PROFESSIONAL SURVEYOR & MAPPER. AN ELECTRONIC COPY MUST HAVE A VERIFIED INDEPENDENT AUTHENTICATED SEAL AFFIXED.
- 6. ADDITIONS OR DELETIONS TO THIS SKETCH OF SURVEY BY OTHER THAN THE SIGNING PARTY IS PROHIBITED WITHOUT WRITTEN CONSENT OF THE SIGNING PARTY.
- 7. ALL MEASUREMENTS SHOWN HEREON ARE FIELD MEASURED UNLESS SPECIFICALLY ANNOTATED, NOTED OR OTHERWISE STATED ON THIS SKETCH OF SURVEY.
- 8. PARCEL INFORMATION SHOWN ON THIS SURVEY WAS TAKEN FROM THE MANATEE COUNTY PROPERTY APPRAISERS WEB SITE AND IS SUBJECT TO VERIFICATION.
- 9. THE INTENDED DISPLAY SCALE OF THIS 24"X36" PAPER SKETCH OF SURVEY IS 1"=20'. THE REDUCTION OF THIS SURVEY TO FIT A DIFFERENT SIZE MEDIA WILL RESULT IN A NON SCALEABLE DRAWING. AN ELECTRONIC DATA FILE OF THIS SURVEY IN MODEL SPACE IS TO BE AT A SCALE OF 1 UNIT TO 1 UNIT.
- 10. ELEVATIONS SHOWN ON HEREON ARE RELATIVE TO THE NORTH AMERICAN VERTICAL DATUM OF 1988 (NAVD88), AND ARE BASED ON NGS BENCH MARKS GIS 080 (PID-AG9185) WHICH HAS A PUBLISHED ELEVATION OF 5.49 FEET (NAVD88); AND BREVARD (PID-D05094), WHICH HAS A PUBLISHED ELEVATION OF 20.20 FEET (NAVD88).

BENCH MARK

11. PARCEL IDENTIFICATION NUMBERS (PID) SHOWN HEREON WERE OBTAINED FROM THE MANATEE COUNTY PROPERTY APPRAISER WEBSITE IN FEBRUARY 2022 AND ARE NOW OR FORMERLY.

DESIGNATION	NORTHING	EASTING	ELEVATION	DESCRIPTION
PT #2580	1130632.572	477897.181	17.63	BENCHMARK
PT #1810	1131007.281	478816.308	19.84'	BENCHMARK
PT #1740	1131183.810	478182.258	16.77	BENCHMARK

LEGEN EXISTING

М	=	CONCRETE MONUMENT		TREE
	0	IRON PIPE	\$35 2	OAK TREE
	•	IRON ROD	S.	PALM TREE
	Δ	HUB		PINE TREE
	©	NAIL & DISK	*	
×5.23		ELEVATION		
123		PARCEL ID NO.		
1234	\supset	PARCEL ID NO.	$\sim\sim$	EDGE OF VEGETATION
07 7)	LOT NO.		- CHAIN LINK FENCE
	\leftarrow	GUY WIRE		- WOOD FENCE
Ρ	ø	POWER POLE		- BARBED WIRE FENCE
	≎	LIGHT POLE	——— ғм ———	FORCE MAIN
	ď	MAIL BOX	PW	- POTABLE WATER
	þ	SIGN		RECLAIMED WATER
EF	9	REFLECTOR	ss	- SANITARY SEWER
	0	SPRINKLER	——s—	- STORM DRAIN

PP	φ	POWER POLE		BARBED WIRE FENCE
	≎	LIGHT POLE	FM	FORCE MAIN
	ď	MAIL BOX	PW	POTABLE WATER
	þ	SIGN		RECLAIMED WATER
REF	9	REFLECTOR	ss	SANITARY SEWER
	•	SPRINKLER	s	STORM DRAIN
	©	GAS MARKER	GAS	GAS LINE
	-0-	BACKFLOW PREVENTER	OCHR	OVERHEAD CHARTER
	Mo	BLOW OFF VALVE	CHR	UNDERGROUND CHARTER
FΗ	Φ.	FIRE HYDRANT	——— OE ———	OVERHEAD ELECTRIC
W∨	\bowtie	WATER VALVE	BE	UNDERGROUND ELECTRIC
ARV	lack	AIR RELEASE VALVE	—— OH FTR ——	OVERHEAD FRONTIER
WM		WATER METER	FTR	UNDERGROUND FRONTIER
	S	SANITARY SEWER MANHOLE	PCO	UNDERGROUND PRECO
	0	SANITARY SEWER CLEAN OUT	FPL	UNDERGROUND FPL
SB#1	◆	SOIL BORING LOCATION	—— он ——	OVERHEAD UTILITY
TEL (TED	TELEPHONE SERVICE BOX	++++++++++	RAIL ROAD TRACKS
UE	? }	UTILITY BOX		EDGE OF CONCRETE
Q.	€	UTILITY RISER		EDGE OF ROAD

ABBREVIATIONS

:/W	RIGHT OF WAY
ONC	CONCRETE
SPH	ASPHALT
RWY	DRIVEWAY
SWK	SIDEWALK
EP	EDGE OF PAVEMENT
OC	BACK OF CURB
✓	FLOW ARROW

13TH ST E PLAN										
SEGMENT	LINE/CHORD BEARING	LINE LENGTH	CHORD LENGTH	ARC LENGTH	RADIUS	START TANGENT	START STATION	END STATION	START NORTHING EASTING	END NORTHING EASTING
L29	N00°14'24.02"E	950.00'					80+00.00	89+50.00	1,130,234.8834 478,025.0206	1,131,184.8760 478,029.0000

12TH ST CT E										
SEGMENT	LINE/CHORD BEARING	LINE LENGTH	CHORD LENGTH	ARC LENGTH	RADIUS	START TANGENT	START STATION	END STATION	START NORTHING EASTING	END NORTHING EASTING
L15	N00°17'06.86"E	353.80'					40+00.00	43+53.80	1,130,590.1075 477,851.4720	

											L15	N00°17'06.86"E	353.80'				40+00	0.00 43+53	3.80 1,130,5	590.1075 1,130, 851.4720 477,	853.2333
13TH CT E														SUMMER	PLACE CONDOS		· · · · · · · · · · · · · · · · · · ·	1			
SEGMENT	LINE/CHORD BEARING	LINE LENGTH	CHORD LENGTH	ARC LENGTH	RADIUS	START TANGENT	START STATION	END STATION	START NORTHING EASTING	END NORTHING EASTING	SEGMENT	LINE/CHORD BEARING	LINE LENGTH	CHORD LENGTH	ARC LENGTH	RADIUS	START TANGENT	START STATION	END STATION	START NORTHING EASTING	END NORTHING EASTING
L17	N89°44'18.36"W	121.13'					60+00.00	61+21.13	1,131,035.0360 478,426.9247	1,131,035.5890 478,305.7924	L1	N89°27'32.78"W	100.00					10+00.00	11+00.00	1,130,965.3040 478,910.6530	1,130,966.24 478,810.66
L10	N89°44'18.36"W	121.13'					60+00.00	61+21.13	1,131,035.0360 478,426.9247	1,131,035.5890 478,305.7924	L2	N89°27'32.93"W	350.44'					11+00.00	14+50.44	1,130,966.2480 478,810.6600	1,130,969.55 478,460.23
L16	N89°44'18.36"W	121.13'					60+00.00	61+21.13	1,131,035.0360 478,426.9247	1,131,035.5890 478,305.7924	L24	N89°27'32.93"W	350.44					11+00.00	14+50.44	1,130,966.2480 478,810.6600	1,130,969.55 478,460.23
C14	N44°41'53.98"W		38.18'	42.41'	27.00	N89°41'53.64"W	61+21.13	61+63.54	1,131,035.5890 478,305.7924	1,131,035.5890 478,305.7924	L23	N89°27'32.93"W	350.44					11+00.00	14+50.44	1,130,966.2480 478,810.6600	1,130,969.5 478,460.2
C6	N44°41'53.98"W		38.18'	42.41'	27.00	N89°41'53.64"W	61+21.13	61+63.54	1,131,035.5890 478,305.7924	1,131,035.5890 478,305.7924	C1	N44°34'43.70"W		70.56'	78.33'	50.00'	N89°27'32.93"W	14+50.44	15+28.77	1,130,969.5560 478,460.2353	1,130,969.5 478,460.2
L18	N00°14'05.95"E	88.51'					61+63.54	62+52.05	1,131,062.7307 478,278.9350	1,131,151.2381 478,279.2980	C9	N44°34'43.70"W		70.56'	78.33'	50.00'	N89°27'32.93"W	14+50.44	15+28.77	1,130,969.5560 478,460.2353	1,130,969.55 478,460.23
L11	N00°14'05.95"E	88.51'					61+63.54	62+52.05	1,131,062.7307 478,278.9350	1,131,151.2381 478,279.2980	L22	N00°18'05.53"E	281.22'					15+28.77	18+09.99	1,131,019.8169 478,410.7080	1,131,301.03 478,412.18
					54TF	AVE DR E			CTADT	- FND	L28	N00°18'05.53"E	281.22					15+28.77	18+09.99	1,131,019.8169 478,410.7080	1,131,301.0 478,412.1
SEGMENT	LINE/CHORD BEARING	LINE LENGTH	CHORD LENGTH	ARC LENGTH	RADIUS	START TANGENT	START STATION	END STATION	START NORTHING EASTING	END NORTHING EASTING	L3	N00°18'05.53"E	281.22					15+28.77	18+09.99	1,131,019.8169 478,410.7080	1,131,301.0 478,412.1
L20	N89°41'53.67"W	150.26'					70+00.00	71+50.26	1,131,131.0000 478,411.2930	1,131,131.7913 478,261.0393	C2	N44°37'17.07"W		38.13'	42.34'	27.00'	N00°18'05.53"E	18+09.99	18+52.33	1,131,301.0318 478,412.1880	1,131,301.0 478,412.1
L21	N89°41'53.67"W	150.26					70+00.00	71+50.26	1,131,131.0000 478,411.2930	1,131,131.7913 478,261.0393	C10	N44°37'17.07"W		38.13'	42.34'	27.00'	N00°18'05.53"E	18+09.99	18+52.33	1,131,301.0318 478,412.1880	1,131,301.0 478,412.1
L8	N89°41'53.67"W	150.26					70+00.00	71+50.26	1,131,131.0000 478,411.2930	1,131,131.7913 478,261.0393	L4	N89°32'39.68"W	209.62'					18+52.33	20+61.95	1,131,328.1730 478,385.4031	1,131,329.8 478,175.7
C13	N44°41'53.74"W		122.04'	135.55'	86.29	N89°41'53.67"W	71+50.26	72+85.80	1,131,131.7913 478,261.0393	1,131,131.7913 478,261.0393	L26	N89°32'39.68"W	209.62'					18+52.33	20+61.95	1,131,328.1730 478,385.4031	1,131,329.8 478,175.7
C5	N44°41'53.74"W		122.04'	135.55'	86.29	N89°41'53.67"W	71+50.26	72+85.80	1,131,131.7913 478,261.0393	1,131,131.7913 478,261.0393	L25	N89°32'38.58"W	194.02'					20+61.95	22+55.97	1,131,329.8400 478,175.7890	1,131,331.3 477,981.7
L19	N00°18'06.19"E	111.30'					72+85.80	73+97.11	478,175.2029		L5	N89°32'38.58"W	194.02'					20+61.95	22+55.97	1,131,329.8400 478,175.7890	1,131,331.3 477,981.7
L9	N00°18'06.19"E	111.30'					72+85.80	73+97.11	1,131,218.5367 478,175.2029	1,131,329.8400 478,175.7890	C11	S45°17'02.15"W		38.30'	42.57'	27.00'	N89°32'38.58"W	22+55.97	22+98.55	1,131,331.3840 477,981.7708	1,131,331.3 477,981.7
					55T⊦	AVE DR W			OT A D.T.	END.	С3	S45°17'02.15"W		38.30'	42.57	27.00'	N89°32'38.58"W	22+55.97	22+98.55	1,131,331.3840 477,981.7708	1,131,331.3 477,981.7
SEGMENT	LINE/CHORD BEARING	LINE LENGTH	CHORD LENGTH	ARC LENGTH	RADIUS	START TANGENT	START STATION	END STATION	START NORTHING EASTING	END NORTHING EASTING	L6	S00°06'42.89"W	92.15					22+98.55	23+90.70	1,131,304.4376 477,954.5560	1,131,212.2 477,954.3
L13	S89°41'10.20"E	423.94					30+00.00	34+23.94	1,130,617.2240 477,426.6400	1,130,614.9019 477,850.5720	L27	S00°06'42.89"W	92.15'					22+98.55	23+90.70	1,131,304.4376 477,954.5560	1,131,212.2 477,954.3
C7	S89°56'38.42"E		1.80'	1.80'	200.00	S89°41'10.20"E	34+23.94	34+25.74	1,130,614.9019 477,850.5720	1,130,614.9019 477,850.5720	C4	S44°43'46.47"E		38.08'	42.26'	27.00'	S00°06'42.89"W	23+90.70	24+32.96	1,131,212.2852 477,954.3760	1,131,212.2 477,954.3
L12	N89°47'53.37"E	174.24					34+25.74	35+99.98	1,130,614.9002 477,852.3720	1,130,615.5140 478,026.6150	C12	S44°43'46.47"E		38.08'	42.26'	27.00'	S00°06'42.89"W	23+90.70	24+32.96	1,131,212.2852 477,954.3760	1,131,212.2 477,954.3
										-	L7	S89°34'15.83"E	201.17					24+32.96	26+34.13	1,131,185.2340 477,981.1730	1,131,183.7 478,182.3

NO.	REVISION DESCRIPTION	BY	DATE	
				1

SUMMER PLACE CONDO WATER MAIN REPLACEMENT
BRADENTON, FL
SURVEY CONTROL



PROJECT #		404-	-6110070	CODY KEIME, P.E
SURVEY #		W2	2200087	FLORIDANRIII#,,92
SEC./TWN./	RGE	13	35S 17E	IIIII CODY KEINE
SCALE			N.T.S	FLORIDAN FILIT 192 FLORIDAN FILIT 192 No. 92102 No. 92102 * Cody Veinne STATE OF 7/28/23
		BY	DATE	* Cody Jaims
SURVEYED	Z	'NS	06/2022	STATE OF
DESIGNED		CAK	12/2022	7/28/23/ LORIDA
DRAWN		CAK	6/2023	Signature & Da
CHECKED	(CAK	6/2023	 SHEET <i>``'1</i> '6'```OI

